SITE PLAN REVIEW AGENDA

4/7/2021 - 9:00 A.M. Conference Room #4 315 E. Acequia Avenue

ITEM NO: 1

SITE PLAN NO: SPR21017 PROJECT TITLE: Iron Ridge

DESCRIPTION: To Develop a 238 lot Residential Subdivision (R-1-20/R-1-5)

APPLICANT: Ernie Escobedo

OWNER: TULARE COUNTY PROPERTIES INC

ROAD 88 LLC

APN: 081030036

081030046

LOCATION: 945 N SHIRK ST

ITEM NO: 2 Resubmit

SITE PLAN NO: SPR21030 PROJECT TITLE: FASTRIP

DESCRIPTION: Construction of a 4,940 SF FASTRIP Convenience Store and 12,365 SF Fuel Canopy with 24 Fueling

Positions. The Existing Toy's R US Building and Parking to the South will Remain. (C-MU)

APPLICANT: Andy Erb

OWNER: TRU 2005 RE I LLC

APN: 122320078

LOCATION: 2800 S MOONEY BLVD

ITEM NO: 3

SITE PLAN NO: SPR21051

PROJECT TITLE: Monarch Home Services

DESCRIPTION: New Office (I)
APPLICANT: Mark DeVries

OWNER: OLDFIELD CORWYN D & LOIS L

APN: 073220012

LOCATION: NW Coner of N. Patriot & Legacy

ITEM NO: 4

SITE PLAN NO: SPR21052

PROJECT TITLE: TRD-3 Brackenwood, LLC

DESCRIPTION: Brackenwood II aka The Grove - TSM Review for Mixed Use Multi-Family Residential Development

(R-M-2)

APPLICANT: John C Roberts

OWNER: CONGLETON GEORGE & PATRICIA(TRS)

APN: 126120065

126120066

LOCATION:

ITEM NO: 5

SITE PLAN NO: SPR21053

PROJECT TITLE: Taquria Hermanos Barrera

DESCRIPTION: Outside Taco Cart/Food Cart (C-MU)

APPLICANT: Vensi A Barrera Ventura

OWNER: DHALIWAL BALWANT SINGH & BALJINDER F

SITE PLAN REVIEW AGENDA

4/7/2021 - 9:00 A.M. Conference Room #4 315 E. Acequia Avenue

APN: 090132023

LOCATION: 1500 W HOUSTON AVE

ITEM NO: 6

SITE PLAN NO: SPR21054 PROJECT TITLE: Da City

DESCRIPTION: Event Renal, Yoga Classes/Fitness Classes, Small Gathering (Baby Showers, Office Luncheons (C-S)

APPLICANT: Kristen Jones

OWNER: LOVENBURG CHARLES A & KAY L (TRS)

APN: 097075006

LOCATION: 717 S BRIDGE ST

ITEM NO: 7

SITE PLAN NO: SPR21055

PROJECT TITLE: Sequoia Surgery Center

DESCRIPTION: Replace Existing Mobile Office with Newer Model - Go from 12 x 44 to a 12 x 60 (Long Term Use).

(O-PA

APPLICANT:

OWNER: CYPRESS COMPANY LLC

APN: 087290028

LOCATION: 842 S AKERS ST

ITEM NO: 8

SITE PLAN NO: SPR21056

PROJECT TITLE: Proposed Commercial Building

DESCRIPTION: New Commercial Building on a Vacant Lot, New Grading & Drainage, New Utilities, and New Landscape

and Irrigation. (C-S)

APPLICANT: Asael J. Balbuena

OWNER: ALCAUTER SALGADO RENE ROBERTO

APN: 097085006

LOCATION: 821 S BRIDGE ST

ITEM NO: 9

SITE PLAN NO: SPR21057 PROJECT TITLE: SVBP II

DESCRIPTION: Proposed New Parcel for Financing of New Building Construction (I)

APPLICANT: Shawn Day

OWNER: CALIFORNIA OPPORTUNITY FUND I

APN: 077200011

LOCATION: 7427 W SUNNYVIEW AVE

ITEM NO: 10

SITE PLAN NO: SPR21058

PROJECT TITLE: Multi-Family Project

DESCRIPTION: Five Plex Apartment Building (R-M-2)

APPLICANT: Jesus R. Gutierrez

OWNER: GRAJEDA MARY GLORIA (TR FAM TR)

SITE PLAN REVIEW AGENDA

4/7/2021 - 9:00 A.M. Conference Room #4 315 E. Acequia Avenue

APN: 101041015 LOCATION: 440 S VELIE ST

_			
ı	SITE PLAN MINIMUM REQUIREMENTS		
	Submit a digital copy of the site plan(s) and completed application on a flash drive or equivalent (PDF format pr	eferred, hard paper copies	
Į,	not accepted).		
SITE PLAN REQUIREMENTS	Digital copies must be clear, legible, and on a layout sized appropriately to convey all necessary project information	ation.	
읎	⇒ Site plan shall provide for and indicate all of the following:		
Z	- North arrow - Existing & proposed structures - Loading/unlo	ading areas	
2	- All existing & proposed site features - Adjacent street names - Accessible pa	ath of travel from right of way	
SE	- Site dimensions, including building - Refuse enclosures & containers - Accessible part - Existing and proposed fencing at site - Valley oak trees (show drip line) - Location and	ath of travel from ADA stall	
		width of drive approaches to site ps shall adhere to requirements	
		nicipal Code Section 16	
Г	Applicant Information (Final comments will be mailed to the name and address provided below)		
끭	Name: Ernie Escobedo &LINC. Signature of Owner or Authorized Agent*		
AT D	Address: 601 Pollasky Avenue, Suite 301	2/4/2021	
IGN	Ounce	Date	
ED S	City, State, Zip Clovis, CA 93612 Comies Phone: 559-449-2400	2/4/2021	
REQUIRED SIGNATURE	Email: Ernie.Escobedo@qkinc.com Authorized Agent*	Date	
RE			
	* If signed by an authorized agent , the "Agency Authorization" information below must be completed for this application to be	considered acceptable.	
	AGENCY AUTHORIZATION		
	OWNER:		
	I,		
	parcel number (APN):	Searing assessor s	
	081-030-046 (10 AC)		
	AGENT:		
5	I designate, to act as my duly authorized agent for all purpose an application for, and obtain a permit to, to act as my duly authorized agent for all purpose	es necessary to file	
ZATION FORM	relative to the property mentioned herein.		
TION	I declare under penalty of perjury the foregoing is true and correct.		
	1174		
AGENCY AUTHOR	Executed this		
CY AI	OWNER Signatures AGENT		
GEN	AGENT.		
1	le w mill		
	Signature of Owner Signature of Agent		
	13603 AV 352		
	Owner Mailing Address Agent Mailing Address		
	V13 a114, Ca. 7327		
	Owner Phone Number Agent Phone Number		
559 731 8200			
-	Page 2 of 2		

_			
	SITE PLAN MINIMUM REQUIREMENTS		
	Submit a digital copy of the site plan(s) and completed application on a flash drive or equivalent (PDF format preferred, hard paper copies		
NTS	not accepted).		
SITE PLAN REQUIREMENTS	Digital copies must be clear, legible, and on a layout sized appropriately to convey all necessary project information.		
EQU	⇒ Site plan shall provide for and indicate all of the following:		
N	- North arrow - Existing & proposed structures - Loading/unloading areas		
F	 All existing & proposed site features Adjacent street names Accessible path of travel from right of way Site dimensions, including building Refuse enclosures & containers Accessible path of travel from ADA stall 		
SITE	- Existing and proposed fencing at site - Valley oak trees (show drip line) - Location and width of drive approaches to site		
	- Public improvements (curbs, sidewalks, - Existing & proposed landscaping - Tentative maps shall adhere to requirements		
	utility poles, hydrants, street lights, etc.) - Parking stalls (include ADA) of Visalia Municipal Code Section 16		
	Applicant Information (Final comments will be mailed to the name and address provided below)		
JRE	Name: Ernie Escobedo Q F, INC. Signature of Owner or Authorized Agent*		
VATI	Address: 601 Pollasky Avenue, Suíte 301 2/4/2021		
SIGN	City, State, Zip Clovis, CA 93612 Owner Date		
RED	Phone: 559-449-2400 2/4/2021		
REQUIRED SIGNATURE	Email: Ernie.Escobedo@qkinc.com Authorized Agent* Date		
2	* If signed by an authorized agent , the "Agency Authorization" information below must be completed for this application to be considered acceptable.		
	If signed by an authorized agent, the Agency Authorization information below must be completed for this application to be considered acceptable.		
	AGENCY AUTHORIZATION		
	OWNER:		
	I, Steve Etchegaray declare as follows; I am the owner of certain real property bearing assessor's		
	parcel number (APN):		
	081-030-036 (40 Ac.)		
	AGENT:		
	I designate CF, INC to act as my duly authorized agent for all purposes necessary to file		
₹	an application for, and obtain a permit to develop a residential subdivision		
모	relative to the property mentioned herein.		
RIZATION FORM	I declare under penalty of perjury the foregoing is true and correct.		
AGENCY AUTHO	Executed this day of, 20		
¥.	OWNER Signatures AGENT		
I S	OWNER AGENT		
₹	1 2 1 7 1 1 1 1 1 1 1 1 1 1 1 1 1 1 1 1		
	Signature of Owner Signature of Agent		
l	DO Row 9/4		
	Owner Mailing Address Agent Mailing Address		
	Visalia, CA 93279		
	(661) 829-8851		
1	Owner Phone Number Agent Phone Number		
1			
L	Page 2 of 2		

CITY OF VISALIA SITE PLAN REVIEW APPLICATION

- Additional information and assistance in filling out this application can be found at the City of Visalia website (www.visalia.city) or by calling (559) 713-4440-



This application MUST be filled out in its entirety and submitted with an acceptable site plan (see site plan minimum requirements & submittal details on Page 2). Failure to provide all requested information may result in rejection of your application and exclusion from the Site Plan Review agenda.

- Site Plan Review meetings are held on Wednesdays at 9am at City Hall East - 315 E Acequia Ave - Applicant(s) or Representative(s) must be present -

- Application submittal deadline is 4pm on Thursdays to be scheduled for the next available meeting -		
Project/Business Name:	Date:	
Project Description:		
Site Plan Review Resubmittal: Yes No If Resubmittal, Previ	ous Site Plan Review Number:	
Property Owner:		
Applicant(s) Name:		
Project Address/Location:		
Assessor Parcel Number:		
Parcel Size (Acreage or Square Feet): Building	or Suite Square Footage:	
Are There Any Proposed Building Modifications: Yes No	THIS AREA FOR CITY STAFF USE ONLY	
Estimated Cost of Modifications to Building:	Date Received:04/01/2021	
Describe All Proposed Building Modifications:	SPR Agenda: 04/07/2021 Item No R-1-20/R-1-5	
	Zone: SPR No. 21-017	
	Historic District: Yes No	
	Flood Zone: X AE X/AE	
A SEPARATE, DETAILED OPERATIONAL STATEMENT IS HIGHI	LY RECOMMENDED FOR ALL SUBMITTALS	
Existing/Prior Building Use:		
Proposed Building Use:		
Proposed Hours of Operation:		
Days of Week In Operation (Circle): Su M T W Th F Sa		
Number of Employees Per Day: Existing	Proposed	
Number of Customers Per Day (Estimated): Existing	Proposed	
Predicted Peak Operating Hour:		
Describe Any Truck Delivery Schedule & Operations:		
Please Identify Any Unique or Specific Traffic Patterns That Will Require Accommoda	ations For Operations, Customers, or Employees	
(Provide Separate Attachment if Necessary):		
Describe Any Special Events Planned for the Facility:		
Page 1 of 2 - Application continues of	on back of this page	

	SITE PLAN MINIMUM REQUIREMENTS			
	Submit a digital copy of the site plan(s) and completed application on a flash drive or equivalent (PDF format preferred, hard paper copies			
NTS	not accepted).			
SITE PLAN REQUIREMENTS	Digital copies must be clear, legible, and on a layout sized appropriately to convey all necessary project information.			
:QUI	⇒ Site plan shall provide for and indicate all of the following:			
Z Z	- North arrow - Existing & proposed structures - Loading/unloading areas			
٦LAI	- All existing & proposed site features - Adjacent street names - Accessible path of travel from right of way			
IEI	- Site dimensions, including building - Refuse enclosures & containers - Accessible path of travel from ADA stall			
S	- Existing and proposed fencing at site - Valley oak trees (show drip line) - Location and width of drive approaches to site			
	- Public improvements (curbs, sidewalks, - Existing & proposed landscaping - Tentative maps shall adhere to requirements			
	utility poles, hydrants, street lights, etc.) - Parking stalls (include ADA) of Visalia Municipal Code Section 16			
	Applicant Information (Final comments will be mailed to the name and address provided below)			
JRE	Name: Signature of Owner or Authorized Agent*			
IATL	Address:			
SIGN	Owner			
ED §				
REQUIRED SIGNATURE	Phone: Authorized Agent* Date			
REC	Email:			
	* If signed by an authorized agent, the "Agency Authorization" information below must be completed for this application to be considered acceptable.			
	AGENCY AUTHORIZATION			
	OWNER:			
	I,, declare as follows; I am the owner of certain real property bearing assessor's			
	parcel number (APN):			
	parcer number (AFN).			
	AGENT:			
	I designate			
Σ	I designate, to act as my duly authorized agent for all purposes necessary to file an application for, and obtain a permit to			
-ORI	relative to the property mentioned herein.			
NO				
AGENCY AUTHORIZATION FOR	I declare under penalty of perjury the foregoing is true and correct.			
ORIZ	Executed this day of, 20			
JTH				
Y Al	Signatures ACENIT			
ENC	OWNER Signatures AGENT			
AG				
	Signature of Owner Signature of Agent			
	Our and Mailing Address			
	Owner Mailing Address Agent Mailing Address			
	Owner Mailing Address Agent Mailing Address			
	Owner Mailing Address Agent Mailing Address Owner Phone Number Agent Phone Number			



March 23, 2021

Paul Bernal, City Planner City of Visalia Community Development Dept. / Planning Division 315 E. Acequia Avenue, Visalia, California 93291

Subject: Iron Ridge Residential Community Site Plan Review

Dear Mr. Bernal,

Project Background

We are submitting this conceptual lotting study for Site Plan Review primarily to explore the possibility of doing a Zone Change to eliminate the R-1-20 Zone, and develop the 10.31 acre site (APN: 081-030-46) adjacent to Shirk Road with forty-one (41) R-1-5 lots and the forty (40) acres (APN: 081-030-36) located west of this property and within the Tier One Urban Development Boundary with one hundred ninety-seven (197) R-1-5 lots. The northern half of the 10.3-acre property is zoned for R-1-20 and the southern half is zoned for R-1-5. The R-1-20 Zone was intended to be a buffer between residential development and the Light Industrial lots to the north. We are proposing to use the entry street to the proposed residential development along with a 51-foot wide linear park and landscape buffer (in a Landscaping and Lighting District) as the buffer, instead of R-1-20 lots. Our intent is to screen the light industrial uses with a masonry wall, trees, and landscaping. We've included detailed plan view sketches of the northern boundary and western boundary adjacent to Road 88 to show our intent.

Shirk Road is identified in the General Plan as a four-lane arterial roadway. The site is two-thirds of a mile to State Route 198 along Shirk Road. Road 88 is identified as a two lane collector. Right of way will need to be dedicated for both roadways. Access to the forty acres would be along the main east-west entry drive and Road 88 on the site's western boundary. We intend to include a stub street to our southern boundary in order to provide access to unsubdivided land to the south. APN: 081-030-36 also has R-1-20 zoning along its northern and western boundaries.

Exhibit A – Iron Ridge (small lot)

Exhibit A's design incorporates a complete development of the two parcels, including a linear park/buffer that runs the entire northern boundary line of the Project site. The total lot count is 238. The Project proposes to remove the Very Low Density Residential (and subsequent R-1-20 zone) and replace it with Low Density Residential (R-1-5 zone) in order to create a homogenous neighborhood. In the western portion of the site, Road 88, a ten-foot wide landscaped strip with masonry wall and required building setbacks will serve as the buffer

Letter to Paul Bernal Page 2 of 3

between residential development and any proposed industrial development west of Road 88.

The 3.82-acre linear park will include an approximately 2,400-foot trail with exercise stations spaced approximately 500-feet apart (six stations total). The linear park and adjacent light industrial properties will be separated by a 6-foot block wall as required by the City's Municipal Code. Small pocket parks, each with its own passive or active recreational character, will be located at three (3) locations along the linear park. One will include a tot playground, benches, and shade pavilion or gazebo. Another will provide picnicking opportunities with tables and trash containers, and a third will be the trail turnaround with an exercise station. The plan has been designed so that residents can easily access the park at the ends of seven north-south streets and along the 2,000 linear feet of local streets that parallel the park.

The closest possible distance from the nearest light industrial structure to a proposed residential dwelling in the Project site, will be approximately 151 feet.

Summary and Conclusion

The current zoning north of the subject property is Light Industrial land uses. Some of the current uses include a preschool facility, property management, and wholesale suppliers of doors, medical equipment, and hardware. While Very Low Density Residential land use designation is meant to serve as a buffer between these industrial uses and future Low Density Residential land use designations, there is limited buffer from the Light Industrial use for as many as thirty future R-1-20 residences and their accessory dwelling units.

As the distance from the source increases, sound pressure level decreases exponentially. In other words, increased distance from the source results in a lower decibel measurement. The decibel of sound is also reduced as the distance increases. A solid block wall can provide 50 dB of sound reduction. The preferred design with its setbacks, linear park, landscaping, distance provided by local roadways provides better protection than strictly following the existing General Plan land use designation map. Therefore, we believe that using physical distance to buffer from the industrial uses would provide better protection that using lower density zoning.

We look forward to discussing our proposal with you to help move this project forward.

Sincerely,

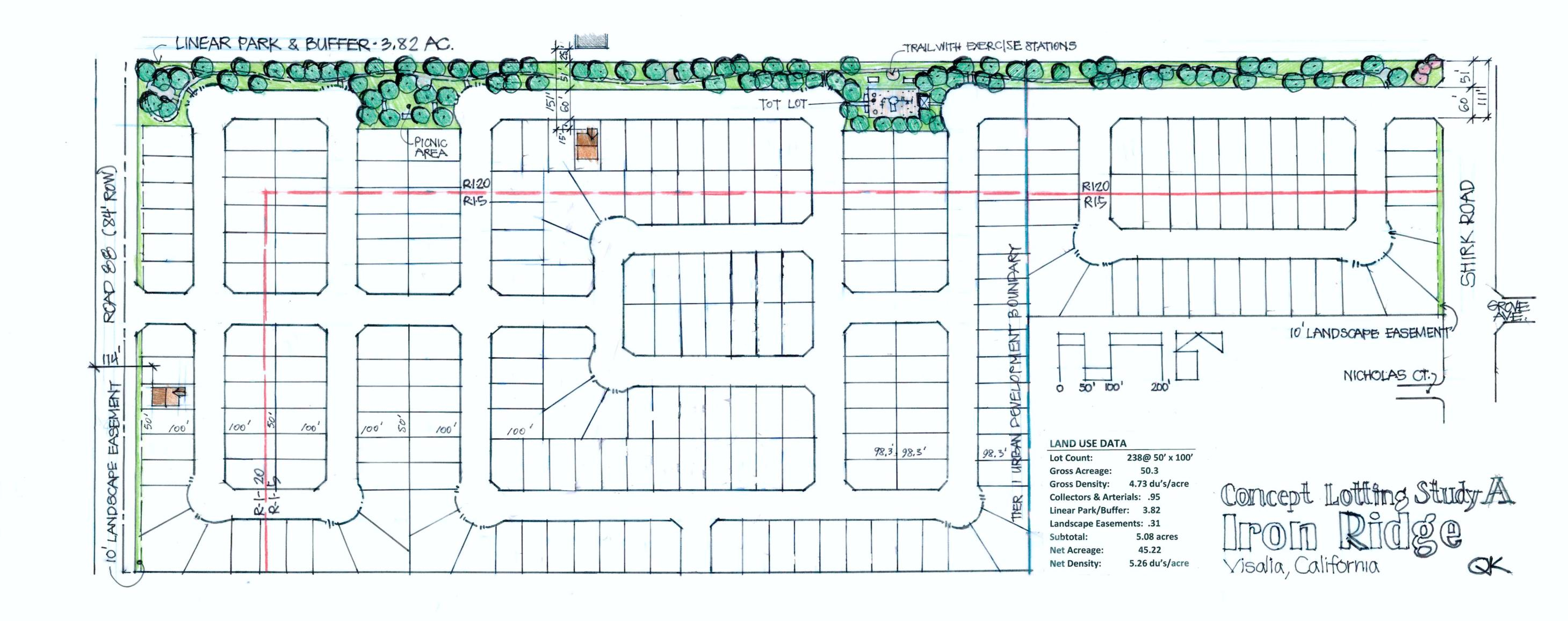
Steve Brandt, Principal Planner, AICP

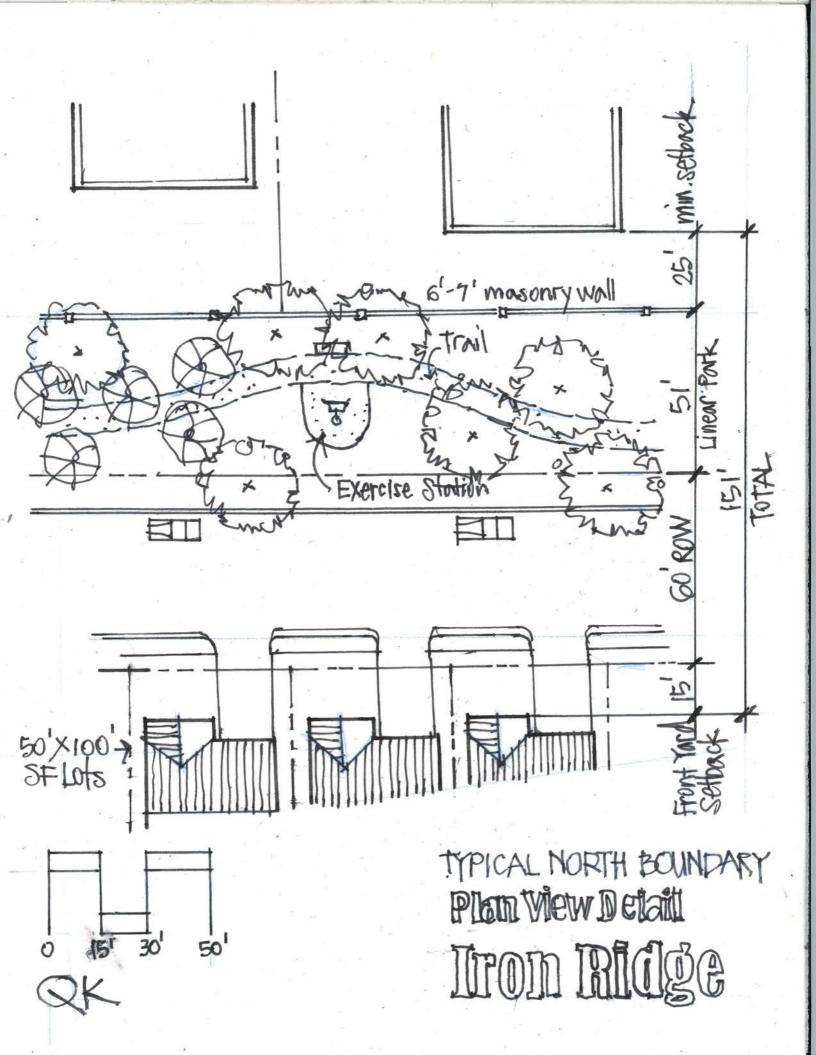
Attachments: Iron Ridge Concept Lotting Study A (5,000SF Lots + Linear Park)
Iron Ridge Concept Lotting Study B (20,000SF and 5,000SF Lots)

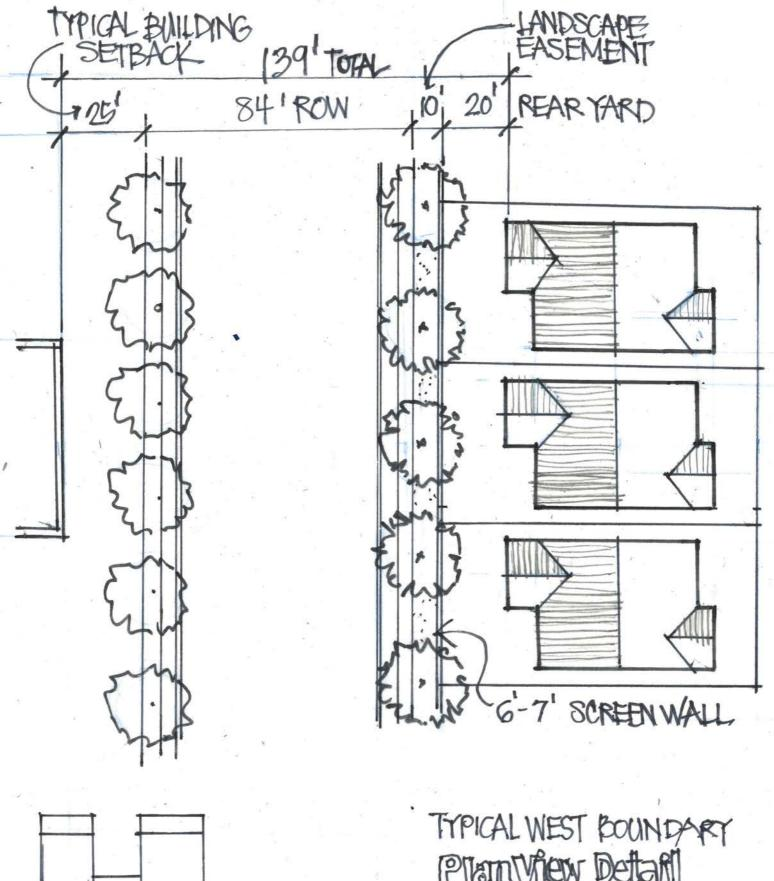
Iron Ridge Typical North Boundary Plan View Detail Iron Ridge Typical West Boundary Plan View Detail

cc: Cliff Ronk, DR Horton Trevor Stearns, QK Mike Ratajski, QK

210112 mr/ts







QK

15' 30

PlanView Detail

Troin Ridge

CITY OF VISALIA SITE PLAN REVIEW APPLICATION

- Additional information and assistance in filling out this application can be found at the City of Visalia website (www.visalia.city) or by calling (559) 713-4440-

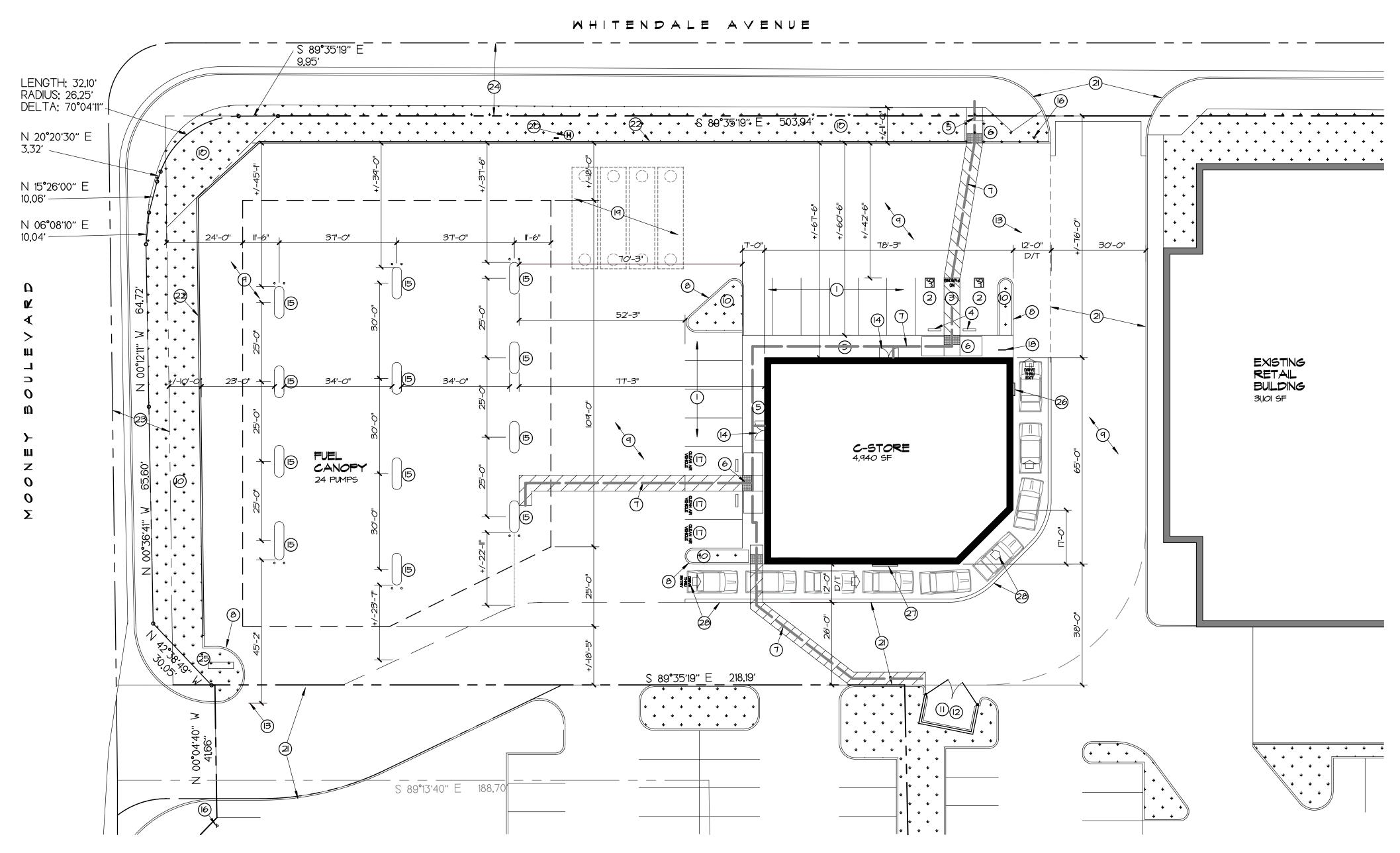
This application MUST be filled out in its entirety and submitted with an acceptable site plan (see site plan minimum requirements & submittal details on Page 2). Failure to provide all requested information may result in rejection of your application and exclusion from the Site Plan Review agenda.

Site Plan Review meetings are held on Wednesdays at 9am at City Hall East - 315 E Acequia Ave - Applicant(s) or Representative(s) must be present - Application submittal deadline is 4pm on Thursdays to be scheduled for the next available meeting -Project/Business Name: FASTRIP Date: 03.25.21 CONSTRUCTION OF A 4,940 FASTRIP CONVENIENCE STORE AND 12,365 SF FUEL CANOPY WITH 24 FUELING Project Description: GENERAL PROJECT INFORMATION POSITIONS. THE EXISTING TOY'S R US BUILDING AND PARKING TO THE SOUTH WILL REMAIN. If Resubmittal, Previous Site Plan Review Number: 21-030 Site Plan Review Resubmittal: Yes X No O Property Owner: Fastrip Oil Company, LP Applicant(s) Name: Paul Dhanens Architect, Inc. Contact: Andy Erb Project Address/Location: 2800 S. Mooney Boulevard, Visalia, CA 93277 Assessor Parcel Number: 122 - 320 - 078 Parcel Size (Acreage or Square Feet): Building or Suite Square Footage: 3.74 ACRES 4 940 SF / 12 365 CANOPY Are There Any Proposed Building Modifications: Yes O No --- THIS AREA FOR CITY STAFF USE ONLY ---Estimated Cost of Modifications to Building: Date Received: 03/25/2021 \$ N/A (New Structures) Describe All Proposed Building Modifications: SPR Agenda: 04/07/202|tem No. N/A - Existing parking areas modified and Zone: C-MU SPR No. 21-030 new structures proposed. Historic District: Yes O No 🛇 Flood Zone: AE O X/AE O - - A SEPARATE, DETAILED OPERATIONAL STATEMENT IS HIGHLY RECOMMENDED FOR ALL SUBMITTALS - -Existing/Prior Building Use: THE EXISTING SITE AREA PROPOSED FOR RECONSTRUCTION IS CURRENTLY A PARKING LOT. Proposed Building Use: Convenience Store and Gas Station with a drive-thru Proposed Hours of Operation: 24-HOUR OPERATIONS & TRAFFIC INFORMATION Days of Week In Operation (Circle): SU M T W Th F Sa Number of Employees Per Day: Existing Proposed 12 Number of Customers Per Day (Estimated): Existing Proposed 200 Predicted Peak Operating Hour: 7:00 am - 9:00 am and 4:00 pm - 8:00 pm Describe Any Truck Delivery Schedule & Operations: Truck deliveries are normally at night; Fuel deliveries from 7:00 am to 9:00 pm Please Identify Any Unique or Specific Traffic Patterns That Will Require Accommodations For Operations, Customers, or Employees (Provide Separate Attachment if Necessary): No unique traffic patterns anticipated. Describe Any Special Events Planned for the Facility: Grand opening on opening day

Page 1 of 2 - Application continues on back of this page

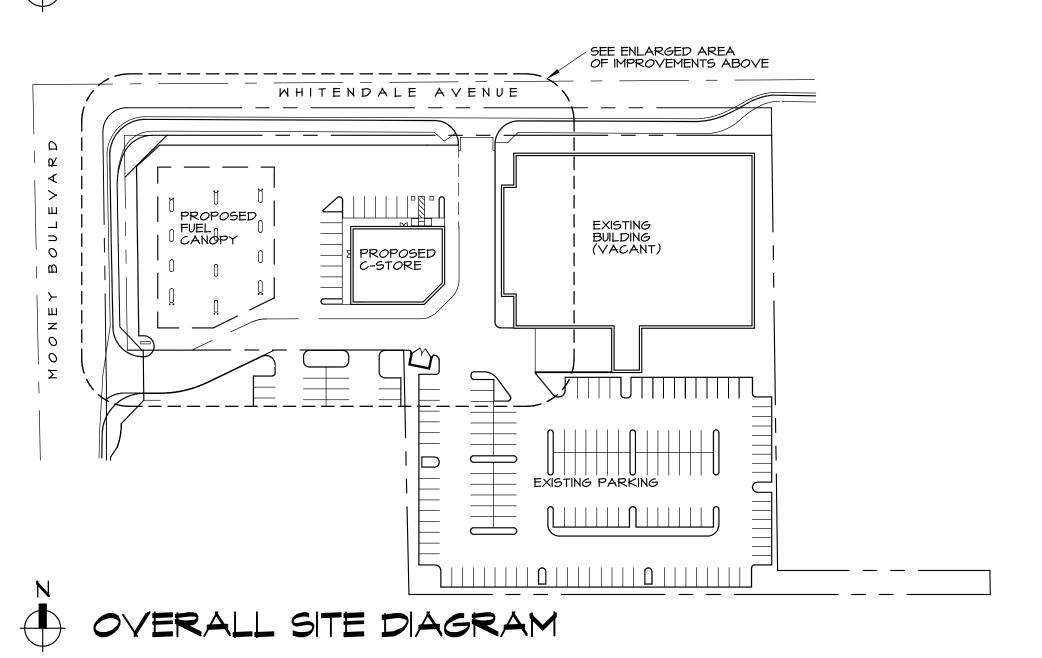
	SITE PLAN MINIMUM REQUIREMENTS
	Submit a digital copy of the site plan(s) and completed application on a flash drive or equivalent (PDF format preferred, hard paper copies
E S	not accepted).
PLAN REQUIREMENTS	Digital copies must be clear, legible, and on a layout sized appropriately to convey all necessary project information.
19	⇒ Site plan shall provide for and indicate all of the following:
N N	- North arrow - Existing & proposed structures - Loading/unloading areas
Z	 All existing & proposed site features Adjacent street names Accessible path of travel from right of way
SITE	- Site dimensions, including building - Refuse enclosures & containers - Accessible path of travel from ADA stall
0,	- Existing and proposed fencing at site - Valley oak trees (show drip line) - Location and width of drive approaches to site - Public improvements (curbs, sidewalks, - Existing & proposed landscaping - Tentative maps shall adhere to requirements
	- Public improvements (curbs, sidewalks, - Existing & proposed landscaping - Tentative maps shall adhere to requirements utility poles, hydrants, street lights, etc.) - Parking stalls (include ADA) of Visalia Municipal Code Section 16
	Applicant Information (Final comments will be mailed to the name and address provided below)
URE	Name: Paul Dhanens Architect, Inc. (Andy Erb) Signature of Owner or Authorized Agent*
REQUIRED SIGNATURE	Address:1330 22nd Street #100
Sigi	City, State, Zip Bakersfield, CA 93301 Owner Date
RED	Phone: (661) 326-8936 2-17-21
Ş	Email: andv@pdearchitect.com Authorized Agent* Date
~	
	* If signed by an authorized agent, the "Agency Authorization" information below must be completed for this application to be considered acceptable.
AUTHORIZATION FORM	OWNER: I, Factor Orl (amplant) declare as follows; I am the owner of certain real property bearing assessor's parcel number (APN): 122-320-078 AGENT: I designateAndv Erb of PDA. Inc
AGENCY AUTH	Signature of Owner Signature of Owner Signature of Agent Signat

Page 2 of 2



PROPOSED SITE PLAN

|"=20'



SITE ANALYSIS

A.P.N.

ZONING: MU-C (MIXED USE COMMERCIAL) SITE DRAINAGE: EXISTING DRAINS TO STREETS SITE AREA: 162,732 SF (3.74 ACRES) BUILDING AREAS
EXISTING RETAIL (TOYS R US):
PROPOSED FASTRIP: 31,101 SF (19.1% OF SITE) 4,940 SF (3% OF SITE) PROPOSED FUEL CANOPY: 12,365 SF (7.5% OF SITE) +/-22,446 SF (13.8% OF SITE) NEW/EXISTING LANDSCAPE AREA: NUMBER OF STORIES: BUILDING OCCUPANCY: PARKING REQUIRED EXISTING RETAIL BUILDING (31,101 SF/ 3,00): 104 SPACES

122-320-078

PROPOSED FASTRIP (4,940 SF/ 300):

16 SPACES

TOTAL NEW/EXISTING PARKING REQUIRED:

120 SPACES TOTAL

PARKING PROVIDED

PARKING PROVIDED

PARKING PROVIDED

EXISTING PARKING TO REMAIN (SOUTH OF RETAIL BLD'G):

PROPOSED NEW FASTRIP PARKING SPACES:

IOTAL NEW/EXISTING PARKING PROVIDED:

155 SPACES TOTAL


KEYNOTES

- 9'-0" WIDE \times 19'-0" DEEP PARKING STALL PER CITY OF VISALIA STANDARDS (INCLUDING 2'-0" OVERHANG WHERE SHOWN)
- 2 | 12'-0"x |9'-0" VAN OR 9'-0"x 20'-0" ACCESSIBLE PARKING STALL WITH 3'-0"x 3'-0" PAINTED STALL SIGN AND 70" SQ IN POLE MOUNTED PARKING SIGN DISPLAYING THE INTERNATIONAL SYMBOL OF ACCESSIBILITY WITH AN ADDITIONAL SIGN OR LANGUAGE STATING "MINIMUM FINE \$250.00" INCLUDE SIGN MOUNTED BELOW STATING "VAN ACCESSIBLE" WHERE APPROPRIATE PER CBC SECTION ||29B-80" MINIMUM HEIGHT TO THE BOTTOM OF ALL POLE SIGNS
- 3) 5'-O" MINIMUM WIDE HANDICAP ACCESSIBLE AISLE PARKING SPACES WITH THE WORDS "NO PARKING" IN 12" HIGH CONTRASTING LETTERS- SLOPE NOT TO EXCEED 2% IN ANY DIRECTION
- (4) CONCRETE WHEEL STOPS TO PREVENT VEHICLES FROM OVERHANGING ACCESSIBLE CURB RAMPS
- 5 4'-0" WIDE MINIMUM CONCRETE AND AC PAVED WALK WITH SLOPE NOT TO EXCEED 5% IN THE DIRECTION OF TRAVEL AND CROSS SLOPE NOT
- 6 CURB RAMP WITH 3'-O" BORDER OF TRUNCATED DOME TILES AT FLUSH CONDITION BETWEEN CONCRETE WALKWAY AND VEHICULAR AREA FOR ACCESSIBLE PATH OF TRAVEL TO AND FROM PUBLIC WAY AND/OR ACCESSIBLE PARKING STALLS AND AISLES
- DASHED LINE DENOTES ACCESSIBLE PATH OF TRAVEL TO PUBLIC WAY AND ACCESSIBLE PARKING SPACES. MAXIMUM SLOPE DOES NOT EXCEED 5% AND CROSS SLOPE DOES NOT EXCEED 2% SEE CIVIL DRAWINGS FOR ACTUAL SLOPES AND GRADE CHANGES
- (8) NEW 6" CONCRETE CURB SEE GRADING PLAN FOR ADDITIONAL INFORMATION
- A.C. PAVING PER MINIMUM COUNTY STANDARDS VERIFY WITH FINAL SOILS REPORT
- LANDSCAPE AREA / PLANTER WITH IRRIGATION, SHRUBS, GROUND-COVER, AND TREES PER CITY OF VISALIA STANDARDS
- (I) APPROXIMATE LOCATION OF 8'-0"x 15'-0" (INTERIOR DIMENSIONS CURB TO CURB) 3-BIN CONCRETE BLOCK TRASH ENCLOSURE ON CONCRETE PAD PER CITY OF VISALIA STANDARDS
- (12) APPROXIMATE LOCATION OF BUILDING OCCUPANT'S EXTERIOR RECYCLING STORAGE BIN(S) PER CALIFORNIA GREEN CODE SECTION 5.410.1- VERIFY FINAL LOCATION WITH OCCUPANT
- (3) APPROXIMATE LOCATION EXISTING CURB AND LANDSCAPE AREA TO BE REMOVED
- (4) LEVEL CONCRETE LANDING WITH SLOPE NOT EXCEEDING 2% IN ANY DIRECTION AND 2'-0" CLEAR ON STRIKE SIDE OF DOOR- INTEGRATE
- INTO EXISTING CONCRETE WALKWAY

 (5) APPROXIMATE LOCATION OF MILITIPLE PRODUCT DISPENSED (MPD)
- (5) APPROXIMATE LOCATION OF MULTIPLE PRODUCT DISPENSER (MPD) WITH FUELING POSITIONS ON TWO (2) SIDES
- (6) IT"x22" POLE MOUNTED SIGN WITH I" HIGH LETTERS STATING THE FOLLOWING (BLANK SPACES SHALL BE FILLED IN WITH APPROPRIATE INFORMATION AS A PERMANENT PART OF THE SIGN): "UNAUTHORIZED VEHICLES PARKED IN DESIGNATED ACCESSIBLE SPACES NOT DISPLAYING DISTINGUISHING PLACARDS OR LICENSE PLATES ISSUED FOR PERSONS WITH DISABILITIES MAY BE TOWED AWAY AT OWNER'S EXPENSE. TOWED VEHICLES MAY BE RECLAIMED AT ________ OR BY TELEPHONING_____." BOTTOM OF SIGN AT 80" MIN
- PAINT, IN THE PAINT USED FOR STALL STRIPING, THE WORDS "CLEAN AIR/VANPOOL/EV" IN 12" TALL LETTERS SUCH THAT THE LOWER EDGE OF THE LAST WORD ALIGNS WITH THE END OF THE STALL STRIPING AND IS VISIBLE BENEATH A PARKED VEHICLE (PER CGBSC DIVISION 5.106.5.2.1)- (3) TOTAL SPACES REQUIRED AS SHOWN
- (B) APPROXIMATE LOCATION OF SHORT TERM U-STYLE LOOP BICYCLE PARKING RACK WITH LOCATIONS FOR (2) BIKES MINIMUM (5 PERCENT) TO BE PARKED AT ONE TIME ON 3 1/2" THICK CONCRETE PAD- SEE SITE PLAN FOR DIMENSIONS (PER CGBSC DIVISION 5.106.4.1)
- APPROXIMATE LOCATION OF UNDER-GROUND FUEL TANKS- FINAL LOCATION SHALL BE CONFIRMED WITH CHEVRON VENDOR DRAWINGS
- APPROXIMATE LOCATION OF FUEL VENTS AND HEALY TANK AT +10"-0"
 ABOVE GRADE- VERIFY WITH FINAL FUEL DRAWINGS
- (21) EXISTING SHARED CURB RETURN AND VEHICULAR ACCESS EASEMENT TO REMAIN PER ACCESS AGREEMENT
- 2) EXISTING 3'-0" HIGH CONCRETE BLOCK LANDSCAPE WALL TO REMAIN

 (B.O') ALONG MOONEY BOULEVARD TO THE CITY OF VISALIA PER
- DOC 93-054767

 APPROXIMATE LINE DENOTING IRREVOCABLE OFFER OF DEDICATION (23.0') ALONG WHITENDALE AVE TO THE CITY OF VISALIA PER DOC 93-054768
- (25) EXISTING MAIN WATER BACKFLOW DEVICE TO REMAIN
- EXISTING MAIN WATER BACKFLOW DEVICE
- 20 APPROXIMATE LOCATION OF DRIVE-THRU MINDOM
 (21) APPROXIMATE LOCATION OF DRIVE-THRU MENU BOARD
- 28 12" WIDE DRIVE-THRU LANE BOARDER PAINTED IN REFLECTORIZED YELLOW PAINT- INCLUDE DIRECTIONAL ARROWS AT ENTRY POINT, EXIT POINT AND EVERY 50' O.C MAX



PAUL DHANENS • ARCHITECT

ARCHITECT

CENSED A RCHITECT

NO. C-23843

RENEWAL

RENEWAL

1330 22nd STREET, SUITE 100 BAKERSFIELD, CALIFORNIA 93301 TELEPHONE: (661) 326-8936 FACSIMILE: (661) 326-8937

COPYRIGHT

PAUL DHANENS ARCHITECT expressly reserves its copyright and other property rights in these documents which are not to be reproduced, changed or copied in any written graphic or electronic form, nor assigned to any third party without the expressed written consent of PAUL DHANENS ARCHITECT.

NOTICE TO CONTRACTORS
Written dimensions on these drawings shall take
precedence over scaled dimensions, Contractor
shall verify and be responsible for confirming
all dimensions and shall notify the architect
immediately of any discrepancies or field
variations discovered,

PROJECT

FASTRIP

2800 S MOONEY BLVD VISALIA, CA

DATE ISSUED FOR

3-II-2I SITE PLAN REVIEW (2)

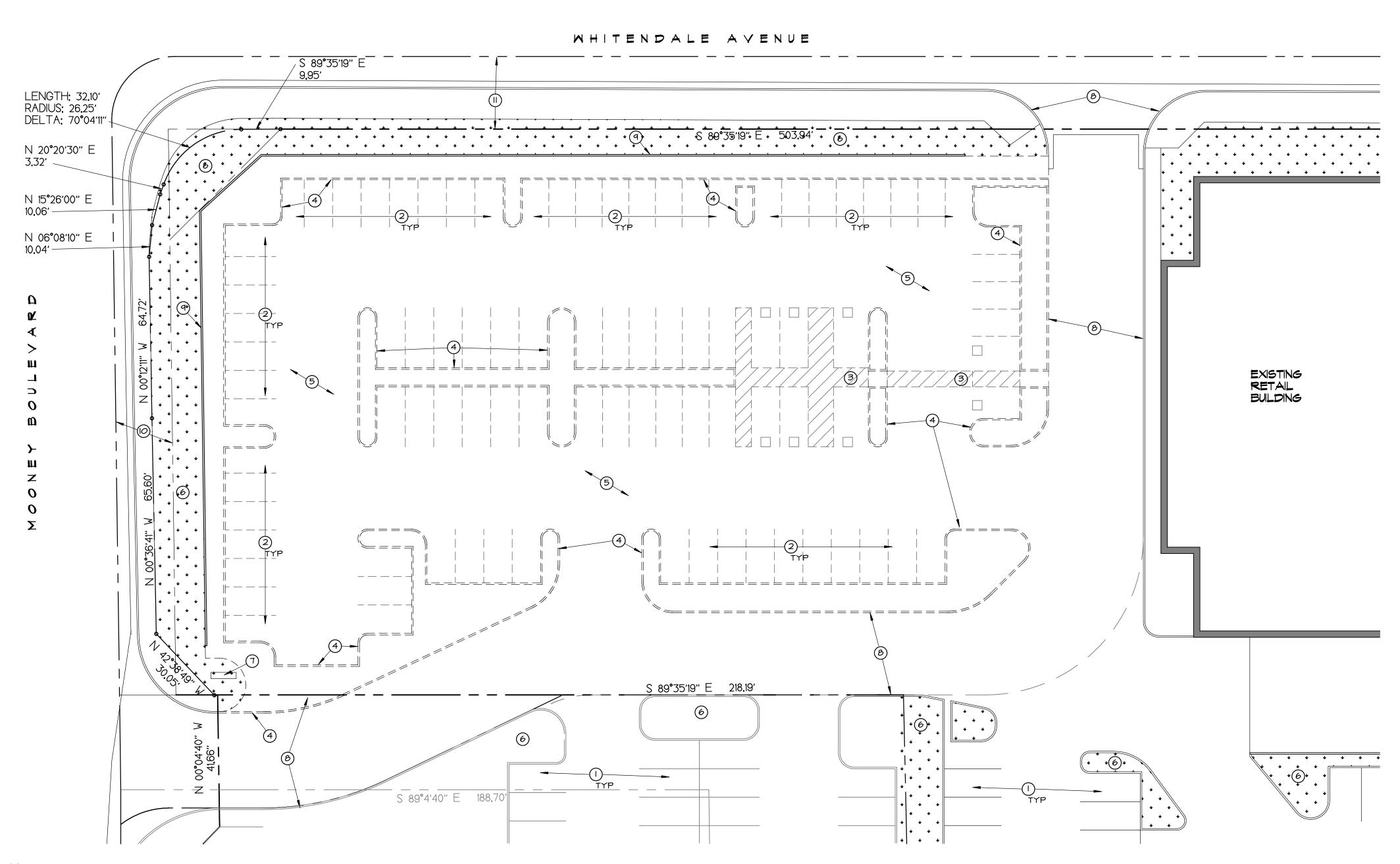
NO. REVISIONS

1
2
3

PROPOSED SITE PLAN

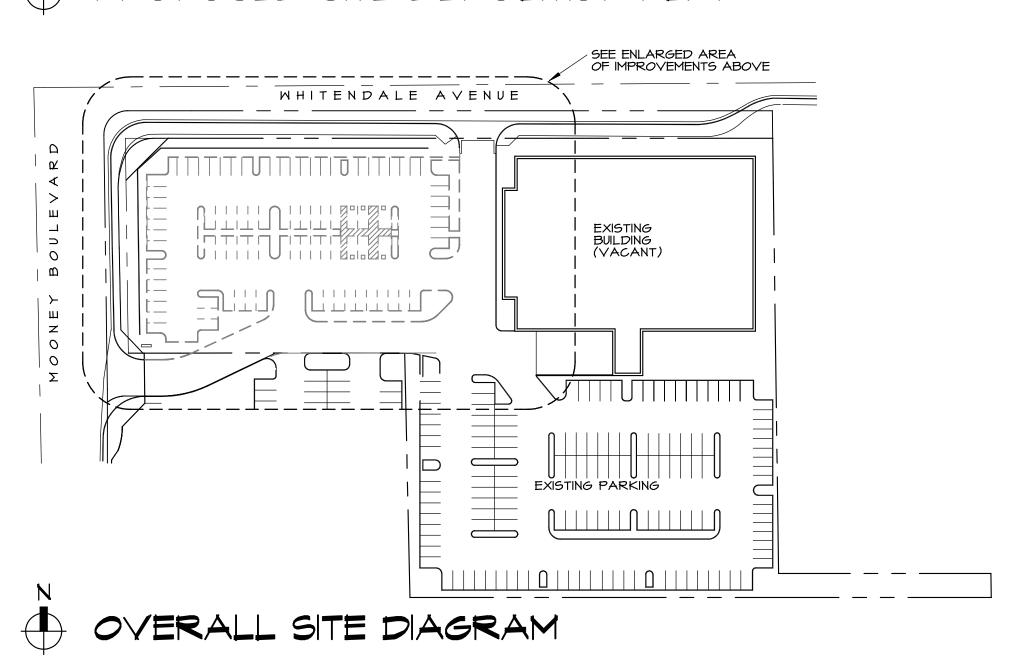
FILE NAME: 2693A1-0

SHEET



PROPOSED SITE DEMOLITION PLAN

|"=20["]



SITE ANALYSIS

A.P.N. 122-320-078

ZONING: MU-C (MIXED USE COMMERCIAL)

SITE DRAINAGE: EXISTING DRAINS TO STREETS

SITE AREA: 162,732 SF (3.74 ACRES)

BUILDING AREA
EXISTING RETAIL (TOYS R US): 31,101 SF (191,1% OF SITE)

EXISTING PARKING COUNTS TOTAL EXISTING PARKING: PARKING PROPOSED TO BE REMOVED:

TOTAL EXISTING PARKING REMAINING:

232 SPACES 9 SPACES

151 SPACES TOTAL

KEYNOTES


- EXISTING 9'-0" WIDE x 19'-0" DEEP PARKING STALL PER CITY OF VISALIA STANDARDS TO REMAIN
- 2) EXISTING 9'-0"x 20'-0" ACCESSIBLE PARKING SPACE AND SIGNAGE TO BE REMOVED
- 3 EXISTING 4'-0" MINIMUM WIDE HANDICAP ACCESSIBLE AISLE /PATH OF TRAVEL
- 4 EXISTING CONCRETE CURB AND ADJACENT LANDSCAPE AREA TO BE REMOVED
- (5) EXISTIGN A.C. PAVING TO BE REMOVED
- 6 EXISTING TO REMAIN LANDSCAPE AREA / PLANTER WITH IRRIGATION, SHRUBS, GROUND-COVER, AND TREES TO REMAIN
- 7 EXISTING MAIN WATER BACKFLOW DEVICE TO REMAIN
- EXISTING SHARED CURB RETURN AND VEHICULAR ACCESS EASEMENT TO REMAIN PER ACCESS AGREEMENT

 EXISTING 3'-O" HIGH CONCRETE BLOCK LANDSCAPE WALL TO REMAIN
- (18.0') ALONG MOONEY BOULEVARD TO THE CITY OF VISALIA PER
- APPROXIMATE LINE DENOTING IRREVOCABLE OFFER OF DEDICATION (23.0') ALONG WHITENDALE AVE TO THE CITY OF VISALIA PER DOC 93-054768



PAUL DHANENS • ARCHITECT

ARCHITECT



1330 22nd STREET, SUITE 100 BAKERSFIELD, CALIFORNIA 93301 TELEPHONE: (661) 326-8936 FACSIMILE: (661) 326-8937

COPYRIGHT

PAUL DHANENS ARCHITECT expressly reserves its copyright and other property rights in these documents which are not to be reproduced, changed or copied in any written, graphic or electronic forn, nor assigned to any third party without the expressed written consent of PAUL DHANENS ARCHITECT.

NOTICE TO CONTRACTORS
Written dimensions on these drawings shall take precedence over scaled dimensions. Contractor shall verify and be responsible for confirming all dimensions and shall notify the architect immediately of any discrepancies or field variations discovered,

PROJECT

FASTRIP

2800 S MOONEY BLVD Visalia, ca

DATE ISSUED FOR

3-II-2I SITE PLAN REVIEW (2)

PROPOSED SITE DEMOLITION PLAN

FILE NAME: 2693A1-0

SHEET

SPR-II

CITY OF VISALIA SITE PLAN REVIEW APPLICATION

- Additional information and assistance in filling out this application can be found at the City of Visalia website (www.visalia.city) or by calling (559) 713-4440-



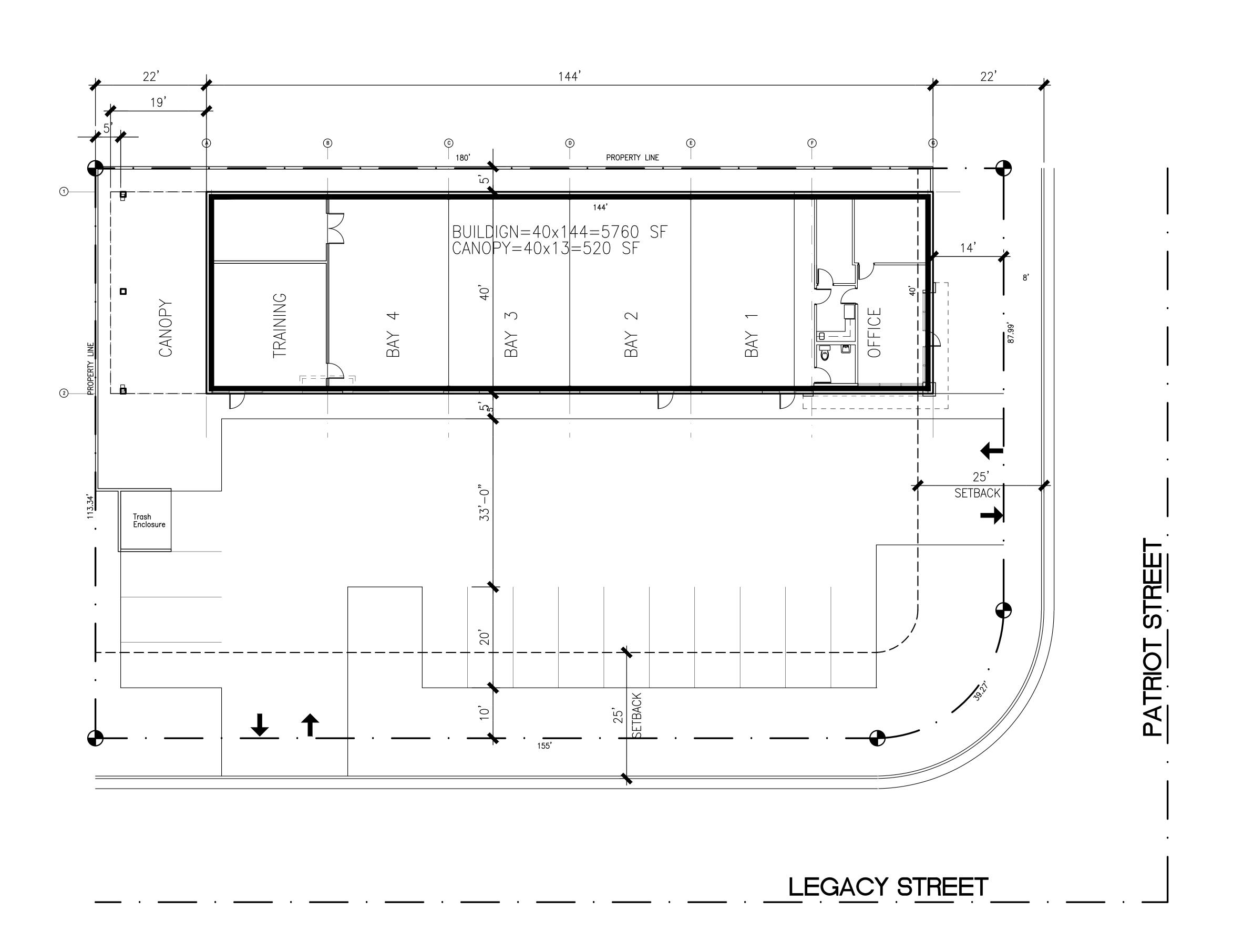
This application MUST be filled out in its entirety and submitted with an acceptable site plan (see site plan minimum requirement details below). Failure to provide all requested information may result in rejection of your application and exclusion from the Site Plan Review agenda.

Site Plan Review meetings are held on Wednesdays at 9am at City Hall East - 315 E Acequia Ave - Applicant(s) or Representative(s) must be present -- Application submittal deadline is 4pm on Thursdays to be scheduled for the next available meeting -Project/Business Name: Project Description: Yes O No Site Plan Review Resubmittal: If Resubmittal, Previous Site Plan Review Number: Property Owner: Applicant(s) Name: Project Address/Location: Assessor Parcel Number: Building or Suite Square Footage: Approx 5700 Parcel Size (Acreage or Square Feet): 20,038 --- THIS AREA FOR CITY STAFF USE ONLY ---Are There Any Proposed Building Modifications: Date Received: 03/26/2021 Estimated Cost of Modifications to Building: SPR Agenda: 04/07/2021em No. Describe All Proposed Building Modifications: SPR No. 21-051 Yes No Q Historic District: AE (XMX/AE () Flood Zone: - - A SEPARATE, DETAILED OPERATIONAL STATEMENT IS HIGHLY RECOMMENDED FOR ALL SUBMITTALS - -Existing/Prior Building Use: HVAC Proposed Building Use: Proposed Hours of Operation: W Days of Week In Operation (Circle): Existing Number of Employees Per Day: Proposed Number of Customers Per Day (Estimated): Existing Proposed Predicted Peak Operating Hour: Describe Any Truck Delivery Schedule & Operations: all times afternoon. between 4-5 11 Please Identify Any Unique or Specific Traffic Patterns That Will Require Accommodations For Operations, Customers, or Employees (Provide Separate Attachment if Necessary): Describe Any Special Events Planned for the Facility:

Page 1 of 2 - Application continues on back of this page

	SITE PLAN MINIMUM REQUIREMENTS
	Plan(s) must be clear, legible, and on a sheet size appropriate to easily convey all necessary project information. Suggested minimum
NTS	sheet size for site plans is 11"x17" (Excludes tentative parcel and final maps)
SITE PLAN REQUIREMENTS	Site plan shall provide for and indicate all of the following: - North arrow - Existing & proposed structures - All existing & proposed site features - All existing & proposed site features - Site dimensions, including building - Refuse enclosures & containers - Existing and proposed fencing at site - Valley oak trees (show drip line) - Public improvements (curbs, sidewalks, Existing & proposed landscaping utility poles, hydrants, street lights, etc.) - Parking stalls (include ADA) Submit 20 copies of the site plan with this application, folded to a legal size of 9" x 12" with the print on the outside (no rolled plans)
	Applicant Information (Final comments will be mailed to the name and address provided below)
REQUIRED SIGNATURE	Name: Mark DeVries Signature of Owner or Authorized Agent* Address: 301 Estee Street St. 8 City, State, Zip Baker sfrett CA 93301 Owner Phone: 661 - 240 - 7508 Email: Mark @ Hink marach. com Authorized Agent* Authorized Agent* Date * If signed by an authorized agent, the "Agency Authorization" information below must be completed for this application to be considered acceptable.
	AGENCY AUTHORIZATION
AGENCY AUTHORIZATION FORM	OWNER: I, Mark Davies
	Gwner Phone Number Agent Phone Number
	Office Finding Figure 1

Page 2 of 2




Project:

New Monarch Home Services Facility

721 N. Patriot Street Visalia, CA

GLMAR Construction Inc Design—Construction Services



SITE PLAN

DATE ISSUED

CLIENT REVIEW

3.18.21

CCR REVIEW

PLAN CHECK

COMPLIANCE LIST

BUILDING PERMIT

 MARK
 DATE
 REVISION

 1
 .
 .

 2
 .
 .

 3
 .
 .

 4
 .
 .

 6
 .
 .

DATE 10.20.20

JOB NO. 0.15

JOB NO.

20-015

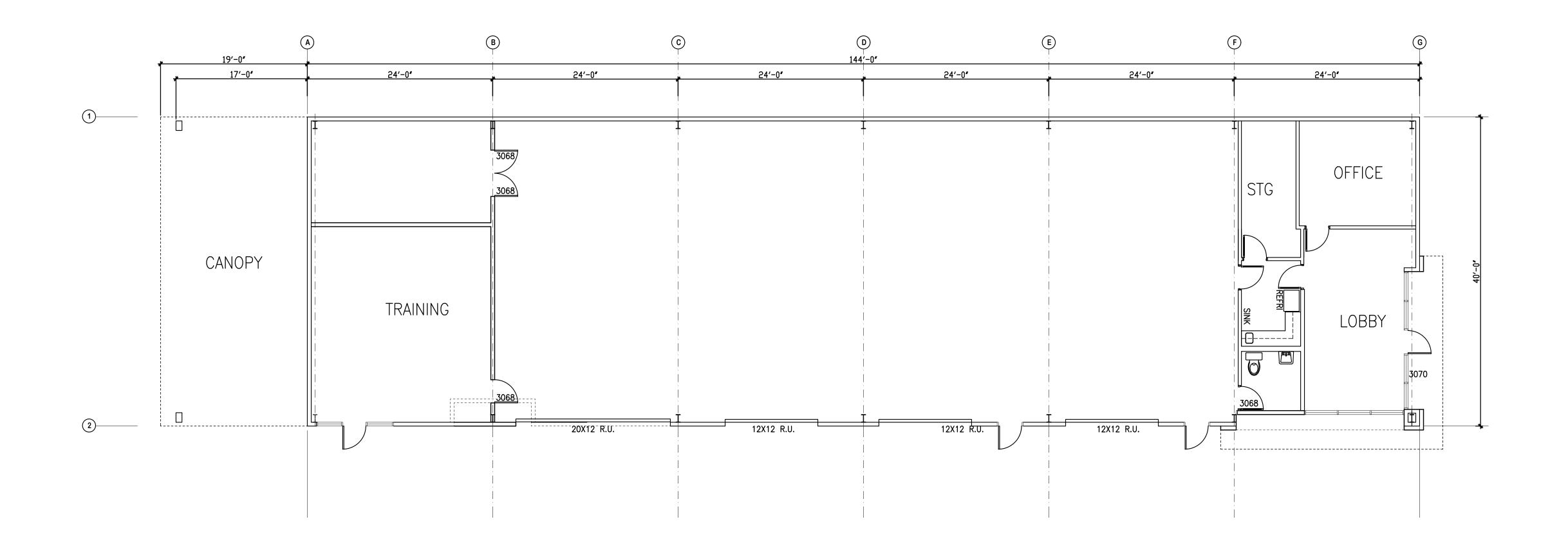
DRAWN BY

CHECKED BY

SITE PLAN

0 5' 10' 20'

1" = 10' - 0"




Project:

New Monarch Home Services Facility

721 N. Patriot Street Visalia, CA

GLMAR
Construction Inc
Design—Construction Services



Gilbert M. Wong
Architect/President
C 12967

608 DAVIES CT
BAKERSFIELD, CA
93309-1416
(661) 631 2254
Fax (661) 631 2254

FLOOR PLAN

DATE ISSUED

CLIENT REVIEW

3.18.21 CCR REVIEW

PLAN CHECK
COMPLIANCE LIST
BUILDING PERMIT

DATE S 10.20.20

JOB NO. 20-015

DRAWN BY

JOB NO.

20-015

DRAWN BY

CHECKED BY

FLOOR PLAN

1/8"

CITY OF VISALIA SITE PLAN REVIEW APPLICATION

- Additional information and assistance in filling out this application can be found at the City of Visalia website (www.visalia.city) or by calling (559) 713-4440-

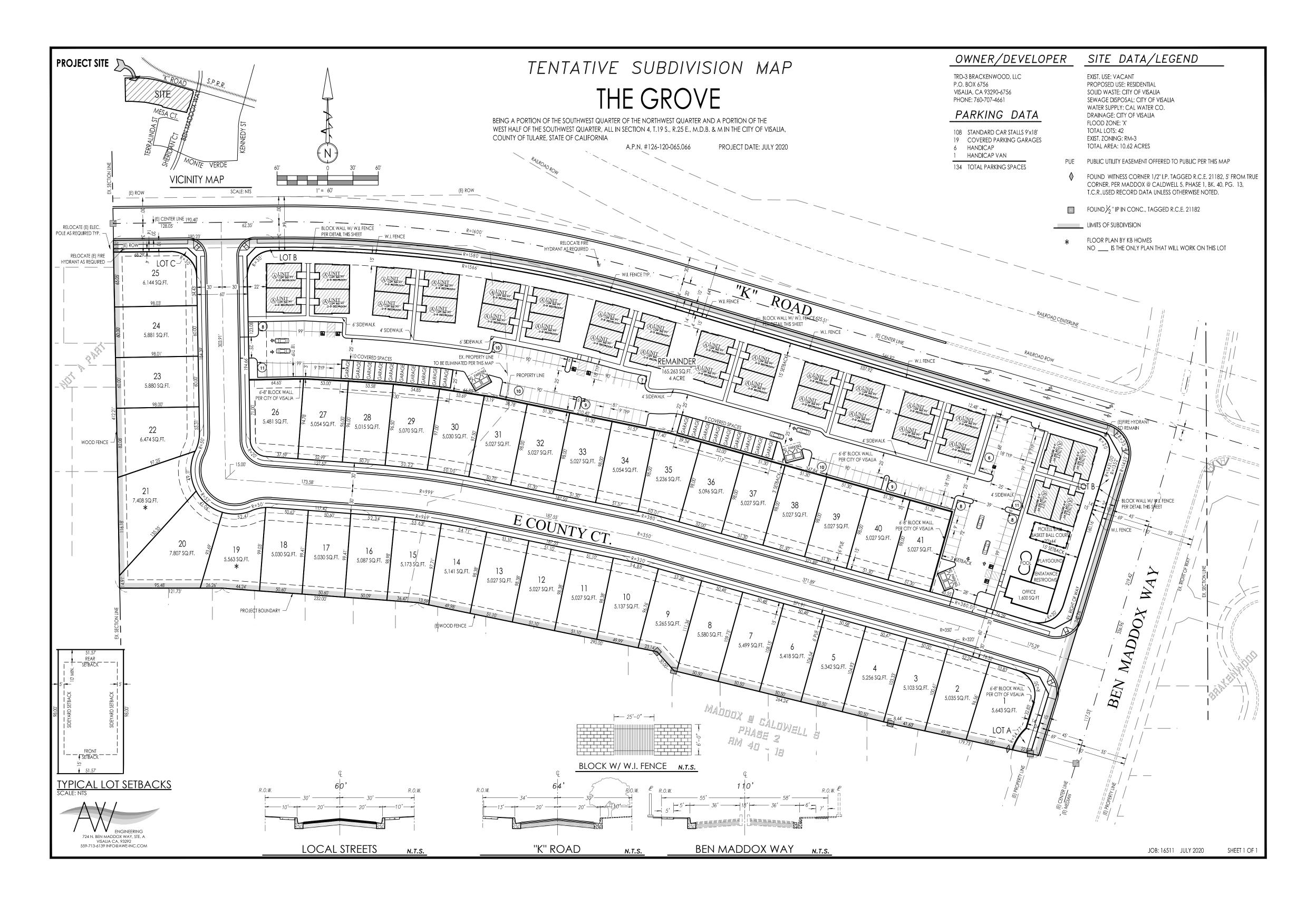


This application MUST be filled out in its entirety and submitted with an acceptable site plan (see site plan minimum requirements & submittal details on Page 2). Failure to provide all requested information may result in rejection of your application and exclusion from the Site Plan Review agenda.

- Site Plan Review meetings are held on Wednesdays at 9am at City Hall East - 315 E Acequia Ave - Applicant(s) or Representative(s) must be present

Project/Business Name:	FRD-3 Brackenwood, LLC	
Project Description: Brackenw	rood II aka The Grove - TSM review for mixed use m	ulti-family & single-family residential development.
Site Plan Review Resubmittal:	Yes X No If Resubmittal, Previou	us Site Plan Review Number: Ref: 2019-216
	rackenwood, LLC	
	Brackenwood, LLC	
Project Address/Location:		
Assessor Parcel Number: 126-120-065 & 066		
Parcel Size (Acreage or Square Fe	et): approx. 11.2 Building or	n/a parcel is vacant land
Are There Any Proposed Building I	Modifications: Yes No X	THIS AREA FOR CITY STAFF USE ONLY
Estimated Cost of Modifications to	Building: \$ n/a	Date Received: 03/29/2021
Describe All Proposed Building Mo	difications: n/a	SPR Agenda: 04/07/2021 Item No
		Zone: R-M-2 SPR No. 21-052
		Historic District: Yes No
		Flood Zone: X X AE X/AE
	E, DETAILED OPERATIONAL STATEMENT IS HIGHLY	RECOMMENDED FOR ALL SUBMITTALS
	Parcel is vacant land	
	w construction; residential development n/a	
Proposed Hours of Operation:		
Days of Week In Operation (Circle)		
Number of Employees Per Day:		Proposed
Number of Customers Per Day (Es	timated): Existing	Proposed
Predicted Peak Operating Hour:	-	
Describe Any Truck Delivery Scheo	dule & Operations:	
Discontinuo de Considio Trettio Dettorno That Will Describe Assessmentations For Constituto Continuo de France		
Please Identify Any Unique or Specific Traffic Patterns That Will Require Accommodations For Operations, Customers, of Chronicle Conserved Attackment if Necessary).		
(Provide Separate Attachment if N	ecessary):	
Describe Accessors 115 15	and for the Facility	
Describe Any Special Events Planr	led for the Facility:	

	SITE PLAN MINIMUM REQUIREMENTS		
LS	Submit a digital copy of the site plan(s) and completed application on a flash drive or equivalent (PDF format preferred, hard paper copies not accepted).		
not accepted).			
IIREN	Digital copies must be clear, legible, and on a layout sized appropriately to convey all necessary project information.		
SITE PLAN REQUIREMENTS	 ⇒ Site plan shall provide for and indicate all of the following: North arrow Existing & proposed structures Adjacent street names Site dimensions, including building Existing and proposed fencing at site Valley oak trees (show drip line) Existing and proposed fencing at site Public improvements (curbs, sidewalks, utility poles, hydrants, street lights, etc.) Parking stalls (include ADA) Loading/unloading areas Accessible path of travel from right of way Accessible path of travel from ADA stall Location and width of drive approaches to site Tentative maps shall adhere to requirements of Visalia Municipal Code Section 16 		
	Applicant Information (Final comments will be mailed to the name and address provided below)		
TURE	Name: TRD-3 Brackenwood, LLC Signature PocyWillendow:Authorized Agent* 3/29/2021		
GNA	Address: F.O. BOX 0750 Owner 03A11DBA5830498 Date		
ED SI	City, State, Zip		
REQUIRED SIGNATURE	Phone: 760-707-4661 Email: jcroberts100@gmail.com Authorized Agent* Date		
_	* If signed by an authorized agent , the "Agency Authorization" information below must be completed for this application to be considered acceptable.		
	AGENCY AUTHORIZATION		
AGENCY AUTHORIZATION FORM	OWNER: I,		
	Page 2 of 2		



(Rev. 11/06)

Order Number: 0131-624446ala

Page Number: 1



First American Title Company

4750 Willow Road, Suite 275 Pleasanton, CA 94588

California Department of Insurance License No. 151

Escrow Officer:

Phone:

(916)786-5300

Fax No.:

(866)648-7806

E-Mail:

bclarke@firstam.com

Title Officer: Kimberly Speer
Phone: (925)356-7195
Fax No.: (714)689-4257
E-Mail: kspeer@firstam.com

E-Mail Loan Documents to: Lenders please contact the Escrow Officer for email address for

sending loan documents.

Buyer: D.R. Horton CA3, Inc.
Owner: TRD3 – Brackenwood, LLC

Property: APNs: 126-120-065-000 &, 126-120-066-000

Visalia, CA

PRELIMINARY REPORT

In response to the above referenced application for a policy of title insurance, this company hereby reports that it is prepared to issue, or cause to be issued, as of the date hereof, a Policy or Policies of Title Insurance describing the land and the estate or interest therein hereinafter set forth, insuring against loss which may be sustained by reason of any defect, lien or encumbrance not shown or referred to as an Exception below or not excluded from coverage pursuant to the printed Schedules, Conditions and Stipulations of said Policy forms.

The printed Exceptions and Exclusions from the coverage and Limitations on Covered Risks of said policy or policies are set forth in Exhibit A attached. The policy to be issued may contain an arbitration clause. When the Amount of Insurance is less than that set forth in the arbitration clause, all arbitrable matters shall be arbitrated at the option of either the Company or the Insured as the exclusive remedy of the parties. Limitations on Covered Risks applicable to the CLTA and ALTA Homeowner's Policies of Title Insurance which establish a Deductible Amount and a Maximum Dollar Limit of Liability for certain coverages are also set forth in Exhibit A. Copies of the policy forms should be read. They are available from the office which issued this report.

Please read the exceptions shown or referred to below and the exceptions and exclusions set forth in Exhibit A of this report carefully. The exceptions and exclusions are meant to provide you with notice of matters which are not covered under the terms of the title insurance policy and should be carefully considered.

It is important to note that this preliminary report is not a written representation as to the condition of title and may not list all liens, defects, and encumbrances affecting title to the land.

CLTA Preliminary Report Form

(Rev. 11/06) Page Number: 2

This report (and any supplements or amendments hereto) is issued solely for the purpose of facilitating the issuance of a policy of title insurance and no liability is assumed hereby. If it is desired that liability be assumed prior to the issuance of a policy of title insurance, a Binder or Commitment should be requested.

Order Number: 0131-624446ala

Page Number: 3

Dated as of January 14, 2021 at 7:30 A.M.

The form of Policy of title insurance contemplated by this report is:

ALTA Extended Loan Policy - 2006

ALTA Extended Owner Policy - 2006

A specific request should be made if another form or additional coverage is desired.

Title to said estate or interest at the date hereof is vested in:

QUEST EQUITY LLC, A NEVADA LIMITED LIABILITY COMPANY, SUBJECT TO ITEM NOS. 10 AND 20

The estate or interest in the land hereinafter described or referred to covered by this Report is:

A fee.

The Land referred to herein is described as follows:

(See attached Legal Description)

At the date hereof exceptions to coverage in addition to the printed Exceptions and Exclusions in said policy form would be as follows:

- 1. General and special taxes and assessments for the fiscal year 2021-2022, a lien not yet due or payable.
- 2. General and special taxes and assessments for the fiscal year 2020-2021.

First Installment: \$2,350.58, PAID

Penalty: \$0.00

Second Installment: \$2,350.58, OPEN

Penalty: \$0.00 Tax Rate Area: \$0.00

A. P. No.: 126-120-065-000

Affects: PARCEL 1

3. General and special taxes and assessments for the fiscal year 2020-2021.

First Installment: \$3,024.51, PAID

Penalty: \$0.00

Second Installment: \$3,024.51, OPEN

Penalty: \$0.00 Tax Rate Area: \$0.00

A. P. No.: 126-120-066-000

Page Number: 4

Affects: PARCEL 2

4. The lien of supplemental taxes, if any, assessed pursuant to Chapter 3.5 commencing with Section 75 of the California Revenue and Taxation Code.

5. An easement for public utilities and incidental purposes, recorded December 20, 1909 in <u>Book 15, Page 279</u> and recorded January 29, 1915 in <u>Book 32, Page 388</u>, both of Contracts.

In Favor of: Mt. Whitney Power and Electric Company

Affects: The South half and the South half of the North half of said

Section 4

The location of the easement cannot be determined from record information.

6. An easement for public utilities and incidental purposes, recorded February 28, 1966 in Instrument No. 7624 in Book 2640, Page 430 of Official Records.

In Favor of: Southern California Edison Company

Affects: Parcel 1

- 7. The terms and provisions contained in the document entitled "Resolution No. 8291" recorded January 30, 1989 as Instrument No. 4890 in Book 4795, Page 762 of Official Records.
- 8. An easement for all rights to use, access, operate, maintain, repair and replace the existing water well, pumping equipment, pipe lines, power poles and electrical lines appurtenant thereto, and all rights to use, operate and maintain the existing water pipe line and incidental purposes, recorded August 21, 1991 as Instrument No. <u>53450</u> of Official Records.

In Favor of: Caldwell 101
Affects: Parcel 2

9. A deed of trust to secure an original indebtedness of \$1,150,000.00 recorded November 03, 2017 as INSTRUMENT NO. 2017-0068014 OF OFFICIAL RECORDS.

Dated: October 26, 2017
Trustor: QUEST EQUITY LLC

Trustee: CHICAGO TITLE COMPANY, A CALIFORNIA CORPORATION Beneficiary: JOHN C. ROBERTS, AS TRUSTEE OF THE JOHN C. ROBERTS

TRUST DATED JUNE 4, 1998

Affects: The land and other property.

- a. If this deed of trust is to be eliminated in the policy or policies contemplated by this report/commitment, the company will require the following for review prior to the recordation of any documents or the issuance of any policy of title insurance:
 - i. Original note and deed of trust.
 - ii. Payoff demand statement signed by all present beneficiaries.
 - iii. Request for reconveyance or substitution of trustee and full reconveyance must be signed by all present beneficiaries and must be notarized by a First American approved notary.

Order Number: **0131-624446ala**Page Number: 5

b. If the payoff demand statement or the request for reconveyance is to be signed by a servicer, we will also require a full copy of the loan servicing agreement executed by all present beneficiaries.

- c. If any of the beneficial interest is presently held by trustees under a trust agreement, we will require a certification pursuant to Section 18100.5 of the California Probate Code in a form satisfactory to the Company.
- The effect of a deed dated December 20, 2017, executed by QUEST EQUITY, LLC, A NEVADA LIMITED LIABILITY COMPANY, as Grantor, to TRD 3 - BRACKENWOOD, LLC, A DELAWARE LIMITED LIABILITY COMPANY, as Grantee, recorded December 22, 2017, as INSTRUMENT NO. 2017-0080122 of Official Records.

The Company must obtain and review the following documents before considering vesting title in the named Grantee:

- A. An Uninsured Deed Declaration executed by the Grantor and notarized by a notary approved by the Company
- B. A confidential Statement of Information, completed by the Grantor

Once the Uninsured Deed Declaration and Statement of Information are received and reviewed, the Company may have additional requirements.

11. Lien for A WEED, OVERGROWTH, JUNK, TRASH AND/OR LIFE SAFETY HAZARD in favor of CITY OF VISALIA FIRE DEPARTMENT

Against: CONGLETON GEORGE & PATRICIA (TRS)

Amount: \$242.40,

Recorded: May 28, 2020 as INSTRUMENT NO. 2020-0029607 of Official

Records.

Affects: PARCEL 1

12. Lien for A WEED, OVERGROWTH, JUNK, TRASH AND/OR LIFE SAFETY HAZARD in favor of CITY OF VISALIA FIRE DEPARTMENT

Against: CONGLETON GEORGE & PATRICIA (TRS)

Amount: \$2,323.20,

Recorded: June 17, 2020 as INSTRUMENT NO. 2020-0034871 of Official

Records.

Affects: PARCEL 1

- 13. Any right, title or interest of the spouse (if any) of ANDREA LEE YOUNG AND KEVIN LEE.
- 14. Rights of the public in and to that portion of the Land lying within any Road, Street, Alley or Highway.
- 15. Water rights, claims or title to water, whether or not shown by the Public Records.
- 16. Any facts, rights, interests or claims which would be disclosed by a correct ALTA/NSPS survey.
- 17. Rights of parties in possession.

Prior to the issuance of any policy of title insurance, the Company will require:

Page Number: 6

18. A deed from the spouse (if any) of ANDREA LEE YOUNG AND KEVIN LEE be recorded in the public records, or the joinder of the spouse named herein on any conveyance, encumbrance or lease to be executed by said married person.

The deed should contain the following statement:

"It is the express intent of the grantor, being the spouse of the grantee, to convey all right, title and interest of the grantor, community or otherwise, in and to the herein described property to the grantee as his/her sole and separate property."

- 19. With respect to QUEST EQUITY LLC, a Nevada limited liability company:
 - a. A copy of its operating agreement and any amendments thereto;
 - b. If it is a California limited liability company, that a certified copy of its articles of organization (LLC-1) and any certificate of correction (LLC-11), certificate of amendment (LLC-2), or restatement of articles of organization (LLC-10) be recorded in the public records;
 - c. If it is a foreign limited liability company, that a certified copy of its application for registration (LLC-5) be recorded in the public records;
 - d. With respect to any deed, deed of trust, lease, subordination agreement or other document or instrument executed by such limited liability company and presented for recordation by the Company or upon which the Company is asked to rely, that such document or instrument be executed in accordance with one of the following, as appropriate:
 - (i) If the limited liability company properly operates through officers appointed or elected pursuant to the terms of a written operating agreement, such document must be executed by at least two duly elected or appointed officers, as follows: the chairman of the board, the president or any vice president, and any secretary, assistant secretary, the chief financial officer or any assistant treasurer; (ii) If the limited liability company properly operates through a manager or managers identified in the
 - (ii) If the limited liability company properly operates through a manager or managers identified in the articles of organization and/or duly elected pursuant to the terms of a written operating agreement, such document must be executed by at least two such managers or by one manager if the limited liability company properly operates with the existence of only one manager.
 - e. Other requirements which the Company may impose following its review of the material required herein and other information which the Company may require
- 20. With respect to TRD 3 BRACKENWOOD, LLC, a Delaware limited liability company:
 - a. A copy of its operating agreement and any amendments thereto;
 - b. If it is a California limited liability company, that a certified copy of its articles of organization (LLC-1) and any certificate of correction (LLC-11), certificate of amendment (LLC-2), or restatement of articles of organization (LLC-10) be recorded in the public records;
 - c. If it is a foreign limited liability company, that a certified copy of its application for registration (LLC-5) be recorded in the public records;
 - d. With respect to any deed, deed of trust, lease, subordination agreement or other document or instrument executed by such limited liability company and presented for recordation by the Company or upon which the Company is asked to rely, that such document or instrument be executed in accordance with one of the following, as appropriate:
 - (i) If the limited liability company properly operates through officers appointed or elected pursuant to the terms of a written operating agreement, such document must be executed by at least two duly elected or appointed officers, as follows: the chairman of the board, the president or any vice president, and any secretary, assistant secretary, the chief financial officer or any assistant treasurer; (ii) If the limited liability company properly operates through a manager or managers identified in the
 - (ii) If the limited liability company properly operates through a manager or managers identified in the articles of organization and/or duly elected pursuant to the terms of a written operating agreement, such document must be executed by at least two such managers or by one manager if the limited liability company properly operates with the existence of only one manager.
 - e. Other requirements which the Company may impose following its review of the material required herein and other information which the Company may require
- 21. An ALTA/NSPS survey of recent date which complies with the current minimum standard detail requirements for ALTA/NSPS land title surveys.

Page Number: 7

INFORMATIONAL NOTES

Note: The policy to be issued may contain an arbitration clause. When the Amount of Insurance is less than the certain dollar amount set forth in any applicable arbitration clause, all arbitrable matters shall be arbitrated at the option of either the Company or the Insured as the exclusive remedy of the parties. If you desire to review the terms of the policy, including any arbitration clause that may be included, contact the office that issued this Commitment or Report to obtain a sample of the policy jacket for the policy that is to be issued in connection with your transaction.

- 1. The property covered by this report is vacant land.
- 2. According to the public records, there has been no conveyance of the land within a period of twenty-four months prior to the date of this report, except as follows:

None

The map attached, if any, may or may not be a survey of the land depicted hereon. First American expressly disclaims any liability for loss or damage which may result from reliance on this map except to the extent coverage for such loss or damage is expressly provided by the terms and provisions of the title insurance policy, if any, to which this map is attached.

Page Number: 8

LEGAL DESCRIPTION

Real property in the City of Visalia, County of Tulare, State of California, described as follows:

PARCEL 1:

THAT PORTION OF THE SOUTHWEST QUARTER OF THE NORTHWEST QUARTER AND THE WEST HALF OF THE SOUTHWEST QUARTER OF SECTION 4, TOWNSHIP 19 SOUTH, RANGE 25 EAST, MOUNT DIABLO BASE AND MERIDIAN, IN THE CITY OF VISALIA, COUNTY OF TULARE, STATE OF CALIFORNIA, ACCORDING TO THE OFFICIAL PLAT THEREOF, MORE PARTICULARLY DESCRIBED AS FOLLOWS:

BEGINNING AT THE SOUTHWEST CORNER OF SAID SOUTHWEST QUARTER OF THE NORTHWEST QUARTER; THENCE NORTH 1° 02' 03" WEST, ALONG THE WEST LINE OF SAID SOUTHWEST QUARTER OF THE NORTHWEST QUARTER, 897.80 FEET TO A POINT IN THE SOUTH RIGHT-OF-WAY LINE OF "K" ROAD; THENCE NORTH 89° 32' 48" EAST, ALONG SAID RIGHT-OF-WAY LINE, 426.68 FEET TO AN ANGLE POINT IN SAID SOUTH RIGHT-OF-WAY LINE; THENCE CONTINUING ALONG SAID SOUTH RIGHT-OF-WAY LINE, SOUTH 73° 29' 58" EAST, 90.96 FEET; THENCE SOUTH 1° 02' 03" EAST, PARALLEL WITH SAID WEST LINE, 1,077.32 FEET; THENCE SOUTH 89° 33' 20" WEST, 520.79 FEET TO A POINT IN THE WEST LINE OF SAID WEST HALF OF THE SOUTHWEST QUARTER; THENCE NORTH 1° 01' 00" EAST, ALONG LAST SAID WEST LINE, 206.02 FEET TO THE POINT OF BEGINNING.

EXCEPTING THEREFROM ANY PORTION THERE OF LYING WITHIN THE BOUNDARIES OF THE FOLLOWING DESCRIBED TRACTS:

MADDOX @ CALDWELL, UNIT 3B, AS PER MAP RECORDED IN <u>BOOK 38, PAGE 35</u> OF MAPS, TULARE COUNTY RECORDS.

MADDOX @ CALDWELL 5, PHASE 1, AS PER MAP RECORDED IN <u>BOOK 40, PAGE 13</u> OF MAPS, TULARE COUNTY RECORDS.

MADDOX @ CALDWELL 5, PHASE 2, AS PER MAP RECORDED IN <u>BOOK 40, PAGE 18</u> OF MAPS, TULARE COUNTY RECORDS.

MADDOX @ CALDWELL 5, PHASE 3, AS PER MAP RECORDED IN <u>BOOK 40, PAGE 19</u> OF MAPS, TULARE COUNTY RECORDS.

MADDOX @ CALDWELL 5, PHASE 4, AS PER MAP RECORDED IN <u>BOOK 41, PAGE 63</u> OF MAPS, TULARE COUNTY RECORDS.

PARCEL 2:

THAT PORTION OF THE SOUTHWEST QUARTER OF THE NORTHWEST QUARTER AND THAT PORTION OF THE WEST HALF OF THE SOUTHWEST QUARTER, ALL IN SECTION 4, TOWNSHIP 19 SOUTH, RANGE 25 EAST, MOUNT DIABLO BASE AND MERIDIAN, IN THE COUNTY OF TULARE, STATE OF CALIFORNIA, MORE PARTICULARLY DESCRIBED AS FOLLOWS:

BEGINNING AT THE SOUTHWEST CORNER OF SAID SOUTHWEST QUARTER OF THE NORTHWEST QUARTER;

THENCE NORTH 1° 02' 03" WEST, ALONG THE WEST LINE OF SAID SOUTHWEST QUARTER OF THE NORTHWEST QUARTER 897.80 FEET TO A POINT IN THE SOUTH RIGHT-OF-WAY LINE OF "K" ROAD;

THENCE NORTH 89° 32' 48" EAST, ALONG SAID SOUTH RIGHT-OF-WAY LINE, 426.68 FEET TO AN

Page Number: 9

ANGLE POINT IN SAID SOUTH RIGHT-OF-WAY LINE;

THENCE, CONTINUING ALONG SAID SOUTH RIGHT-OF-WAY LINE, SOUTH 73° 29' 58" EAST, 906.48 FEET TO A POINT IN THE EAST LINE OF SAID SOUTHWEST QUARTER;

THENCE SOUTH 1° 19' 04" EAST ALONG SAID EAST LINE, 633.60 FEET TO THE SOUTHEAST CORNER OF SAID SOUTHWEST QUARTER OF THE NORTHWEST QUARTER; THENCE SOUTH 0° 43' 40" WEST ALONG THE EAST LINE OF SAID WEST HALF OF THE SOUTHWEST QUARTER, 206.02 FEET;

THENCE SOUTH 89° 33' 20" WEST, 1284.20 FEET TO A POINT IN THE WEST LINE OF SAID WEST HALF OF THE SOUTHWEST QUARTER; THENCE NORTH 1° 01' 00" EAST, ALONG SAID WEST LINE, 206.02 FEET TO THE POINT OF BEGINNING.

EXCEPTING THEREFROM THAT PORTION OF THE SOUTHWEST QUARTER OF THE NORTHWEST QUARTER AND A PORTION OF THE WEST HALF OF THE SOUTHWEST QUARTER, ALL IN SECTION 4, TOWNSHIP 19 SOUTH, RANGE 25 EAST, MOUNT DIABLO BASE AND MERIDIAN IN THE COUNTY OF TULARE, STATE OF CALIFORNIA, MORE PARTICULARLY DESCRIBED AS FOLLOWS:

BEGINNING AT THE SOUTHWEST CORNER OF SAID SOUTHWEST QUARTER OF THE NORTHWEST QUARTER; THENCE NORTH 1° 02' 03" WEST ALONG THE WEST LINE OF SAID SOUTHWEST QUARTER OF THE NORTHWEST QUARTER 897.80 FEET TO A POINT IN THE SOUTH RIGHT-OF-WAY LINE OF "K" ROAD;

THENCE NORTH 89° 32' 48" EAST, ALONG SAID SOUTH RIGHT-OF-WAY LINE, 426.68 FEET TO AN ANGLE POINT IN SAID SOUTH RIGHT-OF-WAY LINE;

THENCE, CONTINUING ALONG SAID SOUTH RIGHT-OF-WAY LINE, SOUTH 73° 29' 58" EAST, 90.96 FEET; THENCE SOUTH 1° 02' 03" EAST, PARALLEL WITH SAID WEST LINE, 1077.32 FEET; THENCE SOUTH 89° 33' 20" WEST, 520.79 FEET TO A POINT IN THE WEST LINE OF SAID WEST HALF OF THE SOUTHWEST QUARTER; THENCE NORTH 1° 01' 00" EAST, ALONG SAID WEST LINE, 206.02 FEET TO THE POINT OF BEGINNING.

EXCEPTING THEREFROM ANY PORTION THEREOF LYING WITHIN THE BOUNDARIES OF THE FOLLOWING DESCRIBED TRACTS:

MADDOX @ CALDWELL, UNIT 3B, AS PER MAP RECORDED IN <u>BOOK 38, PAGE 35</u> OF MAPS, TULARE COUNTY RECORDS.

MADDOX @ CALDWELL 5, PHASE 1, AS PER MAP RECORDED IN <u>BOOK 40, PAGE 13</u> OF MAPS, TULARE COUNTY RECORDS,

MADDOX @ CALDWELL 5, PHASE 2, AS PER MAP RECORDED IN <u>BOOK 40, PAGE 18</u> OF MAPS, TULARE COUNTY RECORDS,

MADDOX @ CALDWELL 5, PHASE 3, AS PER MAP RECORDED IN <u>BOOK 40, PAGE 19</u> OF MAPS, TULARE COUNTY RECORDS,

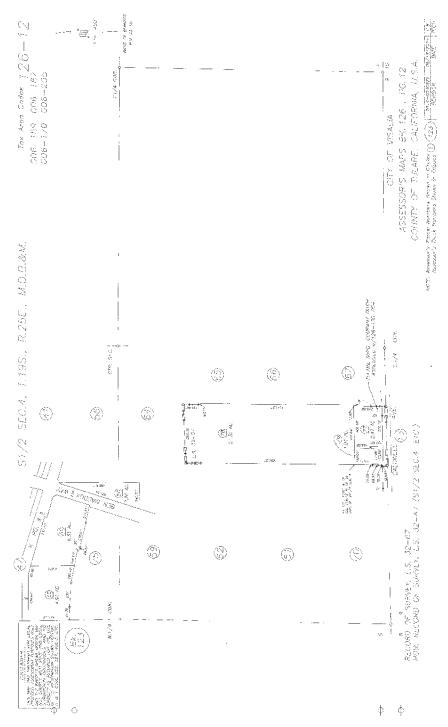
MADDOX @ CALDWELL 5, PHASE 4, AS PER MAP RECORDED IN <u>BOOK 41, PAGE 63</u> OF MAPS, TULARE COUNTY RECORDS.

ALSO EXCEPTING THEREFROM, ALL THAT PORTION LYING WITHIN K ROAD AND BEN MADDOX WAY.

ALSO EXCEPTING THEREFROM, ALL THAT PORTION LYING EASTERLY OF THE WESTERLY LINE OF BEN MADDOX WAY.

Order Number: **0131-624446ala** Page Number: 10

APNS: 126-120-065-000 (PARCEL 1) and 126-120-066-000 (PARCEL 2)



01/03/2019

Page Number: 12

NOTICE

Section 12413.1 of the California Insurance Code, effective January 1, 1990, requires that any title insurance company, underwritten title company, or controlled escrow company handling funds in an escrow or sub-escrow capacity, wait a specified number of days after depositing funds, before recording any documents in connection with the transaction or disbursing funds. This statute allows for funds deposited by wire transfer to be disbursed the same day as deposit. In the case of cashier's checks or certified checks, funds may be disbursed the next day after deposit. In order to avoid unnecessary delays of three to seven days, or more, please use wire transfer, cashier's checks, or certified checks whenever possible.

Page Number: 13

EXHIBIT A LIST OF PRINTED EXCEPTIONS AND EXCLUSIONS (BY POLICY TYPE)

CLTA STANDARD COVERAGE POLICY - 1990

EXCLUSIONS FROM COVERAGE

The following matters are expressly excluded from the coverage of this policy and the Company will not pay loss or damage, costs, attorneys' fees or expenses which arise by reason of:

- 1. (a) Any law, ordinance or governmental regulation (including but not limited to building or zoning laws, ordinances, or regulations) restricting, regulating, prohibiting or relating (i) the occupancy, use, or enjoyment of the land; (ii) the character, dimensions or location of any improvement now or hereafter erected on the land; (iii) a separation in ownership or a change in the dimensions or area of the land or any parcel of which the land is or was a part; or (iv) environmental protection, or the effect of any violation of these laws, ordinances or governmental regulations, except to the extent that a notice of the enforcement thereof or a notice of a defect, lien, or encumbrance resulting from a violation or alleged violation affecting the land has been recorded in the public records at Date of Policy.
 - (b) Any governmental police power not excluded by (a) above, except to the extent that a notice of the exercise thereof or notice of a defect, lien or encumbrance resulting from a violation or alleged violation affecting the land has been recorded in the public records at Date of Policy.
- 2. Rights of eminent domain unless notice of the exercise thereof has been recorded in the public records at Date of Policy, but not excluding from coverage any taking which has occurred prior to Date of Policy which would be binding on the rights of a purchaser for value without knowledge.
- 3. Defects, liens, encumbrances, adverse claims or other matters:
 - (a) whether or not recorded in the public records at Date of Policy, but created, suffered, assumed or agreed to by the insured claimant:
 - (b) not known to the Company, not recorded in the public records at Date of Policy, but known to the insured claimant and not disclosed in writing to the Company by the insured claimant prior to the date the insured claimant became an insured under this policy;
 - (c) resulting in no loss or damage to the insured claimant;
 - (d) attaching or created subsequent to Date of Policy; or
 - (e) resulting in loss or damage which would not have been sustained if the insured claimant had paid value for the insured mortgage or for the estate or interest insured by this policy.
- 4. Unenforceability of the lien of the insured mortgage because of the inability or failure of the insured at Date of Policy, or the inability or failure of any subsequent owner of the indebtedness, to comply with the applicable doing business laws of the state in which the land is situated.
- 5. Invalidity or unenforceability of the lien of the insured mortgage, or claim thereof, which arises out of the transaction evidenced by the insured mortgage and is based upon usury or any consumer credit protection or truth in lending law.
- 6. Any claim, which arises out of the transaction vesting in the insured the estate of interest insured by this policy or the transaction creating the interest of the insured lender, by reason of the operation of federal bankruptcy, state insolvency or similar creditors' rights laws.

EXCEPTIONS FROM COVERAGE - SCHEDULE B, PART I

This policy does not insure against loss or damage (and the Company will not pay costs, attorneys' fees or expenses) which arise by reason of:

- 1. Taxes or assessments which are not shown as existing liens by the records of any taxing authority that levies taxes or assessments on real property or by the public records.
 - Proceedings by a public agency which may result in taxes or assessments, or notices of such proceedings, whether or not shown by the records of such agency or by the public, records.
- 2. Any facts, rights, interests, or claims which are not shown by the public records but which could be ascertained by an inspection of the land or which may be asserted by persons in possession thereof.
- 3. Easements, liens or encumbrances, or claims thereof, not shown by the public records.
- 4. Discrepancies, conflicts in boundary lines, shortage in area, encroachments, or any other facts which a correct survey would disclose, and which are not shown by the public records.
- 5. (a) Unpatented mining claims; (b) reservations or exceptions in patents or in Acts authorizing the issuance thereof; (c) water rights, claims or title to water, whether or not the matters excepted under (a), (b) or (c) are shown by the public records.
- 6. Any lien or right to a lien for services, labor or material unless such lien is shown by the public records at Date of Policy.

CLTA/ALTA HOMEOWNER'S POLICY OF TITLE INSURANCE (12-02-13)

EXCLUSIONS

In addition to the Exceptions in Schedule B, You are not insured against loss, costs, attorneys' fees, and expenses resulting from:

- 1. Governmental police power, and the existence or violation of those portions of any law or government regulation concerning:
 - a. building;
 - b. zoning;
 - c. land use;

Page Number: 14

- d. improvements on the Land;
- e. land division; and
- f. environmental protection.

This Exclusion does not limit the coverage described in Covered Risk 8.a., 14, 15, 16, 18, 19, 20, 23 or 27.

- 2. The failure of Your existing structures, or any part of them, to be constructed in accordance with applicable building codes. This Exclusion does not limit the coverage described in Covered Risk 14 or 15.
- 3. The right to take the Land by condemning it. This Exclusion does not limit the coverage described in Covered Risk 17.
- 4. Risks:
 - a. that are created, allowed, or agreed to by You, whether or not they are recorded in the Public Records;
 - b. that are Known to You at the Policy Date, but not to Us, unless they are recorded in the Public Records at the Policy Date;
 - c. that result in no loss to You; or
 - d. that first occur after the Policy Date this does not limit the coverage described in Covered Risk 7, 8.e., 25, 26, 27 or 28.
- 5. Failure to pay value for Your Title.
- Lack of a right:
 - a. to any land outside the area specifically described and referred to in paragraph 3 of Schedule A; and
 - b. in streets, alleys, or waterways that touch the Land.
 - This Exclusion does not limit the coverage described in Covered Risk 11 or 21.
- 7. The transfer of the Title to You is invalid as a preferential transfer or as a fraudulent transfer or conveyance under federal bankruptcy, state insolvency, or similar creditors' rights laws.
- 8. Contamination, explosion, fire, flooding, vibration, fracturing, earthquake, or subsidence.
- 9. Negligence by a person or an Entity exercising a right to extract or develop minerals, water, or any other substances.

LIMITATIONS ON COVERED RISKS

Your insurance for the following Covered Risks is limited on the Owner's Coverage Statement as follows: For Covered Risk 16, 18, 19, and 21 Your Deductible Amount and Our Maximum Dollar Limit of Liability shown in Schedule A. The deductible amounts and maximum dollar limits shown on Schedule A are as follows:

	Your Deductible Amount	Our Maximum Dollar Limit of Liability
Covered Risk 16:	1% of Policy Amount Shown in Schedule A or \$2,500 (whichever is less)	\$10,000
Covered Risk 18:	1% of Policy Amount Shown in Schedule A or \$5,000 (whichever is less)	\$25,000
Covered Risk 19:	1% of Policy Amount Shown in Schedule A or \$5,000 (whichever is less)	\$25,000
Covered Risk 21:	1% of Policy Amount Shown in Schedule A or \$2,500 (whichever is less)	\$5,000

2006 ALTA LOAN POLICY (06-17-06)

EXCLUSIONS FROM COVERAGE

The following matters are expressly excluded from the coverage of this policy, and the Company will not pay loss or damage, costs, attorneys' fees, or expenses that arise by reason of:

- (a) Any law, ordinance, permit, or governmental regulation (including those relating to building and zoning) restricting, regulating, prohibiting, or relating to
 - (i) the occupancy, use, or enjoyment of the Land;
 - (ii) the character, dimensions, or location of any improvement erected on the Land;
 - (iii) the subdivision of land; or
 - (iv) environmental protection;

or the effect of any violation of these laws, ordinances, or governmental regulations. This Exclusion 1(a) does not modify or limit the coverage provided under Covered Risk 5.

- (b) Any governmental police power. This Exclusion 1(b) does not modify or limit the coverage provided under Covered Risk 6.
- 2. Rights of eminent domain. This Exclusion does not modify or limit the coverage provided under Covered Risk 7 or 8.
- 3. Defects, liens, encumbrances, adverse claims, or other matters
 - (a) created, suffered, assumed, or agreed to by the Insured Claimant;
 - (b) not Known to the Company, not recorded in the Public Records at Date of Policy, but Known to the Insured Claimant and not disclosed in writing to the Company by the Insured Claimant prior to the date the Insured Claimant became an Insured under this policy;

Page Number: 15

- (c) resulting in no loss or damage to the Insured Claimant;
- (d) attaching or created subsequent to Date of Policy (however, this does not modify or limit the coverage provided under Covered Risk 11, 13, or 14); or
- (e) resulting in loss or damage that would not have been sustained if the Insured Claimant had paid value for the Insured Mortgage.
- 4. Unenforceability of the lien of the Insured Mortgage because of the inability or failure of an Insured to comply with applicable doing-business laws of the state where the Land is situated.
- 5. Invalidity or unenforceability in whole or in part of the lien of the Insured Mortgage that arises out of the transaction evidenced by the Insured Mortgage and is based upon usury or any consumer credit protection or truth-in-lending law.
- 6. Any claim, by reason of the operation of federal bankruptcy, state insolvency, or similar creditors' rights laws, that the transaction creating the lien of the Insured Mortgage, is
 - (a) a fraudulent conveyance or fraudulent transfer, or
 - (b) a preferential transfer for any reason not stated in Covered Risk 13(b) of this policy.
- 7. Any lien on the Title for real estate taxes or assessments imposed by governmental authority and created or attaching between Date of Policy and the date of recording of the Insured Mortgage in the Public Records. This Exclusion does not modify or limit the coverage provided under Covered Risk 11(b).

The above policy form may be issued to afford either Standard Coverage or Extended Coverage. In addition to the above Exclusions from Coverage, the Exceptions from Coverage in a Standard Coverage policy will also include the following Exceptions from Coverage:

EXCEPTIONS FROM COVERAGE

[Except as provided in Schedule B - Part II,[t[or T]his policy does not insure against loss or damage, and the Company will not pay costs, attorneys' fees or expenses, that arise by reason of:

[PART I

[The above policy form may be issued to afford either Standard Coverage or Extended Coverage. In addition to the above Exclusions from Coverage, the Exceptions from Coverage in a Standard Coverage policy will also include the following Exceptions from Coverage:

- 1. (a) Taxes or assessments that are not shown as existing liens by the records of any taxing authority that levies taxes or assessments on real property or by the Public Records; (b) proceedings by a public agency that may result in taxes or assessments, or notices of such proceedings, whether or not shown by the records of such agency or by the Public Records.
- 2. Any facts, rights, interests, or claims that are not shown by the Public Records but that could be ascertained by an inspection of the Land or that may be asserted by persons in possession of the Land.
- 3. Easements, liens or encumbrances, or claims thereof, not shown by the Public Records.
- 4. Any encroachment, encumbrance, violation, variation, or adverse circumstance affecting the Title that would be disclosed by an accurate and complete land survey of the Land and not shown by the Public Records.
- 5. (a) Unpatented mining claims; (b) reservations or exceptions in patents or in Acts authorizing the issuance thereof; (c) water rights, claims or title to water, whether or not the matters excepted under (a), (b), or (c) are shown by the Public Records.
- 6. Any lien or right to a lien for services, labor or material unless such lien is shown by the Public Records at Date of Policy.

PART II

In addition to the matters set forth in Part I of this Schedule, the Title is subject to the following matters, and the Company insures against loss or damage sustained in the event that they are not subordinate to the lien of the Insured Mortgage:]

2006 ALTA OWNER'S POLICY (06-17-06)

EXCLUSIONS FROM COVERAGE

The following matters are expressly excluded from the coverage of this policy, and the Company will not pay loss or damage, costs, attorneys' fees, or expenses that arise by reason of:

- 1. (a) Any law, ordinance, permit, or governmental regulation (including those relating to building and zoning) restricting, regulating, prohibiting, or relating to
 - (i) the occupancy, use, or enjoyment of the Land;
 - (ii) the character, dimensions, or location of any improvement erected on the Land;
 - (iii) the subdivision of land; or
 - (iv) environmental protection;

or the effect of any violation of these laws, ordinances, or governmental regulations. This Exclusion 1(a) does not modify or limit the coverage provided under Covered Risk 5.

- (b) Any governmental police power. This Exclusion 1(b) does not modify or limit the coverage provided under Covered Risk 6.
- 2. Rights of eminent domain. This Exclusion does not modify or limit the coverage provided under Covered Risk 7 or 8.
- 3. Defects, liens, encumbrances, adverse claims, or other matters
 - (a) created, suffered, assumed, or agreed to by the Insured Claimant;
 - (b) not Known to the Company, not recorded in the Public Records at Date of Policy, but Known to the Insured Claimant and not disclosed in writing to the Company by the Insured Claimant prior to the date the Insured Claimant became an Insured under this policy;

Page Number: 16

- (c) resulting in no loss or damage to the Insured Claimant;
- (d) attaching or created subsequent to Date of Policy (however, this does not modify or limit the coverage provided under Covered Risk 9 or 10): or
- (e) resulting in loss or damage that would not have been sustained if the Insured Claimant had paid value for the Title.
- 4. Any claim, by reason of the operation of federal bankruptcy, state insolvency, or similar creditors' rights laws, that the transaction vesting the Title as shown in Schedule A, is
 - (a) a fraudulent conveyance or fraudulent transfer, or
 - (b) a preferential transfer for any reason not stated in Covered Risk 9 of this policy.
- 5. Any lien on the Title for real estate taxes or assessments imposed by governmental authority and created or attaching between Date of Policy and the date of recording of the deed or other instrument of transfer in the Public Records that vests Title as shown in Schedule A.

The above policy form may be issued to afford either Standard Coverage or Extended Coverage. In addition to the above Exclusions from Coverage, the Exceptions from Coverage in a Standard Coverage policy will also include the following Exceptions from Coverage:

EXCEPTIONS FROM COVERAGE

This policy does not insure against loss or damage, and the Company will not pay costs, attorneys' fees or expenses, that arise by reason of: [The above policy form may be issued to afford either Standard Coverage or Extended Coverage. In addition to the above Exclusions from Coverage, the Exceptions from Coverage in a Standard Coverage policy will also include the following Exceptions from Coverage:

- 1. (a) Taxes or assessments that are not shown as existing liens by the records of any taxing authority that levies taxes or assessments on real property or by the Public Records; (b) proceedings by a public agency that may result in taxes or assessments, or notices of such proceedings, whether or not shown by the records of such agency or by the Public Records.
- 2. Any facts, rights, interests, or claims that are not shown by the Public Records but that could be ascertained by an inspection of the Land or that may be asserted by persons in possession of the Land.
- 3. Easements, liens or encumbrances, or claims thereof, not shown by the Public Records.
- 4. Any encroachment, encumbrance, violation, variation, or adverse circumstance affecting the Title that would be disclosed by an accurate and complete land survey of the Land and not shown by the Public Records.
- 5. (a) Unpatented mining claims; (b) reservations or exceptions in patents or in Acts authorizing the issuance thereof; (c) water rights, claims or title to water, whether or not the matters excepted under (a), (b), or (c) are shown by the Public Records.
- 6. Any lien or right to a lien for services, labor or material unless such lien is shown by the Public Records at Date of Policy.
- 7. [Variable exceptions such as taxes, easements, CC&R's, etc. shown here.]

ALTA EXPANDED COVERAGE RESIDENTIAL LOAN POLICY (07-26-10)

EXCLUSIONS FROM COVERAGE

The following matters are expressly excluded from the coverage of this policy, and the Company will not pay loss or damage, costs, attorneys' fees, or expenses that arise by reason of:

- (a) Any law, ordinance, permit, or governmental regulation (including those relating to building and zoning) restricting, regulating, prohibiting, or relating to
 - (i) the occupancy, use, or enjoyment of the Land;
 - (ii) the character, dimensions, or location of any improvement erected on the Land;
 - (iii) the subdivision of land; or
 - (iv) environmental protection;

or the effect of any violation of these laws, ordinances, or governmental regulations. This Exclusion 1(a) does not modify or limit the coverage provided under Covered Risk 5, 6, 13(c), 13(d), 14 or 16.

- (b) Any governmental police power. This Exclusion 1(b) does not modify or limit the coverage provided under Covered Risk 5, 6, 13(c), 13(d), 14 or 16.
- 2. Rights of eminent domain. This Exclusion does not modify or limit the coverage provided under Covered Risk 7 or 8.
- 3. Defects, liens, encumbrances, adverse claims, or other matters
 - (a) created, suffered, assumed, or agreed to by the Insured Claimant;
 - (b) not Known to the Company, not recorded in the Public Records at Date of Policy, but Known to the Insured Claimant and not disclosed in writing to the Company by the Insured Claimant prior to the date the Insured Claimant became an Insured under this policy;
 - (c) resulting in no loss or damage to the Insured Claimant;
 - (d) attaching or created subsequent to Date of Policy (however, this does not modify or limit the coverage provided under Covered Risk 11, 16, 17, 18, 19, 20, 21, 22, 23, 24, 27 or 28); or
 - (e) resulting in loss or damage that would not have been sustained if the Insured Claimant had paid value for the Insured Mortgage.
- 4. Unenforceability of the lien of the Insured Mortgage because of the inability or failure of an Insured to comply with applicable doing-business laws of the state where the Land is situated.
- 5. Invalidity or unenforceability in whole or in part of the lien of the Insured Mortgage that arises out of the transaction evidenced by the Insured Mortgage and is based upon usury or any consumer credit protection or truth-in-lending law. This Exclusion does not modify or limit the coverage provided in Covered Risk 26.
- 6. Any claim of invalidity, unenforceability or lack of priority of the lien of the Insured Mortgage as to Advances or modifications made after the

Page Number: 17

Insured has Knowledge that the vestee shown in Schedule A is no longer the owner of the estate or interest covered by this policy. This Exclusion does not modify or limit the coverage provided in Covered Risk 11.

- 7. Any lien on the Title for real estate taxes or assessments imposed by governmental authority and created or attaching subsequent to Date of Policy. This Exclusion does not modify or limit the coverage provided in Covered Risk 11(b) or 25.
- 8. The failure of the residential structure, or any portion of it, to have been constructed before, on or after Date of Policy in accordance with applicable building codes. This Exclusion does not modify or limit the coverage provided in Covered Risk 5 or 6.
- 9. Any claim, by reason of the operation of federal bankruptcy, state insolvency, or similar creditors' rights laws, that the transaction creating the lien of the Insured Mortgage, is
 - (a) a fraudulent conveyance or fraudulent transfer, or
 - (b) a preferential transfer for any reason not stated in Covered Risk 27(b) of this policy.
- 10. Contamination, explosion, fire, flooding, vibration, fracturing, earthquake, or subsidence.
- 11 Negligence by a person or an Entity exercising a right to extract or develop minerals, water, or any other substances.



Privacy Notice

Effective: October 1, 2019

Notice Last Updated: January 1, 2021

This Privacy Notice describes how First American Financial Corporation and its subsidiaries and affiliates (together referred to as "First American," "we," "us," or "our") collect, use, store, and share your information. This Privacy Notice applies to information we receive from you offline only, as well as from third parties, when you interact with us and/or use and access our services and products ("Products"). For more information about our privacy practices, including our online practices, please visit https://www.firstam.com/privacy-policy/. The practices described in this Privacy Notice are subject to applicable laws in the places in which we operate.

<u>What Type Of Information Do We Collect About You?</u> We collect a variety of categories of information about you. To learn more about the categories of information we collect, please visit https://www.firstam.com/privacy-policy/.

How Do We Collect Your Information? We collect your information: (1) directly from you; (2) automatically when you interact with us; and (3) from third parties, including business parties and affiliates.

How Do We Use Your Information? We may use your information in a variety of ways, including but not limited to providing the services you have requested, fulfilling your transactions, comply with relevant laws and our policies, and handling a claim. To learn more about how we may use your information, please visit https://www.firstam.com/privacy-policy/.

How Do We Share Your Information? We do not sell your personal information. We only share your information, including to subsidiaries, affiliates, and to unaffiliated third parties: (1) with your consent; (2) in a business transfer; (3) to service providers; and (4) for legal process and protection. To learn more about how we share your information, please visit https://www.firstam.com/privacy-policy/.

How Do We Store and Protect Your Information? The security of your information is important to us. That is why we take commercially reasonable steps to make sure your information is protected. We use our best efforts to maintain commercially reasonable technical, organizational, and physical safeguards, consistent with applicable law, to protect your information.

How Long Do We Keep Your Information? We keep your information for as long as necessary in accordance with the purpose for which it was collected, our business needs, and our legal and regulatory obligations.

Your Choices We provide you the ability to exercise certain controls and choices regarding our collection, use, storage, and sharing of your information. You can learn more about your choices by visiting https://www.firstam.com/privacy-policy/.

International Jurisdictions: Our Products are offered in the United States of America (US), and are subject to US federal, state, and local law. If you are accessing the Products from another country, please be advised that you may be transferring your information to us in the US, and you consent to that transfer and use of your information in accordance with this Privacy Notice. You also agree to abide by the applicable laws of applicable US federal, state, and local laws concerning your use of the Products, and your agreements with us.

We may change this Privacy Notice from time to time. Any and all changes to this Privacy Notice will be reflected on this page, and where appropriate provided in person or by another electronic method. YOUR CONTINUED USE, ACCESS, OR INTERACTION WITH OUR PRODUCTS OR YOUR CONTINUED COMMUNICATIONS WITH US AFTER THIS NOTICE HAS BEEN PROVIDED TO YOU WILL REPRESENT THAT YOU HAVE READ AND UNDERSTOOD THIS PRIVACY NOTICE.

Contact Us dataprivacy@firstam.com or toll free at 1-866-718-0097.

Form 10-PRIVACY20 (12-18-20)	Page 1 of 2	Privacy Notice (2020 First American Financial Corporation)
		English



For California Residents

If you are a California resident, you may have certain rights under California law, including but not limited to the California Consumer Privacy Act of 2018 ("CCPA"). All phrases used in this section shall have the same meaning as those phrases are used under California law, including the CCPA.

Right to Know. You have a right to request that we disclose the following information to you: (1) the categories of **personal information** we have collected about or from you; (2) the categories of sources from which the **personal information** was collected; (3) the business or commercial purpose for such collection and/or disclosure; (4) the categories of third parties with whom we have shared your **personal information**; and (5) the specific pieces of your **personal information** we have collected. To submit a verified request for this information, go to our online privacy policy at www.firstam.com/privacy-policy to submit your request or call toll-free at 1-866-718-0097. You may also designate an authorized agent to submit a request on your behalf by going to our online privacy policy at www.firstam.com/privacy-policy to submit your request or by calling toll-free at 1-866-718-0097.

<u>Right of Deletion</u>. You also have a right to request that we delete the **personal information** we have collected from and about you. This right is subject to certain exceptions available under the CCPA and other applicable law. To submit a verified request for deletion, go to our online privacy policy at www.firstam.com/privacy-policy to submit your request or call toll-free at 1-866-718-0097. You may also designate an authorized agent to submit a request on your behalf by going to our online privacy policy at www.firstam.com/privacy-policy to submit your request or by calling toll-free at 1-866-718-0097.

<u>Verification Process</u>. For either a request to know or delete, we will verify your identity before responding to your request. To verify your identity, we will generally match the identifying information provided in your request with the information we have on file about you. Depending on the sensitivity of the information requested, we may also utilize more stringent verification methods to verify your identity, including but not limited to requesting additional information from you and/or requiring you to sign a declaration under penalty of perjury.


Notice of Sale. We do not sell California resident information, nor have we sold California resident information in the past 12 months. We have no actual knowledge of selling the information of minors under the age of 16.

<u>Right of Non-Discrimination</u>. You have a right to exercise your rights under California law, including under the CCPA, without suffering discrimination. Accordingly, First American will not discriminate against you in any way if you choose to exercise your rights under the CCPA.

Notice of Collection. To learn more about the categories of personal information we have collected about California residents over the last 12 months, please see "What Information Do We Collect About You" in https://www.firstam.com/privacy-policy. To learn about the sources from which we have collected that information, the business and commercial purpose for its collection, and the categories of third parties with whom we have shared that information, please see "How Do We Collect Your Information", "How Do We Use Your Information", and "How Do We Share Your Information" in https://www.firstam.com/privacy-policy.

Notice of Sale. We have not sold the **personal information** of California residents in the past 12 months.

Notice of Disclosure. To learn more about the categories of **personal information** we may have disclosed about California residents in the past 12 months, please see "How Do We Use Your Information" and "How Do We Share Your Information" in https://www.firstam.com/privacy-policy.



3	SITE PLAN MINIMUM REQUIREMENTS
	Plan(s) must be clear, legible, and on a sheet size appropriate to easily convey all necessary project information. Suggested minimum
NTS	sheet size for site plans is 11"x17" (Excludes tentative parcel and final maps)
SITE PLAN REQUIREMENTS	Site plan shall provide for and indicate all of the following: - North arrow - Existing & proposed structures - Loading/unloading areas - All existing & proposed site features - Adjacent street names - Accessible path of travel from right of way - Site dimensions, including building - Refuse enclosures & containers - Accessible path of travel from ADA stall - Existing and proposed fencing at site - Valley oak trees (show drip line) - Location and width of drive approaches to site - Public improvements (curbs, sidewalks, - Existing & proposed landscaping utility poles, hydrants, street lights, etc.) - Parking stalls (include ADA) - Tentative maps shall adhere to requirements of Visalia Municipal Code Section 16
	Applicant Information (Final comments will be mailed to the name and address provided below)
REQUIRED SIGNATURE	Name: Vensi A. Barrera Ventura Address: 1839 W. Connelly Ave City, State, Zip Visalia, Ca 93091 Phone: 719 217 0758 Email: Signature of Owner or Authorized Agent* Signature of Owner or Authorized Agent* Authorized Agent* Signature of Owner or Authorized Agent* Authorized Agent* Date
· E	* If signed by an authorized agent , the "Agency Authorization" information below must be completed for this application to be considered acceptable.
	AGENCY AUTHORIZATION OWNER: See attached Agency Authorization Form of declare as follows; I am the owner of certain real property bearing assessor's parcel number (APN): Notarial Acknowledgement.
FORM	AGENT: I designate to act as my duly authorized agent for all purposes necessary to file an application for, and obtain a permit to relative to the property mentioned herein.
AGENCY AUTHORIZATION FORM	I declare under penalty of perjury the foregoing is true and correct. Executed this day of
AGENCY	OWNER Signatures AGENT
	Signature of Owner Signature of Agent
100	Owner Mailing Address Agent Mailing Address
	Owner Phone Number Agent Phone Number
	Page 2 of 2

- Additional information and assistance in filling out this application can be found at the City of Visalia website (www.visalia.city) or by calling (559) 713-4440-



This application MUST be filled out in its entirety and submitted with an acceptable site plan (see site plan minimum requirement details below). Failure to provide all requested information may result in rejection of your application and exclusion from the Site Plan Review agenda.

- Site Plan Review meetings are held on Wednesdays at 9am at City Hall East - 315 E Acequ	uia Ave - Applicant(s) or Representative(s) must be present -	
- Application submittal deadline is 4pm on Thursdays to be schedul	ed for the next available meeting -	
Project/Business Name: Iggueria Harmanos Barrera Project Description: OUTSIDE TACO CART FOOD	Date: 3/20/2021	
Site Plan Review Resubmittal: Yes O No O If Resubmittal, Previous Site Plan Review Number: Property Owner: Dhaliwal Balwant Singh Applicant(s) Name: Vensi A Barrera Ventura		
Assessor Parcel Number: 090 - 132 - 023		
Parcel Size (Acreage or Square Feet): Building or Su	ite Square Footage:	
Are There Any Proposed Building Modifications: Yes No S Estimated Cost of Modifications to Building:	THIS AREA FOR CITY STAFF USE ONLY Date Received: 03/26/2021	
Describe All Proposed Building Modifications:	SPR Agenda: <u>04/07/2021</u> Item No Zone: <u>C-MU</u> SPR No. <u>21-053</u>	
	Historic District: Yes No X Flood Zone: X AE X/AE	
A SEPARATE, DETAILED OPERATIONAL STATEMENT IS HIGHLY RE	COMMENDED FOR ALL SUBMITTALS	
Proposed Hours of Operation: 2:00 pm - 9:00 pm Days of Week In Operation (Circle):	posed	
Please Identify Any Unique or Specific Traffic Patterns That Will Require Accommodations (Provide Separate Attachment if Necessary): Parking Stalls And Accommodations of the Separate Attachment if Necessary): Parking Stalls And Commodations of the Separate Attachment if Necessary): Parking Stalls And Security Separate Attachment if Necessary): None	AVALLABLE FOR	
Page 1 of 2 - Application continues on back	k of this name	

ACKNOWLEDGMENT

A notary public or other officer completing this certificate verifies only the identity of the individual who signed the document to which this certificate is attached, and not the truthfulness, accuracy, or validity of that document.

validity of that document.
State of California County of)
On february 19,2021 before me, Brysa Cromoz, Wtanarublic (insert name and title of the officer)
personally appeared Balwart Singh Dhaliwal, who proved to me on the basis of satisfactory evidence to be the person(s) whose name(s) is/are subscribed to the within instrument and acknowledged to me that he/she/they executed the same in his/her/their authorized capacity(ies), and that by his/her/their signature(s) on the instrument the person(s), or the entity upon behalf of which the person(s) acted, executed the instrument.
I certify under PENALTY OF PERJURY under the laws of the State of California that the foregoing paragraph is true and correct.

WITNESS my hand and official seal.

Signature


(Seal)


BRISSA GOMEZ
Notary Public - California
Tulare County
Commission # 2343751
My Comm. Expires Jan 27, 2025


AGENCY AUTHORIZATION

OWNER:		
1, Bal	Wount To hay live a	, declare as follows:
I am the ow	ner of certain real property bearin	g assessor's parcel number (APN):
AGENT:	1	
I designate	lensi A Barrera Vent (Agent's Name) (Please type or	wa, to act as my duly authorized
agent for all	1 CUP Permit	olication for, and obtain a permit to
relative to the	(Action South	gnt)
I declare und	ler penalty of perjury the foregoing	g is true and correct.
Executed this	s 19th day of <u>Fe</u>	buary , 20 21.
	OWNER	AGENT
By (Signa	ture of Owner)	(Signature of Agent)
1500 n	. Mouston Ave. r Mailing Address)	(Agent Mailing Address)
Visalia	,	Visalia (A. 93291
	32.3893	(719) 217- 0758
	r Telephone)	(Agent Telephone)
APPROVED: CITY OF VISA	ALIA	BRISSA GOMEZ Notary Public - California Tulare County Commission # 2343751
Ву:	0	Date:
	(Signature)	accordedqueent
NOTE:	OWNER'S SIGNATURE MUST signature(s) by Notary Public.	BE NOTARIZED. Attach acknowledgment of
4		E-WORDDATA-FORMS-Agency Authorization Local Planslic














- Additional information and assistance in filling out this application can be found at the City of Visalia website (www.visalia.city) or by calling (559) 713-4440-



This application MUST be filled out in its entirety and submitted with an acceptable site plan (see site plan minimum requirement details below). Failure to provide all requested information may result in rejection of your application and exclusion from the Site Plan Review agenda.

Site Plan Review meetings are held on Wednesdays at 9am at City Hall East - 315 E Acequia Ave - Applicant(s) or Representative(s) must be present -- Application submittal deadline is 4pm on Thursdays to be scheduled for the next available meeting -Project/Business Name: Project Description: PROJECT INFORMATION Site Plan Review Resubmittal: If Resubmittal, Previous Site Plan Review Number: Property Owner: Applicant(s) Name: Project Address/Location: 006 Assessor Parcel Number: 097 075 Parcel Size (Acreage or Square Feet): Building or Suite Square Footage: Are There Any Proposed Building Modifications: --- THIS AREA FOR CITY STAFF USE ONLY ---Yes () No 🚫 Estimated Cost of Modifications to Building: Date Received: 03/29/2021 Describe All Proposed Building Modifications: SPR Agenda: 04/07/2021 Item No. 21-054 Zone: C-S SPR No. Historic District: Yes () No (X) Flood Zone: AE(X)X/AE -- A SEPARATE, DETAILED OPERATIONAL STATEMENT IS HIGHLY RECOMMENDED FOR ALL SUBMITTALS --Existing/Prior Building Use: Proposed Building Use: Proposed Hours of Operation: Days of Week In Operation (Circle): (SW (M) (T) (W) (Th) (F) (Sa) Number of Employees Per Day: Existing Proposed Number of Customers Per Day (Estimated): Existing Proposed Predicted Peak Operating Hour: Describe Any Truck Delivery Schedule & Operations: Ø OPERATIONS Please Identify Any Unique or Specific Traffic Patterns That Will Require Accommodations For Operations, Customers, or Employees (Provide Separate Attachment if Necessary): Describe Any Special Events Planned for the Facility: would like to feed the community DNEE a month

Page 1 of 2 - Application continues on back of this page

100	SITE PLAN MINIMUM REQUIREMENTS			
	Plan(s) must be clear, legible, and on a sheet size appropriate to easily convey all necessary project information. Suggested minimum			
NTS				
SITE PLAN REQUIREMENTS	Site plan shall provide for and indicate all of the following: - North arrow - All existing & proposed site features - All existing & proposed site features - Site dimensions, including building - Refuse enclosures & containers - Existing and proposed fencing at site - Public improvements (curbs, sidewalks, utility poles, hydrants, street lights, etc.) - Submit 20 copies of the site plan with this application, folded to a legal size of 9" x 12" with the print on the outside (no rolled plans) - Loading/unloading areas - Accessible path of travel from right of way - Accessible path of travel from ADA stall - Location and width of drive approaches to site - Tentative maps shall adhere to requirements of Visalia Municipal Code Section 16			
	Applicant Information (Final comments will be mailed to the name and address provided below)	-		
REQUIRED SIGNATURE	Name: PRISTEN JONES Signature of Owner or Authorized Agent* Address: 17465 Idaho Ave Owner Owner Owner Owner Owner Date City, State, Zip Lemoore Co. 93245 Owner Date Phone: 559 731 5081 Email: Kristen 89 @ yahoo.com Authorized Agent* Date * If signed by an authorized agent, the "Agency Authorization" information below must be completed for this application to be considered acceptable.			
_	AGENCY AUTHORIZATION	_		
AGENCY AUTHORIZATION FORM	OWNER: I,			
	Owner Mailing Address Agent Mailing Address			
	rigori mailing rodios			
	Ourse Diversity of the Control of th			
	Owner Phone Number Agent Phone Number			
	Page 2 of 2			
	- ago a or a limited and the second	-		

- Additional information and assistance in filling out this application can be found at the City of Visalia website (www.visalia.city) or by calling (559) 713-4440-

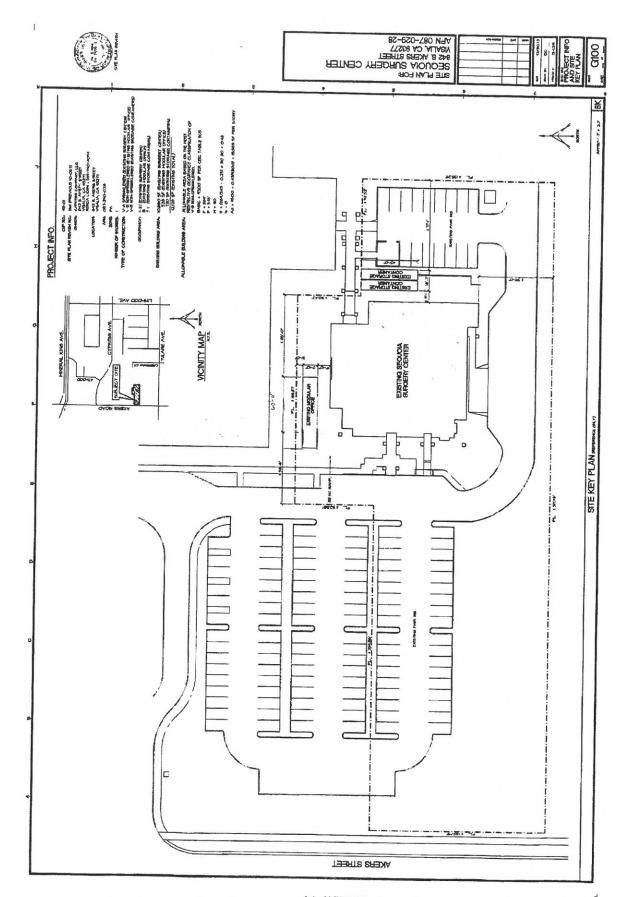


This application MUST be filled out in its entirety and submitted with an acceptable site plan (see site plan minimum requirement details below). Failure to provide all requested information may result in rejection of your application and exclusion from the Site Plan Review agenda.

Site Plan Review meetings are held on Wednesdays at 9am at City Hall East - 315 E Acequia Ave - Applicant(s) or Representative(s) must be present -- Application submittal deadline is 4pm on Thursdays to be scheduled for the next available meeting -Project/Business Name: Project Description: GENERAL PROJECT INFORMATION Site Plan Review Resubmittal: If Resubmittal, Previous Site Plan Review Number: Property Owner: Applicant(s) Name: Project Address/Location: Assessor Parcel Number: Parcel Size (Acreage or Square Feet): Building or Suite Square Footage: Are There Any Proposed Building Modifications: No (--- THIS AREA FOR CITY STAFF USE ONLY --Estimated Cost of Modifications to Building: Date Received: 03/26/2021 Describe All Proposed Building Modifications: SPR Agenda: 04/07/2021 Item No. Zone: O-PA SPR No. 21-055 Historic District: Yes () No (X) Flood Zone: AE () X/AE (X) -- A SEPARATE, DETAILED OPERATIONAL STATEMENT IS HIGHLY RECOMMENDED FOR ALL SUBMITTALS --Existing/Prior Building Use: Proposed Building Use: Proposed Hours of Operation: OPERATIONS & TRAFFIC INFORMATION Days of Week In Operation (Circle): (w) Number of Employees Per Day: Existing Proposed Number of Customers Per Day (Estimated): Existing Proposed Predicted Peak Operating Hour: On Describe Any Truck Delivery Schedule & Operations: Please Identify Any Unique or Specific Traffic Patterns That Will Require Accommodations For Operations, Customers, or Employees (Provide Separate Attachment if Necessary): Describe Any Special Events Planned for the Facility:

Page 1 of 2 - Application continues on back of this page

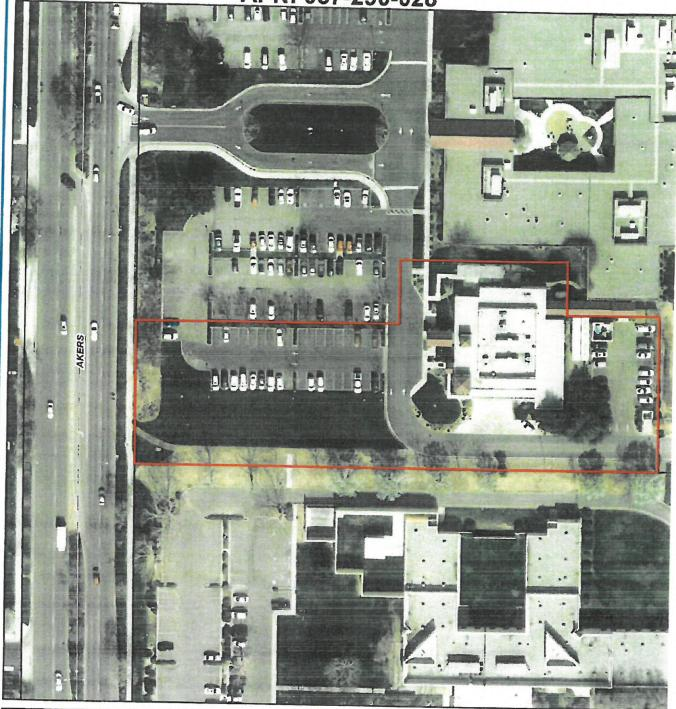
SITE PLAN MINIMUM REQUIREMENTS			
S	Plan(s) must be clear, legible, and on a sheet size appropriate to easily convey all necessary project information. Suggested minimum		
R	sheet size for site plans is 11"x17" (Excludes tentative parcel and final maps)		
Ē	⇒ Site plan shall provide for and indicate all of the following:		
SITE PLAN REQUIREMENTS	- North arrow - All existing & proposed site features - Site dimensions, including building - Existing and proposed fencing at site - Public improvements (curbs, sidewalks, utility poles, hydrants, street lights, etc.) - Submit 20 copies of the site plan with this application, folded to a legal size of 9" x 12" with the print on the outside (no rolled plans) - Loading/unloading areas - Accessible path of travel from right of way - Accessible path of travel from ADA stall - Location and width of drive approaches to site - Tentative maps shall adhere to requirements of Visalia Municipal Code Section 16		
	Applicant Information (Final comments will be mailed to the name and address provided below)		
REQUIRED SIGNATURE	Name: Seque of Surgery Office and Address provided below) Address: Seque of Surgery Office and Address: Seque of Surgery		
	AGENCY AUTHORIZATION		
	OWNER:		
	I,, declare as follows; I am the owner of certain real property bearing assessor's		
	parcel number (APN):		
-			
	AGENT:		
Σ	I designate, to act as my duly authorized agent for all purposes necessary to file an application for, and obtain a permit to		
<u>Е</u>	relative to the property mentioned herein.		
JTHORIZATION FORM			
SIZA	I declare under penalty of perjury the foregoing is true and correct.		
위	Executed this day of		
A			
AGENCY AL	OWNER Signatures AGENT		
AGE	AGEN1		
	Signature of Owner Signature of Agent		
	Owner Mailing Address		
1	Agent Mailing Address		
	Owner Phone Number Agent Phone Number		
	Page 2 of 2		



"A" jididx∃

Finding Of Consistency No. 2014-001 APN: 087-290-028



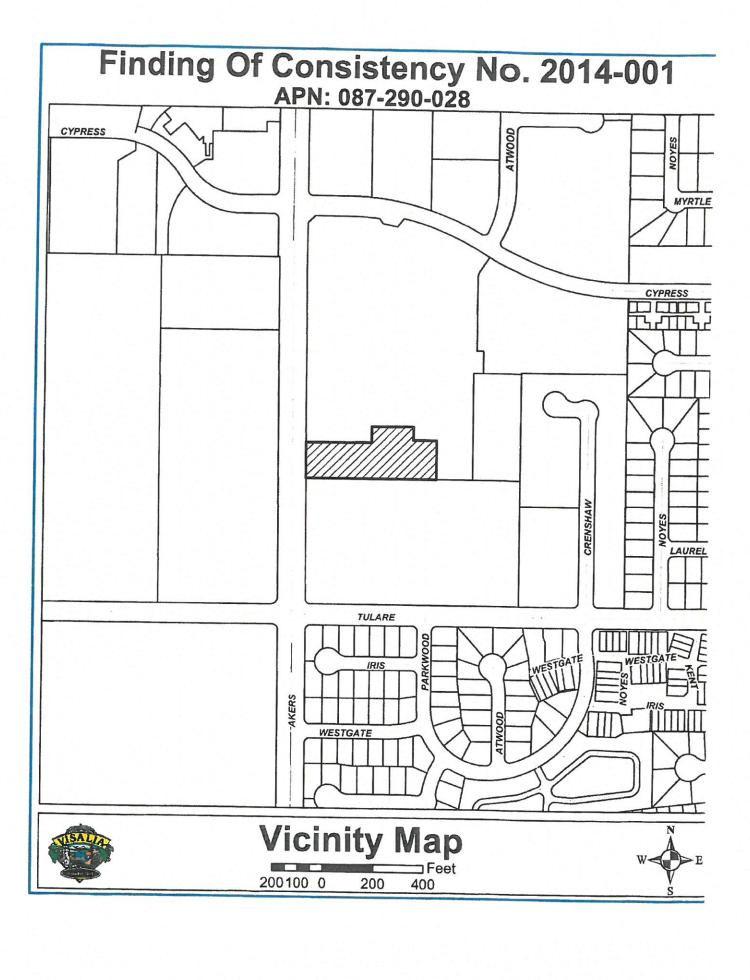




Aerial Map

□Feet





- Additional information and assistance in filling out this application can be found at the City of Visalia website (www.visalia.city) or by calling (559) 713-4440-



This application MUST be filled out in its entirety and submitted with an acceptable site plan (see site plan minimum requirements & submittal details on Page 2). Failure to provide all requested information may result in rejection of your application and exclusion from the Site Plan Review agenda.

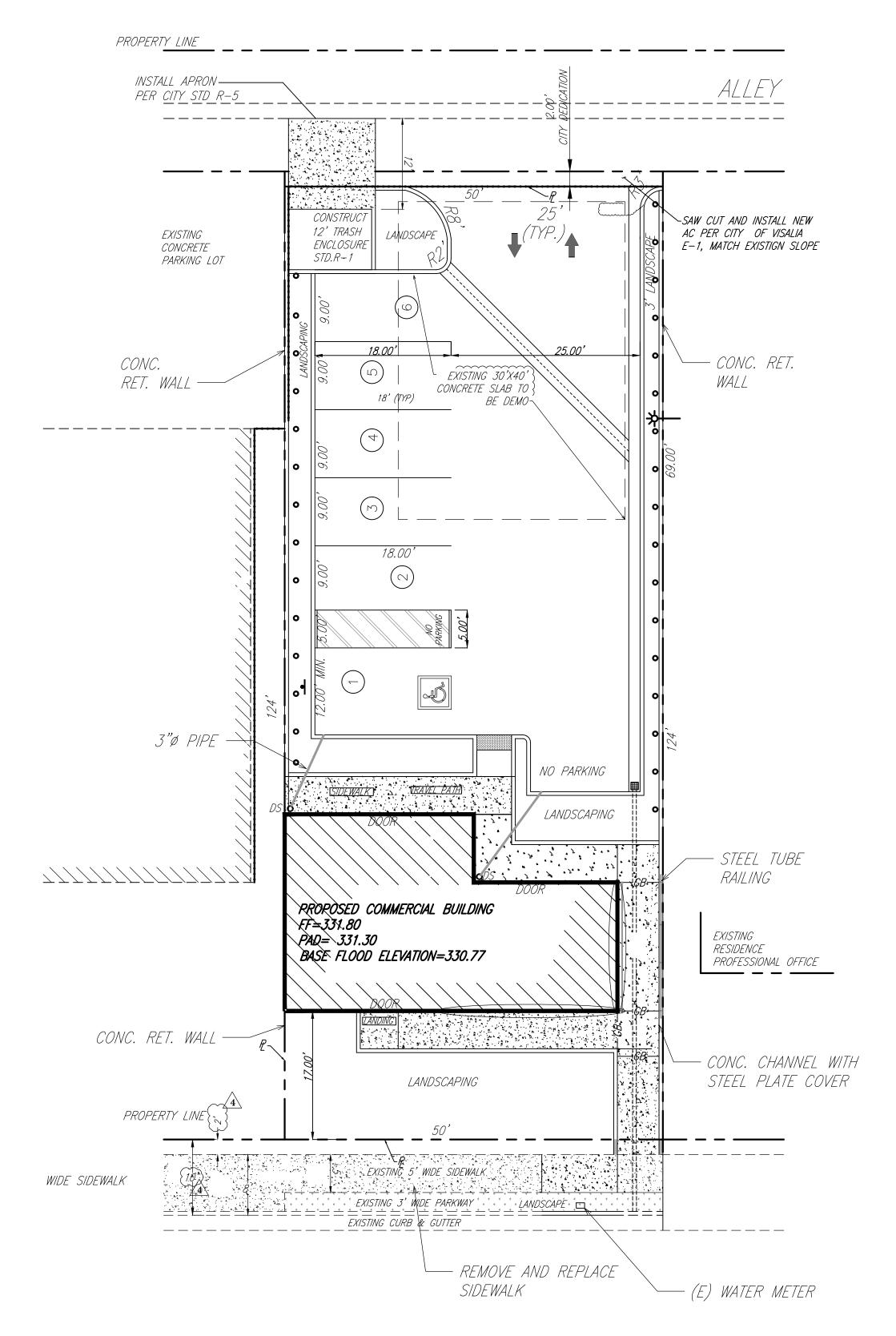
- Site Plan Review meetings are held on Wednesdays at 9am at City Hall East - 315 E Acequia Ave - Applicant(s) or Representative(s) must be present -

- Application submittal deadline is 4pm on Thursdays to be scheduled for the next available meeting -				
Project/Business Name: Proposed Commercial Building	Date: 03/19/2021			
Project Description: New Commercial Building on a vacant land, new grading & Drainage and new utili				
New Landscape and Irricagation	-			
New Landscape and Irricagation Site Plan Review Resubmittal: Yes No No If Resubmittal, Previous Site I	Plan Review Number:			
Property Owner: Rene Roberto Alcauter Salgado Applicant(s) Name: Asael J. Balbuena Project Address/Location: 821 S. Bridge Ave, Visalia, CA 93277 Assessor Parcel Number: 0 9 7 - 0 8 5 - 0 0 6 Parcel Size (Acreage or Square Feet): 6 200 SE				
			Project Address/Location: 821 S. Bridge Ave, Visalia, CA 93277	
Assessor Parcel Number: <u>0 9 7 - 0 8 5 - 0 0 6</u>	005.05			
Parcel Size (Acreage or Square Feet): 6,200 SF Building or Suite	Square Footage: 965 SF			
Are There Any Proposed Building Modifications: Yes No 🛞	THIS AREA FOR CITY STAFF USE ONLY			
Estimated Cost of Modifications to Building: \$ 65,000	Date Received: 03/19/2021			
Describe All Proposed Building Modifications: Site work, building pad	SPR Agenda: <u>04/07/2021</u> Item No			
grading, Landscaping, Irrigation and Installation of utilities	Zone: <u>C-S</u> SPR No. <u>21-056</u>			
Driveway	Historic District: Yes No			
	Flood Zone: X AE X/AE			
A SEPARATE, DETAILED OPERATIONAL STATEMENT IS HIGHLY RECO	MMENDED FOR ALL SUBMITTALS			
Existing/Prior Building Use: Vacant Land				
Proposed Building Use: New Proposed Commercial Building				
Proposed Hours of Operation: 6:00 am to 10:00 pm				
Days of Week In Operation (Circle):				
Number of Employees Per Day: Existing O Propos				
	sed <u>30</u>			
Predicted Peak Operating Hour: Describe Any Truck Delivery Schedule & Operations: Unknown at this time Please Identify Any Unique or Specific Traffic Patterns That Will Require Accommodations For Operations, Customers, or Employees (Provide Separate Attachment if Necessary): Unknown at this time				
			(Provide Separate Attachment if Necessary): Unknown at this time	
			Describe Any Special Events Planned for the Facility: None at this time	
			Describe Any Special Events Planned for the Facility: NOTE At this time	
Page 1 of 2 - Application continues on back of				

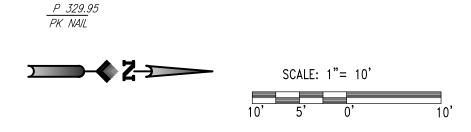
phoeneco-			
	SITE PLAN MINIMUM REQUIREMENTS	,	
	Submit a digital copy of the site plan(s) and completed application on a flash drive or equivalent (PDF	format preferred, hard paper copies	
ITS	not accepted).		
SITE PLAN REQUIREMENTS	Digital copies must be clear, legible, and on a layout sized appropriately to convey all necessary projections.	ect information.	
Site plan shall provide for and indicate all of the following:			
REC	I⇒ Site plan shall provide for and indicate all of the following: - North arrow - Existing & proposed structures - Lo	ading/unloading areas	
LAN	- All existing & proposed site features - Adjacent street names - Ac	cessible path of travel from right of way	
TE P	- Site dimensions, including building - Refuse enclosures & containers - Ac	cessible path of travel from ADA stall	
SI	- Existing and proposed rending at site - valley dark trees (show drip line) - Ed	cation and width of drive approaches to site	
		ntative maps shall adhere to requirements Visalia Municipal Code Section 16	
		visalia iviuriicipai Code Section 10	
	Applicant Information (Final comments will be mailed to the name and address provided below)		
URE	Name: Asael J. Balbuena Signature of Owner or Authorized Agent		
NAT	Address: 1615 E Ave Q-6	03/19/2021	
SIG	City, State, Zip Palmdale, CA 93550	Date	
IREC	Phone: 559-614-0377	03/19/2021	
REQUIRED SIGNATURE	Email: asael.balbuena@gmaisl.com Authorized Agent*	Date	
Ж	* If signed by an authorized agent , the "Agency Authorization" information below must be completed for this app	ication to be considered acceptable.	
	AGENCY AUTHORIZATION		
1 () () () () () ()	OWNER:		
	al property hearing assessor's		
	I, Rene Roberto Alcauter Salgado, declare as follows; I am the owner of certain real property bearing assessor's parcel number (APN):		
097-085-006			
V	I designate Asael J. Balbuena , to act as my duly authorized agent for all purposes necessary to file		
ORI	an application for, and obtain a permit to <u>New Proposed Commercial Building</u> relative to the property mentioned herein.		
NO			
ZATI	I declare under penalty of perjury the foregoing is true and correct.		
JORI	Executed this 19th day of March , 2021.		
AGENCY AUTHORIZATION FORN			
ζ.	OWNER Signatures	AGENT	
4GE			
,	> Rene & Alasta	Asael J. Balbuena	
	Signature of Owner Signature of Agent		
	437 S. Garden St, Visalia, CA 93277 Owner Mailing Address 1615 E Ave Q-6, F Agent Mailing Address	Palmdale, CA 93550	
	Owner imaning Address Agent imaning Address		
	559-690-7040 559-617-0377		
	Owner Phone Number Agent Phone Number		
	1		

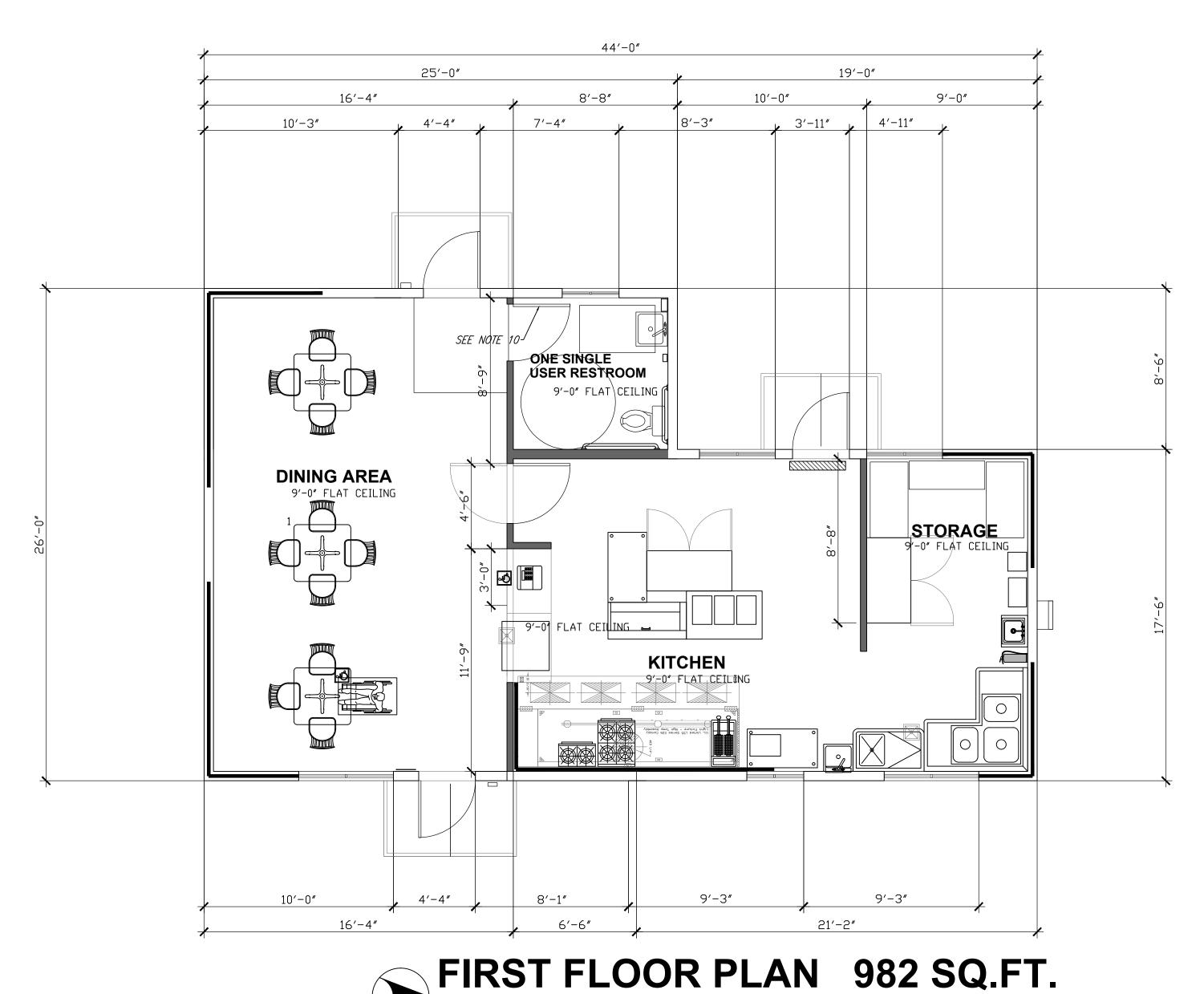
SITE PLAN

821 SOUTH BRIDGE STREET VISALIA, CALIFORNIA 93277



SOUTH BRIDGE STREET





NOTES

- 1. TOPO DATA ON GRADING AND DRAINAGE PLAN, SEE SHEET
- 2. PARCEL SIZE: 6,200 S.F.
- 3. BUILDING: 985 S.F.
- 4. PARKING STALLS: A.) 4 STANDARD 9' WIDE X 18' LONG B.) 1'-9' ADA APPROVED STALL
- 5. DRAINAGE: REAR TO FRONT
- 6. CONSTRUCTION:ALL CONSTRUCTION SHALL BE PER CITY OF VISALIA STANDARDS
- 7. SEE DETAIL 10, SHEET A4 FOR STRIPPING & MARKING
- 8. ADDRESS NUMBERS MUST BE PLACED ON THE EXTERIOR OF THE BUILDING IN SUCH A POSITION AS TO BE CLEARLY AND PLAINLY VISIBLE FROM THE STREET. NUMBERS WILL BE AT LEAST FOUR INCHES IN HIGH AND SHALL BE OF A COLOR TO CONTRAST WITH THEIR BACKGROUND CFC. SECTION 505.1
- 9. FIRE EXTINGUISHER WITH A CLASS K RATING SHALL BE PROVIDED FOR HAZARDS WHERE THERE IS A POTENTIAL FOR FIRES INVOLVING COMBUSTIBLE COOKING MEDIA WITH A MAXIMUM TRAVEL DISTANCE NOT TO EXCEED 30 FEET FROM THE HAZARD TO THE EXTINGUISHER CFC SECTION 904.12.5
- 10. TYPE 1 HOOD AND FIRE SUPPRESSION SHALL BE PERMITTED BY SEPARATE PERMIT
- 11. ONLY ONE SINGLE USER RESTROOM REQUIRED. SINGLE USER RESTROOM SHALL BE SIGNED WITH THE UNISEX GEOMETRIC SYMBOLS (COMBINED CIRCLE AND TRIANGLE) LOCATED AT ENTRANCE OF RESTROOM. CBC SECTION 11B-703.7.2.6.3

LEGEND:

PROPERTY LINE EXISTING GROUND EXISTING FLOW LINE EXISTING PAVEMENT EXISTING EDGE OF PAVEMENT DIRECTION OF FLOW EXISTING GROUND ELEVATION

PROPOSED CONCRETE NEW CONCRETE ELEVATION PROPOSED EXISTING FENCE POST

CITY STANDARD E1 TRENCH BACKFILL / PATCH PAVING

REVISIONS: <u>/1</u>\ ---SCALE: **AS NOTED** DATE: CALL BEFORE YOU DIG

DRAWN BY:

CHECK BY:

SHEET NO.

R. DIVINA

SHEET 2 OF 5

G-1.1

E.IBRAHIM/AJB

48 HOURS

CALL "USA" TOLL FREE

1-800-642-2444

UNDER SERVICE ALERT

UTILITY COMPANIES TWO (2) WORKING

DAYS PRIOR TO GRADING OR DIGGING

821 S. BRIDGE STREET

VISALIA, CA. 93277

APN 097-085-006

CONTRACTOR SHALL NOTIFY ALL

ADDRESS:

PERMIT NO.

RAFAEL CIVIL-STRUCT

- Additional information and assistance in filling out this application can be found at the City of Visalia website (www.visalia.city) or by calling (559) 713-4440-



This application MUST be filled out in its entirety and submitted with an acceptable site plan (see site plan minimum requirements & submittal details on Page 2). Failure to provide all requested information may result in rejection of your application and exclusion from the Site Plan Review agenda.

- Site Plan Review meetings are held on Wednesdays at 9am at City Hall East - 315 E Acequia Ave - Applicant(s) or Representative(s) must be present -

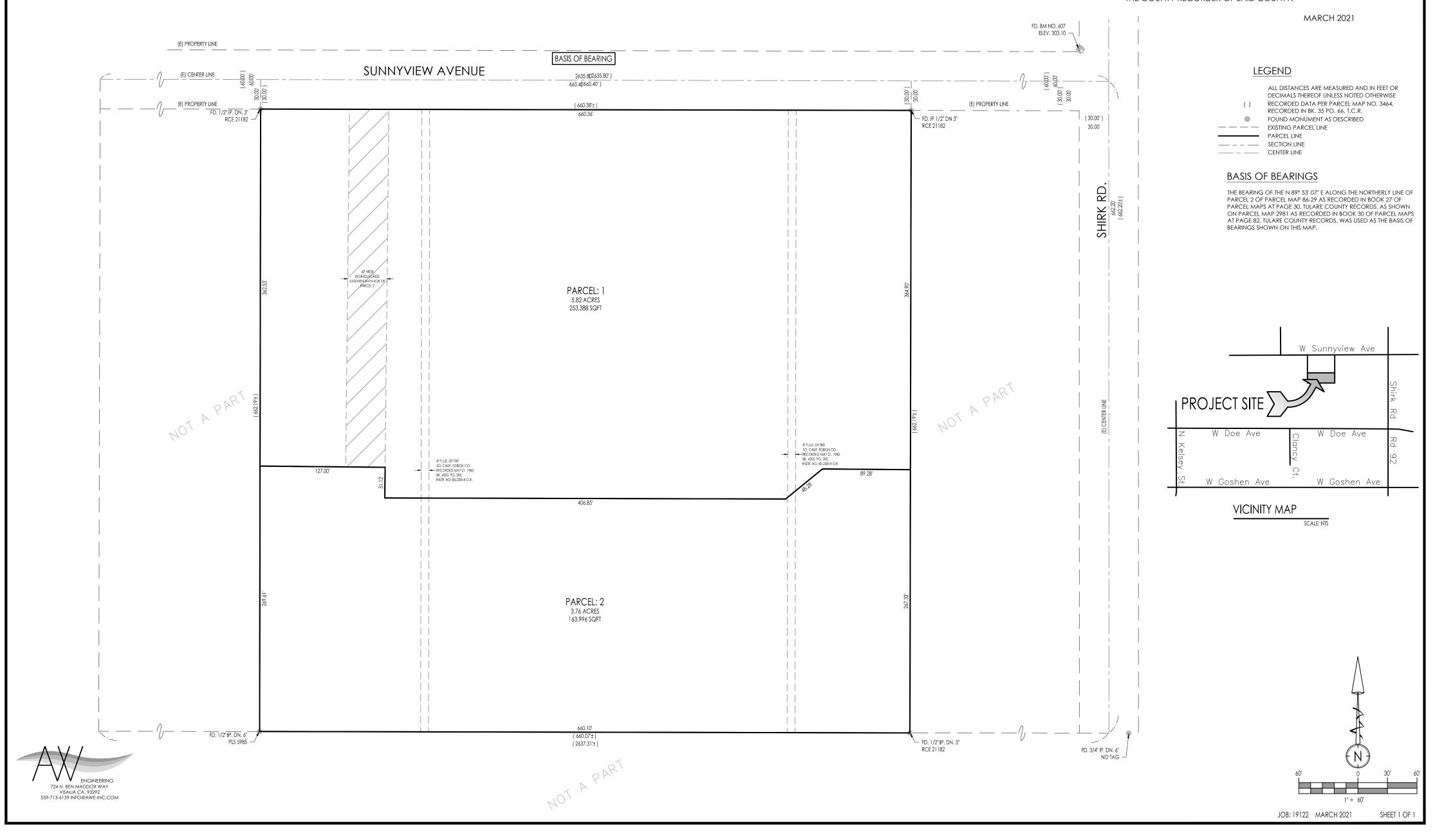
- Application submittal deadline is 4pm on Thursdays to be scheduled for the next available meeting Project/Business Name: SUBPIL GENERAL PROJECT INFORMATION Site Plan Review Resubmittal: If Resubmittal, Previous Site Plan Review Number: Property Owner: Applicant(s) Name: Project Address/Location: Assessor Parcel Number: 077-200-01 Parcel Size (Acreage or Square Feet): 9.58 Acres Building or Suite Square Footage: Are There Any Proposed Building Modifications: --- THIS AREA FOR CITY STAFF USE ONLY ---Estimated Cost of Modifications to Building: Date Received: 03/31/2021 Describe All Proposed Building Modifications: SPR Agenda: 04/07/2021 Item No. Zone: SPR No. 21-057 Historic District: No (X) Flood Zone: X/AE - - A SEPARATE, DETAILED OPERATIONAL STATEMENT IS HIGHLY RECOMMENDED FOR ALL SUBMITTALS - -Existing/Prior Building Use: Proposed Building Use: Proposed Hours of Operation: **OPERATIONS & TRAFFIC INFORMATION** Days of Week In Operation (Circle): W Th F Number of Employees Per Day: Existing Proposed Number of Customers Per Day (Estimated): Existing Proposed Predicted Peak Operating Hour: Describe Any Truck Delivery Schedule & Operations: Please Identify Any Unique or Specific Traffic Patterns That Will Require Accommodations For Operations, Customers, or Employees (Provide Separate Attachment if Necessary): Describe Any Special Events Planned for the Facility: Page 1 of 2 - Application continues on back of this page

				SHEPLAN	MINIMUM REQUIREM	ENTS	
	Submit a dig	tal copy of the site p	olan(s) and comp	leted applicat	ion on a flash drive or equ	ivalent (PDE for	rmat preferred, hard paper copie
① · 介							
	Digital copies	must be clear, legit	ole, and on a layo	out sized appr	ropriately to convey all nec	000001 ======1	
₽	Site plan sha	I provide for and ind	licate all of the fo	llowing:	2 and an inco	cosary project i	information.
	- North an	ow			proposed structures	- Loadin	on hands a Paragraph
	- All existing	ng & proposed site for	eatures	 Adjacent 	street names		ng/unloading areas sible path of travel from right of v
	- Existing	ensions, including bu and proposed fencin	ulding a at site	 Refuse er 	nclosures & containers	- Access	sible path of travel from ADA sta
	- Public im	provements (curbs,	sidewalks.	 Valley bar Existing & 	k trees (show drip line) proposed landscaping	 Location 	on and width of drive approaches
+		es, hydrants, street I		 Parking st 	talls (include ADA)	of Visa	ive maps shall adhere to require lia Municipal Code Section 16
Ap	plicant Informa	ion (Final comment	s will be mailed to	the name a	nd address provided below	0)	
	1	JENGINEER	/		nature of Owner or Authori		
Add		4 N. Ben Ma.		TAR.	MILLE	Lou / Igoni	
	, State, Zip	Visalia, Cs	. 93252	Own	ner		31 Mar 21 Date
Pho	one: <u>555</u>	-805-4856			50		
Em	ail: <u>rsd.</u>	alcogna	il. con	Auth	orized Agent*		<u>3-31-21</u> Date
* 1				nn" information	halan a II		n to be considered acceptable.
88. 852			goney riamonzano	n monnadon	below must be completed to	or this application	n to be considered acceptable.
	OWNER:	y Goodson			'AUTHORIZATION	l	perty bearing assessor's
	, <u>Land</u> parcel number	(APN):	-			l	perty bearing assessor's
	parcel number	y Goodson (APN): 7-200-0	-		'AUTHORIZATION	l	perty bearing assessor's
£	parcel number O7 AGENT:	(APN): 7 - 200 - 0	<u> </u>		'AUTHORIZATION	l	perty bearing assessor's
£	parcel number O7 AGENT: designate A	(APN): 7 - 200 - 0 W Engineer	III	, declare as fo	AUTHORIZATION ollows; I am the owner of act as my duly authorized	N certain real pro	
8	parcel number O7 AGENT: designate A application for	(APN): 7-700-0 W Engineer or, and obtain a per	inc Dag	, declare as fo	'AUTHORIZATION	N certain real pro	
	parcel number O7 AGENT: designate A application for elative to the p	(APN): 7 - 700 - 0 W & Lagineer or, and obtain a perroperty mentioned in	nit to Pas herein.	, declare as for	AUTHORIZATION ollows; I am the owner of ollows; I am the owner ollows; I am the ow	N certain real pro	
2 a	parcel number O7 AGENT: designate A en application foelative to the p declare under p	(APN): 7 - 700 - 0 W G uq veer or, and obtain a perr roperty mentioned live and of perjury the	mit to Das herein.	, declare as for	AUTHORIZATION ollows; I am the owner of ollows; I am the owner ollows; I am the ow	N certain real pro	
2 8 7	parcel number O7 AGENT: designate A en application foelative to the p declare under p	(APN): 7 - 700 - 0 W & Lagineer or, and obtain a perroperty mentioned in	mit to Das herein.	, declare as for	AUTHORIZATION ollows; I am the owner of ollows; I am the owner ollows; I am the ow	N certain real pro	
\$ 8	parcel number O7 AGENT: designate A en application foelative to the p declare under p	(APN): 7 - 700 - 0 W G uq veer or, and obtain a perr roperty mentioned live and of perjury the	mit to Das herein.	, declare as for	AUTHORIZATION collows; I am the owner of act as my duly authorized of the	N certain real pro	
S 8 7	parcel number O7 AGENT: designate A en application foelative to the p declare under p	(APN): 7 - 700 - 0 W G uq veer or, and obtain a perr roperty mentioned live and of perjury the	mit to Das herein.	, declare as for	AUTHORIZATION collows; I am the owner of act as my duly authorized of the	ertain real pro	irposes necessary to file
2 A	parcel number O7 AGENT: designate A en application foelative to the p declare under p	(APN): 7 - 700 - 0 W & a giveer or, and obtain a perroperty mentioned in the company of perjury the company of the company	mit to Dacherein. e foregoing is tru March	, declare as for	AUTHORIZATION collows; I am the owner of collows; I am the owner owne	ertain real pro	
a re	parcel number O7 AGENT: designate A en application foelative to the p declare under p	(APN): 7 - 700 - 0 W & a giveer or, and obtain a perroperty mentioned in the company of perjury the company of the company	mit to Das herein.	, declare as for	AUTHORIZATION collows; I am the owner of collows; I am the owner owne	ertain real pro	irposes necessary to file
3 F 6 S 1 G	parcel number D7 AGENT: designate Arrapplication for elative to the production declare under production for elative to the production of the production o	APN): 7 - 200 - 0 W & grace or, and obtain a perroperty mentioned liberalty of perjury the senalty of perjury th	mit to Dacherein. e foregoing is tru March	, declare as for	AUTHORIZATION collows; I am the owner of act as my duly authorized of the collows. The collows is a my duly authorized of the collows. The collows is a my duly authorized of the collows. The collows is a my duly authorized of the collows. The collows is a my duly authorized of the collows. The collows is a my duly authorized of the collows.	certain real pro	orposes necessary to file
a a fee	parcel number O7 AGENT: designate Arrapplication for elative to the property declare under property and application for elative to the property declare under property and the property of	(APN): 7 - 700 - 0 W & Lagrace or, and obtain a perroperty mentioned in penalty of perjury the state of the	mit to Dacherein. e foregoing is tru March	, declare as for	AUTHORIZATION collows; I am the owner of act as my duly authorized of the collows. The collows is a my duly authorized of the collows. The collows is a my duly authorized of the collows. The collows is a my duly authorized of the collows. The collows is a my duly authorized of the collows. The collows is a my duly authorized of the collows.	certain real pro	orposes necessary to file
a a re	parcel number O7 AGENT: designate Arrangement of the parcel of the parcel number an application for elative to the parcel of the parcel number parcel of the parcel of	(APN): 7 - 700 - 0 W & Lagrace or, and obtain a perroperty mentioned in penalty of perjury the state of the	mit to Pacherein. e foregoing is tru March dy Goodson,	, declare as for	AUTHORIZATION collows; I am the owner of act as my duly authorized of the collows. The collows are the owner of act as my duly authorized of the collows. Signature of Agent The collows are the collows. Agent Mailing Address Visalia.	ertain real pro agent for all pu AC Bur Madd CA. 97a	GENT Son Way Suite A
EX STE	parcel number O7 AGENT: designate Arrangement of the parcel of the parcel number an application for elative to the parcel of the parcel number parcel of the parcel of	APN): 7 - 700 - 0 W & grace of the property mentioned of perjury the grace of the property mentioned of the perjury the grace of the grace of the perjury the grace of the	mit to Pacherein. e foregoing is tru March dy Goodson,	, declare as for	AUTHORIZATION collows; I am the owner of act as my duly authorized of the collows. The collows are the owner of act as my duly authorized of the collows. Signature of Agent The collows are the collows. Agent Mailing Address Visalia.	certain real pro	GENT Son Way Suite A



TENTATIVE PARCEL MAP

PARCEL NO. 3 OF PARCEL MAP NO. 3464, IN THE CITY OF VISALIA, IN THE COUNTY OF TULARE, STATE OF CALIFORNIA, AS PER MAP RECORDED IN BOOK 35, PAGE 66 OF PARCEL MAPS, IN THE OFFICE OF THE COUNTY RECORDER OF SAID COUNTY.



(Rev. 11/06)

Order Number: DIV-6452641

Page Number: 1



First American Title Company

7676 Hazard Center Drive, Ste 1100 San Diego, CA 92108

California Department of Insurance License No. 151

Lisa Shultz First California Escrow 1110 Camino Del Mar, Suite G Del Mar, CA 92014

Phone: (858)793-0502 Fax: (858)793-0921

Customer Reference: California Opportunity Fund I

Order Number: DIV-6452641 (7)

Title Officer: David L. Smith Phone: (619)231-4659 Fax No.: (714)689-5374

E-Mail: titleunit7@firstam.com

Buyer: California Opportunity Fund I

Property: 7401-7427 (7405) West Sunnyview Avenue

Visalia, CA 93291

PRELIMINARY REPORT

In response to the above referenced application for a policy of title insurance, this company hereby reports that it is prepared to issue, or cause to be issued, as of the date hereof, a Policy or Policies of Title Insurance describing the land and the estate or interest therein hereinafter set forth, insuring against loss which may be sustained by reason of any defect, lien or encumbrance not shown or referred to as an Exception below or not excluded from coverage pursuant to the printed Schedules, Conditions and Stipulations of said Policy forms.

The printed Exceptions and Exclusions from the coverage and Limitations on Covered Risks of said policy or policies are set forth in Exhibit A attached. The policy to be issued may contain an arbitration clause. When the Amount of Insurance is less than that set forth in the arbitration clause, all arbitrable matters shall be arbitrated at the option of either the Company or the Insured as the exclusive remedy of the parties. Limitations on Covered Risks applicable to the CLTA and ALTA Homeowner's Policies of Title Insurance which establish a Deductible Amount and a Maximum Dollar Limit of Liability for certain coverages are also set forth in Exhibit A. Copies of the policy forms should be read. They are available from the office which issued this report.

Please read the exceptions shown or referred to below and the exceptions and exclusions set forth in Exhibit A of this report carefully. The exceptions and exclusions are meant to provide you with notice of matters which are not covered under the terms of the title insurance policy and should be carefully considered.

It is important to note that this preliminary report is not a written representation as to the condition of title and may not list all liens, defects, and encumbrances affecting title to the land.

This report (and any supplements or amendments hereto) is issued solely for the purpose of facilitating the issuance of a policy of title insurance and no liability is assumed hereby. If it is desired that liability be assumed prior to the issuance of a policy of title insurance, a Binder or Commitment should be requested.

Order Number: DIV-6452641

Page Number: 2

Dated as of December 04, 2020 at 7:30 A.M.

The form of Policy of title insurance contemplated by this report is:

To Be Determined

A specific request should be made if another form or additional coverage is desired.

Title to said estate or interest at the date hereof is vested in:

California Opportunity Fund I, A California Limited Liability Company

The estate or interest in the land hereinafter described or referred to covered by this Report is:

A FEE AS TO PARCEL A, AN EASEMENT AS TO PARCEL B

The Land referred to herein is described as follows:

(See attached Legal Description)

At the date hereof exceptions to coverage in addition to the printed Exceptions and Exclusions in said policy form would be as follows:

1. General and special taxes and assessments for the fiscal year 2020-2021.

First Installment: \$17,493.84, PAID

Penalty: \$0.00

Second Installment: \$17,493.84, OPEN

Penalty: \$0.00 Tax Rate Area: \$0.00

A. P. No.: 077-200-011-000

- 2. Taxes and assessments, if any, of the THE CITY OF VISALIA FOR SEWER AND/OR REFUSE COLLECTION District.
- 3. Taxes and assessments, if any, of the ST. JOHNS WATER District.
- 4. The lien of supplemental taxes, if any, assessed pursuant to Chapter 3.5 commencing with Section 75 of the California Revenue and Taxation Code.

Order Number: **DIV-6452641**

Page Number: 3

5. ALL EASEMENTS AND RIGHTS NECESSARY OR CONVENIENT FOR THE PRODUCTION, STORAGE AND TRANSPORTATION OF ALL OIL, GAS AND OTHER HYDROCARBONS AND MINERALS THEN, OR AT ANY TIME THEREAFTER, SITUATED IN A PORTION OF SAID LAND, AND THE EXPLORATION AND TESTING OF THE SAID REAL PROPERTY AND THE RIGHT TO DRILL FOR, PRODUCE AND USE WATER FROM SAID PROPERTY IN CONNECTION WITH ITS DRILLING OR MINING OPERATIONS THEREON, AS RESERVED BY HAZEL G. M. MONTAGUE, A WIDOW, IN THE DEED TO ALBERT F. BLAIN, BOBBIE JUNE BLAIN, FRED R. SHERMAN AND MARY ANN SHERMAN, FLORENCE M. DOE AND RUSSELL M. DOE, DATED AUGUST 8, 1958, RECORDED IN BOOK 2072, PAGE 5 OF OFFICIAL RECORDS OF TULARE COUNTY, DOCUMENT NO. 24388. REFERENCE BEING MADE TO THE RECORD THEREOF FOR FURTHER PARTICULARS.

The location of the easement cannot be determined from record information.

6. ALL EASEMENTS AND RIGHTS NECESSARY OR CONVENIENT FOR THE PRODUCTION, STORAGE AND TRANSPORTATION OF ALL OIL, GAS AND OTHER HYDROCARBONS AND MINERALS THEN, OR AT ANY TIME THEREAFTER, SITUATED IN A PORTION OF SAID LAND, AND THE EXPLORATION AND TESTING OF THE SAID REAL PROPERTY AND THE RIGHT TO DRILL FOR, PRODUCE AND USE WATER FROM SAID PROPERTY IN CONNECTION WITH ITS DRILLING OR MINING OPERATIONS THEREON, AS RESERVED BY ALBERT F. BLAIN AND BOBBIE JUNE BLAIN, IN THE DEED TO CLARENCE RITCHIE AND RUBY RITCHIE, DATED SEPTEMBER 16, 1963, RECORDED JANUARY 8, 1964 IN BOOK 2468, PAGE 358 OF OFFICIAL RECORDS OF TULARE COUNTY, DOCUMENT NO. 857. REFERENCE BEING MADE TO THE RECORD THEREOF FOR FURTHER PARTICULARS.

The location of the easement cannot be determined from record information.

7. An easement for PUBLIC UTILITIES and incidental purposes, recorded May 21, 1985 as BOOK 4305, PAGE 396, INSTRUMENT NO. 85-23814 OF OFFICIAL RECORDS.

In Favor of: SOUTHERN CALIFORNIA EDISON COMPANY

Affects: as described therein

The effect of a document entitled "TOTAL QUITCLAIM OF EASEMENT", recorded October 31, 1990 as INSTRUMENT NO. 90-72393 of Official Records.

The effect of a document entitled "PARTIAL QUITCLAIM EASEMENT", recorded October 15, 2019 as INSTRUMENT NO. 2019-0059723 of Official Records.

- 8. The following matters shown or disclosed by the filed or recorded map referred to in the legal description: FLOOD HAZARD ZONE
- 9. An easement for PUBLIC UTILITIES and incidental purposes, recorded October 31, 1990 as INSTRUMENT NO. 90-72394 OF OFFICIAL RECORDS.

In Favor of: SOUTHERN CALIFORNIA EDISON COMPANY

Affects: as described therein

10. The Terms, Provisions and Easement(s) contained in the document entitled "PONDING BASIN EASEMENT" recorded November 10, 1995 as INSTRUMENT NO. 95-78172 of Official Records.

Order Number: **DIV-6452641**

Page Number: 4

11. A deed of trust to secure an original indebtedness of \$3,815,000.00 recorded October 15, 2020 as INSTRUMENT NO. 20-65832 OF OFFICIAL RECORDS.

Dated: October 08, 2020

Trustor: CALIFORNIA OPPORTUNITY FUND I LLC, A CALIFORNIA

LIMITED LIABILITY COMPANY

Trustee: FIRST AMERICAN TITLE INSURANCE COMPANY

Beneficiary: UNIFY FINANCIAL CREDIT UNION

- a. If this deed of trust is to be eliminated in the policy or policies contemplated by this report/commitment, the company will require the following for review prior to the recordation of any documents or the issuance of any policy of title insurance:
 - i. Original note and deed of trust.
 - ii. Payoff demand statement signed by all present beneficiaries.
 - iii. Request for reconveyance or substitution of trustee and full reconveyance must be signed by all present beneficiaries and must be notarized by a First American approved notary.
- b. If the payoff demand statement or the request for reconveyance is to be signed by a servicer, we will also require a full copy of the loan servicing agreement executed by all present beneficiaries.
- c. If any of the beneficial interest is presently held by trustees under a trust agreement, we will require a certification pursuant to Section 18100.5 of the California Probate Code in a form satisfactory to the Company.
- 12. Any easements and/or servitudes affecting easement parcel(s) B herein described.
- 13. Water rights, claims or title to water, whether or not shown by the Public Records.
- 14. The new lender, **if any**, for this transaction may be a Non-Institutional Lender. If so, the Company will require the Deed of Trust to be signed before a First American approved notary.
- 15. Any facts, rights, interests or claims which would be disclosed by a correct ALTA/NSPS survey.
- 16. Rights of parties in possession.

Prior to the issuance of a 2006 ALTA Extended Owner's Policy of Title without Western Regional Exceptions, The Company will require:

Order Number: **DIV-6452641**Page Number: 5

17. With respect to CALIFORNIA OPPORTUNITY FUND I LLC, a limited liability company:

- a. A copy of its operating agreement and any amendments thereto;
- b. If it is a California limited liability company, that a certified copy of its articles of organization (LLC-
- 1) and any certificate of correction (LLC-11), certificate of amendment (LLC-2), or restatement of articles of organization (LLC-10) be recorded in the public records;
- c. If it is a foreign limited liability company, that a certified copy of its application for registration (LLC-5) be recorded in the public records;
- d. With respect to any deed, deed of trust, lease, subordination agreement or other document or instrument executed by such limited liability company and presented for recordation by the Company or upon which the Company is asked to rely, that such document or instrument be executed in accordance with one of the following, as appropriate:
- (i) If the limited liability company properly operates through officers appointed or elected pursuant to the terms of a written operating agreement, such document must be executed by at least two duly elected or appointed officers, as follows: the chairman of the board, the president or any vice president, and any secretary, assistant secretary, the chief financial officer or any assistant treasurer; (ii) If the limited liability company properly operates through a manager or managers identified in the articles of organization and/or duly elected pursuant to the terms of a written operating agreement, such document must be executed by at least two such managers or by one manager if the limited liability company properly operates with the existence of only one manager.
- e. Other requirements which the Company may impose following its review of the material required herein and other information which the Company may require
- 18. Furnish Plat of Survey of the subject property of recent date by a Registered Land Surveyor in accordance with the "Minimum Standard Detail Requirements for ALTA/NSPS Land Title Surveys" which became effective February 23, 2016. Said Plat of survey shall include the required certification and, at a minimum, also have shown thereon Items 1, 8, 11, 16, 17, and 19 from Table A thereof. If zoning assurances are requested, Items 7(a), 7(b), 7(c) and 9 from Table A and information regarding the usage of the property must be included.

NOTE: Exception may be made to any adverse matters disclosed by the ALTA/NSPS Land Title Survey.

Page Number: 6

INFORMATIONAL NOTES

Note: The policy to be issued may contain an arbitration clause. When the Amount of Insurance is less than the certain dollar amount set forth in any applicable arbitration clause, all arbitrable matters shall be arbitrated at the option of either the Company or the Insured as the exclusive remedy of the parties. If you desire to review the terms of the policy, including any arbitration clause that may be included, contact the office that issued this Commitment or Report to obtain a sample of the policy jacket for the policy that is to be issued in connection with your transaction.

- 1. According to the latest available equalized assessment roll in the office of the county tax assessor, there is located on the land a(n) COMMERCIAL STRUCTURE known as 7401-7427 (7405) West Sunnyview Avenue, Visalia, California.
- 2. According to the public records, there has been no conveyance of the land within a period of twenty-four months prior to the date of this report, except as follows:

None

The map attached, if any, may or may not be a survey of the land depicted hereon. First American expressly disclaims any liability for loss or damage which may result from reliance on this map except to the extent coverage for such loss or damage is expressly provided by the terms and provisions of the title insurance policy, if any, to which this map is attached.

Page Number: 7

LEGAL DESCRIPTION

Real property in the City of Visalia, County of Tulare, State of California, described as follows:

PARCEL A:

PARCEL NO. 3 OF PARCEL MAP NO. 3464, IN THE CITY OF VISALIA, IN THE COUNTY OF TULARE, STATE OF CALIFORNIA, AS PER MAP RECORDED IN BOOK 35, PAGE 66 OF PARCEL MAPS, IN THE OFFICE OF THE COUNTY RECORDER OF SAID COUNTY.

EXCEPTING THEREFROM, ONE-HALF OF THE OIL, GAS, MINERALS AND HYDROCARBON SUBSTANCES FOR A PERIOD OF 25 YEARS AS RESERVED IN A DEED FROM HAZEL G. MOTAGUE TO ALBERT F. BLAIN, ET AL, DATED AUGUST 8, 1958 RECORDED AUGUST 22, 1958 IN BOOK 2072, PAGE 5 OF OFFICIAL RECORDS.

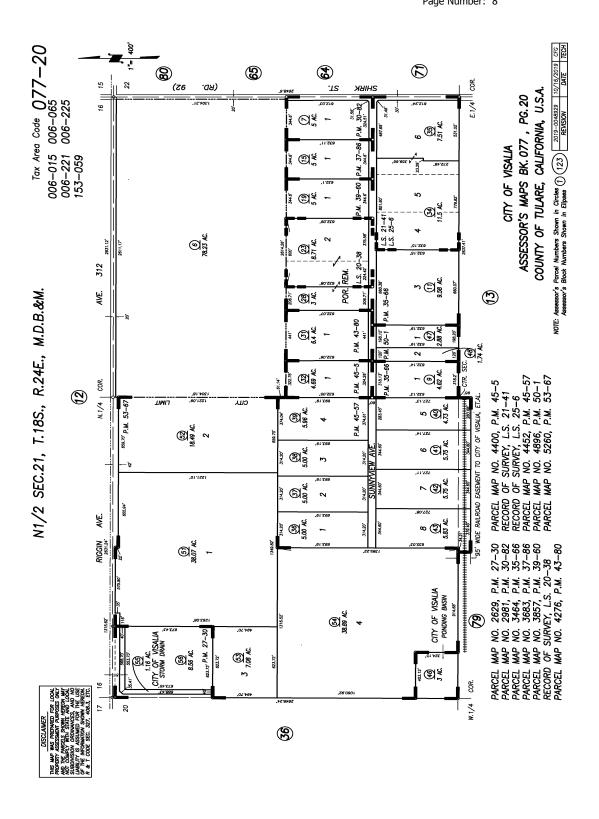
FURTHER EXCEPTING, ONE-HALF OF THE OIL, GAS AND MINERALS, AS RESERVED BY ALBERT F. BLAIN AND BOBBIE JUNE BLAIN, IN DEED RECORDED JANUARY 8, 1964, IN BOOK 2468 PAGE 358 OF OFFICIAL RECORDS.

PARCEL B:

RECIPROCAL AND APPURTENANT EASEMENTS FOR INGRESS, EGRESS, AND DRIVEWAY PURPOSES, FOR SEWER LINES, STORM DRAIN PIPELINES, AND FOR DETENTION AND RETENTION OF STORM WATER AND SURFACE WATER DRAINAGE AS ESTABLISHED IN THAT CERTAIN PONDING BASIN EASEMENT DATED NOVEMBER 9, 1995, RECORDED NOVEMBER 10, 1995 AS INSTRUMENT NO. 95-078172, AS MODIFIED BY FIRST AMENDMENT TO PONDING BASIN EASEMENT, DATED MAY 16, 2002, RECORDED MAY 22, 2002, AS INSTRUMENT NO. 2002-0038588, TULARE COUNTY RECORDS.

APN: 077-200-011-000

Order Number: **DIV-6452641**Page Number: 8



Page Number: 9

NOTICE

Section 12413.1 of the California Insurance Code, effective January 1, 1990, requires that any title insurance company, underwritten title company, or controlled escrow company handling funds in an escrow or sub-escrow capacity, wait a specified number of days after depositing funds, before recording any documents in connection with the transaction or disbursing funds. This statute allows for funds deposited by wire transfer to be disbursed the same day as deposit. In the case of cashier's checks or certified checks, funds may be disbursed the next day after deposit. In order to avoid unnecessary delays of three to seven days, or more, please use wire transfer, cashier's checks, or certified checks whenever possible.

Page Number: 10

EXHIBIT A LIST OF PRINTED EXCEPTIONS AND EXCLUSIONS (BY POLICY TYPE)

CLTA STANDARD COVERAGE POLICY - 1990

EXCLUSIONS FROM COVERAGE

The following matters are expressly excluded from the coverage of this policy and the Company will not pay loss or damage, costs, attorneys' fees or expenses which arise by reason of:

- Any law, ordinance or governmental regulation (including but not limited to building or zoning laws, ordinances, or regulations) restricting, regulating, prohibiting or relating (i) the occupancy, use, or enjoyment of the land; (ii) the character, dimensions or location of any improvement now or hereafter erected on the land; (iii) a separation in ownership or a change in the dimensions or area of the land or any parcel of which the land is or was a part; or (iv) environmental protection, or the effect of any violation of these laws, ordinances or governmental regulations, except to the extent that a notice of the enforcement thereof or a notice of a defect, lien, or encumbrance resulting from a violation or alleged violation affecting the land has been recorded in the public records at Date of Policy.
 - (b) Any governmental police power not excluded by (a) above, except to the extent that a notice of the exercise thereof or notice of a defect, lien or encumbrance resulting from a violation or alleged violation affecting the land has been recorded in the public records at Date of Policy.
- 2. Rights of eminent domain unless notice of the exercise thereof has been recorded in the public records at Date of Policy, but not excluding from coverage any taking which has occurred prior to Date of Policy which would be binding on the rights of a purchaser for value without knowledge.
- 3. Defects, liens, encumbrances, adverse claims or other matters:
 - (a) whether or not recorded in the public records at Date of Policy, but created, suffered, assumed or agreed to by the insured claimant;
 - (b) not known to the Company, not recorded in the public records at Date of Policy, but known to the insured claimant and not disclosed in writing to the Company by the insured claimant prior to the date the insured claimant became an insured under this policy;
 - (c) resulting in no loss or damage to the insured claimant;
 - (d) attaching or created subsequent to Date of Policy; or
 - (e) resulting in loss or damage which would not have been sustained if the insured claimant had paid value for the insured mortgage or for the estate or interest insured by this policy.
- 4. Unenforceability of the lien of the insured mortgage because of the inability or failure of the insured at Date of Policy, or the inability or failure of any subsequent owner of the indebtedness, to comply with the applicable doing business laws of the state in which the land is situated.
- 5. Invalidity or unenforceability of the lien of the insured mortgage, or claim thereof, which arises out of the transaction evidenced by the insured mortgage and is based upon usury or any consumer credit protection or truth in lending law.
- Any claim, which arises out of the transaction vesting in the insured the estate of interest insured by this policy or the transaction creating the interest of the insured lender, by reason of the operation of federal bankruptcy, state insolvency or similar creditors' rights laws.

EXCEPTIONS FROM COVERAGE - SCHEDULE B, PART I

This policy does not insure against loss or damage (and the Company will not pay costs, attorneys' fees or expenses) which arise by reason of:

- 1. Taxes or assessments which are not shown as existing liens by the records of any taxing authority that levies taxes or assessments on real property or by the public records.
 - Proceedings by a public agency which may result in taxes or assessments, or notices of such proceedings, whether or not shown by the records of such agency or by the public, records.
- 2. Any facts, rights, interests, or claims which are not shown by the public records but which could be ascertained by an inspection of the land or which may be asserted by persons in possession thereof.
- 3. Easements, liens or encumbrances, or claims thereof, not shown by the public records.
- 4. Discrepancies, conflicts in boundary lines, shortage in area, encroachments, or any other facts which a correct survey would disclose, and which are not shown by the public records.
- 5. (a) Unpatented mining claims; (b) reservations or exceptions in patents or in Acts authorizing the issuance thereof; (c) water rights, claims or title to water, whether or not the matters excepted under (a), (b) or (c) are shown by the public records.
- 6. Any lien or right to a lien for services, labor or material unless such lien is shown by the public records at Date of Policy.

CLTA/ALTA HOMEOWNER'S POLICY OF TITLE INSURANCE (12-02-13)

EXCLUSIONS

In addition to the Exceptions in Schedule B, You are not insured against loss, costs, attorneys' fees, and expenses resulting from:

- 1. Governmental police power, and the existence or violation of those portions of any law or government regulation concerning:
 - a. building;
 - b. zoning;
 - c. land use;

Page Number: 11

- d. improvements on the Land;
- e. land division; and
- f. environmental protection.

This Exclusion does not limit the coverage described in Covered Risk 8.a., 14, 15, 16, 18, 19, 20, 23 or 27.

- 2. The failure of Your existing structures, or any part of them, to be constructed in accordance with applicable building codes. This Exclusion does not limit the coverage described in Covered Risk 14 or 15.
- 3. The right to take the Land by condemning it. This Exclusion does not limit the coverage described in Covered Risk 17.
- 4. Risks:
 - a. that are created, allowed, or agreed to by You, whether or not they are recorded in the Public Records;
 - b. that are Known to You at the Policy Date, but not to Us, unless they are recorded in the Public Records at the Policy Date;
 - c. that result in no loss to You; or
 - d. that first occur after the Policy Date this does not limit the coverage described in Covered Risk 7, 8.e., 25, 26, 27 or 28.
- 5. Failure to pay value for Your Title.
- Lack of a right:
 - a. to any land outside the area specifically described and referred to in paragraph 3 of Schedule A; and
 - b. in streets, alleys, or waterways that touch the Land.
 - This Exclusion does not limit the coverage described in Covered Risk 11 or 21.
- The transfer of the Title to You is invalid as a preferential transfer or as a fraudulent transfer or conveyance under federal bankruptcy, state
 insolvency, or similar creditors' rights laws.
- 8. Contamination, explosion, fire, flooding, vibration, fracturing, earthquake, or subsidence.
- 9. Negligence by a person or an Entity exercising a right to extract or develop minerals, water, or any other substances.

LIMITATIONS ON COVERED RISKS

Your insurance for the following Covered Risks is limited on the Owner's Coverage Statement as follows: For Covered Risk 16, 18, 19, and 21 Your Deductible Amount and Our Maximum Dollar Limit of Liability shown in Schedule A. The deductible amounts and maximum dollar limits shown on Schedule A are as follows:

	Your Deductible Amount	Our Maximum Dollar Limit of Liability
Covered Risk 16:	1% of Policy Amount Shown in Schedule A or \$2,500 (whichever is less)	\$10,000
Covered Risk 18:	1% of Policy Amount Shown in Schedule A or \$5,000 (whichever is less)	\$25,000
Covered Risk 19:	1% of Policy Amount Shown in Schedule A or \$5,000 (whichever is less)	\$25,000
Covered Risk 21:	1% of Policy Amount Shown in Schedule A or \$2,500 (whichever is less)	\$5,000

2006 ALTA LOAN POLICY (06-17-06)

EXCLUSIONS FROM COVERAGE

The following matters are expressly excluded from the coverage of this policy, and the Company will not pay loss or damage, costs, attorneys' fees, or expenses that arise by reason of:

- (a) Any law, ordinance, permit, or governmental regulation (including those relating to building and zoning) restricting, regulating, prohibiting, or relating to
 - (i) the occupancy, use, or enjoyment of the Land;
 - (ii) the character, dimensions, or location of any improvement erected on the Land;
 - (iii) the subdivision of land; or
 - (iv) environmental protection;

or the effect of any violation of these laws, ordinances, or governmental regulations. This Exclusion 1(a) does not modify or limit the coverage provided under Covered Risk 5.

- (b) Any governmental police power. This Exclusion 1(b) does not modify or limit the coverage provided under Covered Risk 6.
- 2. Rights of eminent domain. This Exclusion does not modify or limit the coverage provided under Covered Risk 7 or 8.
- 3. Defects, liens, encumbrances, adverse claims, or other matters
 - (a) created, suffered, assumed, or agreed to by the Insured Claimant;
 - (b) not Known to the Company, not recorded in the Public Records at Date of Policy, but Known to the Insured Claimant and not disclosed in writing to the Company by the Insured Claimant prior to the date the Insured Claimant became an Insured under this policy;

Page Number: 12

- (c) resulting in no loss or damage to the Insured Claimant;
- (d) attaching or created subsequent to Date of Policy (however, this does not modify or limit the coverage provided under Covered Risk 11, 13, or 14); or
- (e) resulting in loss or damage that would not have been sustained if the Insured Claimant had paid value for the Insured Mortgage.
- 4. Unenforceability of the lien of the Insured Mortgage because of the inability or failure of an Insured to comply with applicable doing-business laws of the state where the Land is situated.
- 5. Invalidity or unenforceability in whole or in part of the lien of the Insured Mortgage that arises out of the transaction evidenced by the Insured Mortgage and is based upon usury or any consumer credit protection or truth-in-lending law.
- 6. Any claim, by reason of the operation of federal bankruptcy, state insolvency, or similar creditors' rights laws, that the transaction creating the lien of the Insured Mortgage, is
 - (a) a fraudulent conveyance or fraudulent transfer, or
 - (b) a preferential transfer for any reason not stated in Covered Risk 13(b) of this policy.
- 7. Any lien on the Title for real estate taxes or assessments imposed by governmental authority and created or attaching between Date of Policy and the date of recording of the Insured Mortgage in the Public Records. This Exclusion does not modify or limit the coverage provided under Covered Risk 11(b).

The above policy form may be issued to afford either Standard Coverage or Extended Coverage. In addition to the above Exclusions from Coverage, the Exceptions from Coverage in a Standard Coverage policy will also include the following Exceptions from Coverage:

EXCEPTIONS FROM COVERAGE

[Except as provided in Schedule B - Part II,[t[or T]his policy does not insure against loss or damage, and the Company will not pay costs, attorneys' fees or expenses, that arise by reason of:

[PART I

[The above policy form may be issued to afford either Standard Coverage or Extended Coverage. In addition to the above Exclusions from Coverage, the Exceptions from Coverage in a Standard Coverage policy will also include the following Exceptions from Coverage:

- 1. (a) Taxes or assessments that are not shown as existing liens by the records of any taxing authority that levies taxes or assessments on real property or by the Public Records; (b) proceedings by a public agency that may result in taxes or assessments, or notices of such proceedings, whether or not shown by the records of such agency or by the Public Records.
- 2. Any facts, rights, interests, or claims that are not shown by the Public Records but that could be ascertained by an inspection of the Land or that may be asserted by persons in possession of the Land.
- 3. Easements, liens or encumbrances, or claims thereof, not shown by the Public Records.
- 4. Any encroachment, encumbrance, violation, variation, or adverse circumstance affecting the Title that would be disclosed by an accurate and complete land survey of the Land and not shown by the Public Records.
- 5. (a) Unpatented mining claims; (b) reservations or exceptions in patents or in Acts authorizing the issuance thereof; (c) water rights, claims or title to water, whether or not the matters excepted under (a), (b), or (c) are shown by the Public Records.
- 6. Any lien or right to a lien for services, labor or material unless such lien is shown by the Public Records at Date of Policy.

PART II

In addition to the matters set forth in Part I of this Schedule, the Title is subject to the following matters, and the Company insures against loss or damage sustained in the event that they are not subordinate to the lien of the Insured Mortgage:]

2006 ALTA OWNER'S POLICY (06-17-06)

EXCLUSIONS FROM COVERAGE

The following matters are expressly excluded from the coverage of this policy, and the Company will not pay loss or damage, costs, attorneys' fees, or expenses that arise by reason of:

- (a) Any law, ordinance, permit, or governmental regulation (including those relating to building and zoning) restricting, regulating, prohibiting, or relating to
 - (i) the occupancy, use, or enjoyment of the Land;
 - (ii) the character, dimensions, or location of any improvement erected on the Land;
 - (iii) the subdivision of land; or
 - (iv) environmental protection;

or the effect of any violation of these laws, ordinances, or governmental regulations. This Exclusion 1(a) does not modify or limit the coverage provided under Covered Risk 5.

- (b) Any governmental police power. This Exclusion 1(b) does not modify or limit the coverage provided under Covered Risk 6.
- 2. Rights of eminent domain. This Exclusion does not modify or limit the coverage provided under Covered Risk 7 or 8.
- 3. Defects, liens, encumbrances, adverse claims, or other matters
 - (a) created, suffered, assumed, or agreed to by the Insured Claimant;
 - (b) not Known to the Company, not recorded in the Public Records at Date of Policy, but Known to the Insured Claimant and not disclosed in writing to the Company by the Insured Claimant prior to the date the Insured Claimant became an Insured under this policy;

Page Number: 13

- (c) resulting in no loss or damage to the Insured Claimant;
- (d) attaching or created subsequent to Date of Policy (however, this does not modify or limit the coverage provided under Covered Risk 9 or 10): or
- (e) resulting in loss or damage that would not have been sustained if the Insured Claimant had paid value for the Title.
- 4. Any claim, by reason of the operation of federal bankruptcy, state insolvency, or similar creditors' rights laws, that the transaction vesting the Title as shown in Schedule A, is
 - (a) a fraudulent conveyance or fraudulent transfer, or
 - (b) a preferential transfer for any reason not stated in Covered Risk 9 of this policy.
- 5. Any lien on the Title for real estate taxes or assessments imposed by governmental authority and created or attaching between Date of Policy and the date of recording of the deed or other instrument of transfer in the Public Records that vests Title as shown in Schedule A.

The above policy form may be issued to afford either Standard Coverage or Extended Coverage. In addition to the above Exclusions from Coverage, the Exceptions from Coverage in a Standard Coverage policy will also include the following Exceptions from Coverage:

EXCEPTIONS FROM COVERAGE

This policy does not insure against loss or damage, and the Company will not pay costs, attorneys' fees or expenses, that arise by reason of: [The above policy form may be issued to afford either Standard Coverage or Extended Coverage. In addition to the above Exclusions from Coverage, the Exceptions from Coverage in a Standard Coverage policy will also include the following Exceptions from Coverage:

- 1. (a) Taxes or assessments that are not shown as existing liens by the records of any taxing authority that levies taxes or assessments on real property or by the Public Records; (b) proceedings by a public agency that may result in taxes or assessments, or notices of such proceedings, whether or not shown by the records of such agency or by the Public Records.
- 2. Any facts, rights, interests, or claims that are not shown by the Public Records but that could be ascertained by an inspection of the Land or that may be asserted by persons in possession of the Land.
- 3. Easements, liens or encumbrances, or claims thereof, not shown by the Public Records.
- 4. Any encroachment, encumbrance, violation, variation, or adverse circumstance affecting the Title that would be disclosed by an accurate and complete land survey of the Land and not shown by the Public Records.
- 5. (a) Unpatented mining claims; (b) reservations or exceptions in patents or in Acts authorizing the issuance thereof; (c) water rights, claims or title to water, whether or not the matters excepted under (a), (b), or (c) are shown by the Public Records.
- 6. Any lien or right to a lien for services, labor or material unless such lien is shown by the Public Records at Date of Policy.
- 7. [Variable exceptions such as taxes, easements, CC&R's, etc. shown here.]

ALTA EXPANDED COVERAGE RESIDENTIAL LOAN POLICY (07-26-10)

EXCLUSIONS FROM COVERAGE

The following matters are expressly excluded from the coverage of this policy, and the Company will not pay loss or damage, costs, attorneys' fees, or expenses that arise by reason of:

- (a) Any law, ordinance, permit, or governmental regulation (including those relating to building and zoning) restricting, regulating, prohibiting, or relating to
 - (i) the occupancy, use, or enjoyment of the Land;
 - (ii) the character, dimensions, or location of any improvement erected on the Land;
 - (iii) the subdivision of land; or
 - (iv) environmental protection;

or the effect of any violation of these laws, ordinances, or governmental regulations. This Exclusion 1(a) does not modify or limit the coverage provided under Covered Risk 5, 6, 13(c), 13(d), 14 or 16.

- (b) Any governmental police power. This Exclusion 1(b) does not modify or limit the coverage provided under Covered Risk 5, 6, 13(c), 13(d), 14 or 16.
- 2. Rights of eminent domain. This Exclusion does not modify or limit the coverage provided under Covered Risk 7 or 8.
- 3. Defects, liens, encumbrances, adverse claims, or other matters
 - (a) created, suffered, assumed, or agreed to by the Insured Claimant;
 - (b) not Known to the Company, not recorded in the Public Records at Date of Policy, but Known to the Insured Claimant and not disclosed in writing to the Company by the Insured Claimant prior to the date the Insured Claimant became an Insured under this policy;
 - (c) resulting in no loss or damage to the Insured Claimant;
 - (d) attaching or created subsequent to Date of Policy (however, this does not modify or limit the coverage provided under Covered Risk 11, 16, 17, 18, 19, 20, 21, 22, 23, 24, 27 or 28); or
 - (e) resulting in loss or damage that would not have been sustained if the Insured Claimant had paid value for the Insured Mortgage.
- 4. Unenforceability of the lien of the Insured Mortgage because of the inability or failure of an Insured to comply with applicable doing-business laws of the state where the Land is situated.
- 5. Invalidity or unenforceability in whole or in part of the lien of the Insured Mortgage that arises out of the transaction evidenced by the Insured Mortgage and is based upon usury or any consumer credit protection or truth-in-lending law. This Exclusion does not modify or limit the coverage provided in Covered Risk 26.
- 6. Any claim of invalidity, unenforceability or lack of priority of the lien of the Insured Mortgage as to Advances or modifications made after the

Page Number: 14

Insured has Knowledge that the vestee shown in Schedule A is no longer the owner of the estate or interest covered by this policy. This Exclusion does not modify or limit the coverage provided in Covered Risk 11.

- 7. Any lien on the Title for real estate taxes or assessments imposed by governmental authority and created or attaching subsequent to Date of Policy. This Exclusion does not modify or limit the coverage provided in Covered Risk 11(b) or 25.
- 8. The failure of the residential structure, or any portion of it, to have been constructed before, on or after Date of Policy in accordance with applicable building codes. This Exclusion does not modify or limit the coverage provided in Covered Risk 5 or 6.
- 9. Any claim, by reason of the operation of federal bankruptcy, state insolvency, or similar creditors' rights laws, that the transaction creating the lien of the Insured Mortgage, is
 - (a) a fraudulent conveyance or fraudulent transfer, or
 - (b) a preferential transfer for any reason not stated in Covered Risk 27(b) of this policy.
- 10. Contamination, explosion, fire, flooding, vibration, fracturing, earthquake, or subsidence.
- 11 Negligence by a person or an Entity exercising a right to extract or develop minerals, water, or any other substances.



Privacy Notice

Effective: January 1, 2020

Notice Last Updated: January 1, 2020

This Privacy Notice describes how First American Financial Corporation and its subsidiaries and affiliates (together referred to as "First American," "we," "us," or "our") collect, use, store, and share your information. This Privacy Notice applies to information we receive from you offline only, as well as from third parties. For more information about our privacy practices, please visit https://www.firstam.com/privacy-policy/index.html. The practices described in this Privacy Notice are subject to applicable laws in the places in which we operate.

<u>What Type Of Information Do We Collect About You?</u> We collect both **personal** and **non-personal information** about and from you. **Personal information** is non-public information that can be used to directly or indirectly identify or contact you. **Non-personal information** is any other type of information.

<u>How Do We Collect Your Information?</u> We collect your **personal** and **non-personal information:** (1) directly from you; (2) automatically when you interact with us; and (3) from third parties, including business parties and affiliates.

How Do We Use Your Information? We may use your personal information in a variety of ways, including but not limited to providing the services you have requested, fulfilling your transactions, comply with relevant laws and our policies, and handling a claim. We may use your **non-personal information** for any purpose.

<u>How Do We Share Your Personal Information?</u> We do not sell your **personal information** to nonaffiliated third parties. We will only share your **personal information**, including to subsidiaries, affiliates, and to unaffiliated third parties: (1) with your consent; (2) in a business transfer; (3) to service providers; and (4) for legal process and protection. If you have any questions about how First American shares your **personal information**, you may contact us at dataprivacy@firstam.com or toll free at 1-866-718-0097.

How Do We Secure Your Personal Information? The security of your **personal information** is important to us. That is why we take commercially reasonable steps to make sure your **personal information** is protected. We use our best efforts to maintain commercially reasonable technical, organizational, and physical safeguards, consistent with applicable law, to protect your **personal information**.

How Long Do We Keep Your Personal Information? We keep your **personal information** for as long as necessary in accordance with the purpose for which it was collected, our business needs, and our legal and regulatory obligations.

Your Choices We provide you the ability to exercise certain controls and choices regarding our collection, use, storage, and sharing of your **personal information**. In accordance with applicable law, your controls and choices. You can learn more about your choices, and exercise these controls and choices, by sending an email to dataprivacy@firstam.com or toll free at 1-866-718-0097.

International Jurisdictions: Our Products are hosted and offered in the United States of America (US), and are subject to US federal, state, and local law. If you are accessing the Products from another country, please be advised that you may be transferring your **personal information** to us in the US, and you consent to that transfer and use of your **personal information** in accordance with this Privacy Notice. You also agree to abide by the applicable laws of applicable US federal, state, and local laws concerning your use of the Products, and your agreements with us.

We may change this Privacy Notice from time to time. Any and all changes to this Privacy Notice will be reflected on this page, and where appropriate provided in person or by another electronic method. YOUR CONTINUED USE, ACCESS, OR INTERACTION WITH OUR PRODUCTS OR YOUR CONTINUED COMMUNICATIONS WITH US AFTER THIS NOTICE HAS BEEN PROVIDED TO YOU WILL REPRESENT THAT YOU HAVE READ AND UNDERSTOOD THIS PRIVACY NOTICE.

Contact Us dataprivacy@firstam.com or toll free at 1-866-718-0097.

© 2019 First American Financia	al Corporation and/or its affiliates	s. All rights reserved. NYSE:FAF



For California Residents

If you are a California resident, you may have certain rights under California law, including but not limited to the California Consumer Privacy Act of 2018 ("CCPA"). All phrases used in this section shall have the same meaning as those phrases are used under California law, including the CCPA.

Right to Know. You have a right to request that we disclose the following information to you: (1) the categories of **personal information** we have collected about or from you; (2) the categories of sources from which the **personal information** was collected; (3) the business or commercial purpose for such collection and/or disclosure of your personal information; (4) the categories of third parties with whom we have shared your **personal information**; and (5) the specific pieces of your **personal information** we have collected. To submit a verified request for this information, go to our online privacy policy at www.firstam.com/privacy-policy to submit your request or call toll-free at 1-866-718-0097. You may also designate an authorized agent to submit a request on your behalf by going to our online privacy policy at www.firstam.com/privacy-policy to submit your request or by calling toll-free at 1-866-718-0097 and submitting written proof of such authorization to dataprivacy@firstam.com.

<u>Right of Deletion</u>. You also have a right to request that we delete the **personal information** we have collected from you. This right is subject to certain exceptions available under the CCPA and other applicable law. To submit a verified request for deletion, go to our online privacy policy at www.firstam.com/privacy-policy to submit your request or call toll-free at 1-866-718-0097. You may also designate an authorized agent to submit a request on your behalf by going to our online privacy policy at www.firstam.com/privacy-policy to submit your request or by calling toll-free at 1-866-718-0097 and submitting written proof of such authorization to dataprivacy@firstam.com.

<u>Verification Process</u>. For either a request to know or delete, we will verify your identity before responding to your request. To verify your identity, we will generally match the identifying information provided in your request with the information we have on file about you. Depending on the sensitivity of the personal information requested, we may also utilize more stringent verification methods to verify your identity, including but not limited to requesting additional information from you and/or requiring you to sign a declaration under penalty of perjury.

Right to Opt-Out. We do not sell your personal information to third parties, and do not plan to do so in the future.

Right of Non-Discrimination. You have a right to exercise your rights under California law, including under the CCPA, without suffering discrimination. Accordingly, First American will not discriminate against you in any way if you choose to exercise your rights under the CCPA.

<u>Collection Notice</u>. The following is a list of the categories of personal information we may have collected about California residents in the twelve months preceding the date this Privacy Notice was last updated, including the business or commercial purpose for said collection, the categories of sources from which we may have collected the personal information, and the categories of third parties with whom we may have shared the personal information:

Categories of Personal Information Collected	The categories of personal information we have collected include, but may not be limited to: real name; signature; alias; SSN; physical characteristics or description, including protected characteristics under federal or state law; address; telephone number; passport number; driver's license number; state identification card number; IP address; policy number; file number; employment history; bank account number; credit card number; debit card number; financial account numbers; commercial information; internet or other electronic network activity; geolocation data; audio and visual information; professional or employment information; and inferences drawn from the above categories to create a profile about a consumer.
Categories of Sources	Categories of sources from which we've collected personal information include, but may not be limited to: the consumer directly; public records; governmental entities; non-affiliated third parties; social media networks; affiliated third parties
Business Purpose for Collection	The business purposes for which we've collected personal information include, but may not be limited to: completing a transaction for our Products; verifying eligibility for employment; facilitating employment; performing services on behalf of affiliated and non-affiliated third parties; debugging to identify and repair errors that impair existing intended functionality on our Websites, Applications, or Products; protecting against malicious, deceptive, fraudulent, or illegal activity

© 2019 First American Financial Corporation and/or its affiliates. All rights reserved. NYSE:FAF



Categories of Third Parties Shared

The categories of third parties with whom we've shared **personal information** include, but may not be limited to: advertising networks; internet service providers; data analytics providers; service providers; government entities; operating systems and platforms; social media networks; non-affiliated third parties; affiliated third parties

Categories of Personal Information We Have Sold In The Past Year. We have not sold any personal information of California residents to any third party in the twelve months preceding the date this Privacy Notice was last updated.

Categories of Personal Information Disclosed For A Business Purpose In The Past Year. The following is a list of the categories of **personal information** of California residents we may have disclosed for a business purpose in the 12 months preceding the date this Privacy Notice was last updated: The categories of personal information we have collected include, but may not be limited to: real name; signature; alias; SSN; physical characteristics or description, including protected characteristics under federal or state law; address; telephone number; passport number; driver's license number; state identification card number; IP address; policy number; file number; employment history; bank account number; credit card number; debit card number; financial account numbers; commercial information; internet or other electronic network activity; geolocation data; audio and visual information; professional or employment information; and inferences drawn from the above categories to create a profile about a consumer.

CITY OF VISALIA SITE PLAN REVIEW APPLICATION

- Additional information and assistance in filling out this application can be found at the City of Visalia website (www.visalia.city) or by calling (559) 713-4440-



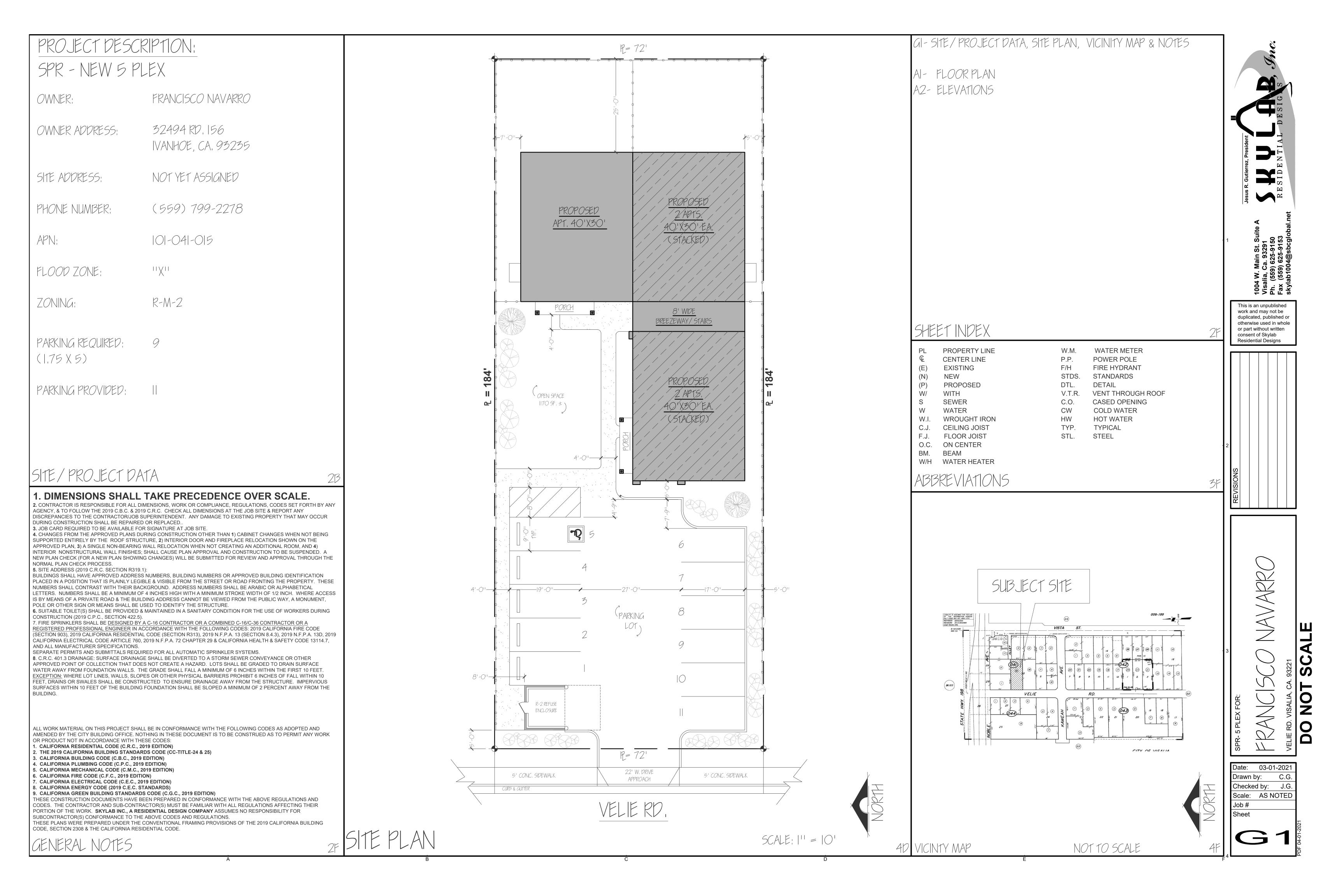
This application MUST be filled out in its entirety and submitted with an acceptable site plan (see site plan minimum requirements & submittal details on Page 2). Failure to provide all requested information may result in rejection of your application and exclusion from the Site Plan Review agenda.

- Site Plan Review meetings are held on Wednesdays at 9am at City Hall East - 315 E Acequia Ave - Applicant(s) or Representative(s) must be present -

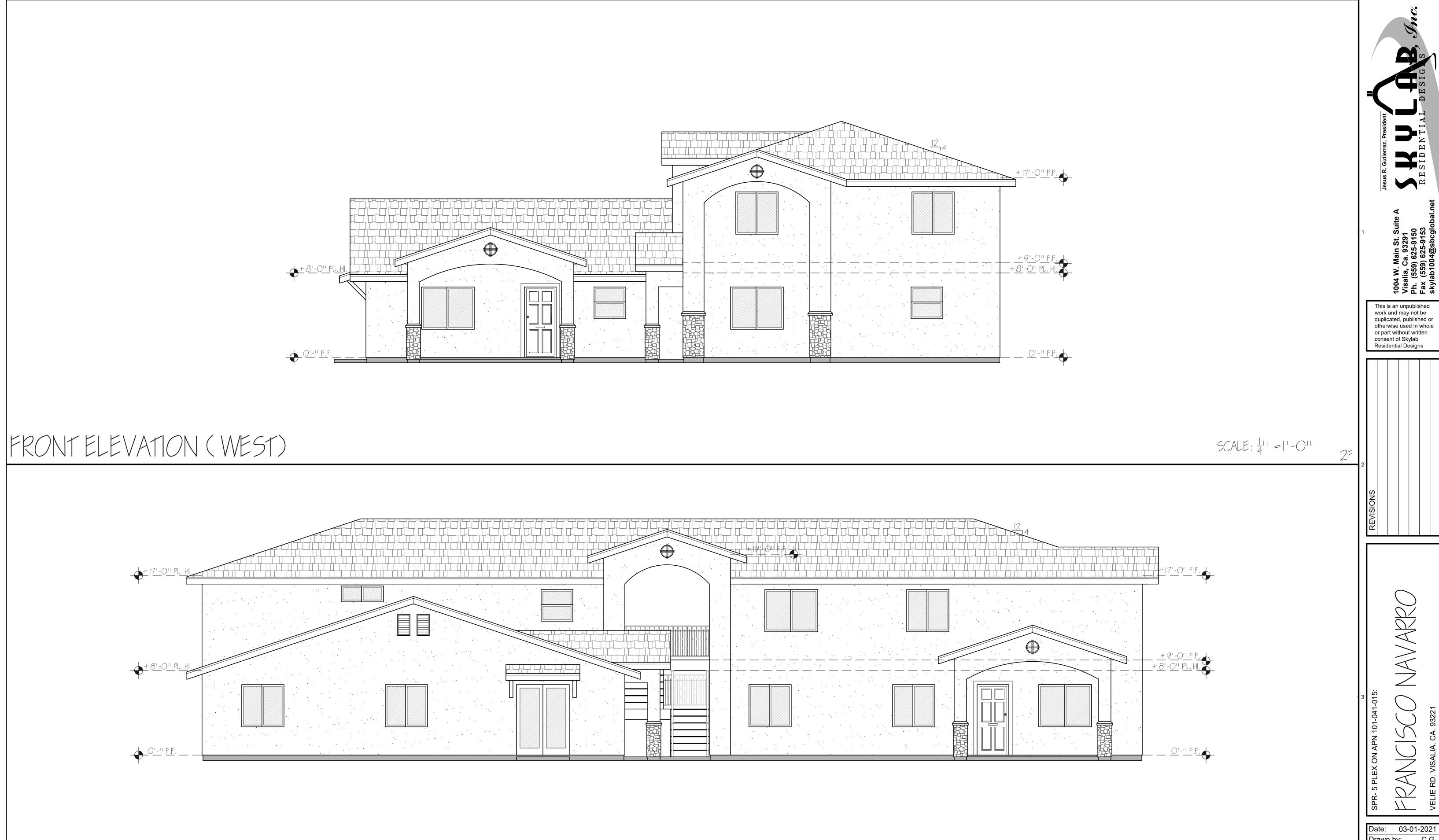
- Application submittal deadline is 4pm on Thursdays to be schedule	ed for the next available meeting -			
Project/Business Name: multifamily peoplet Project Description: FIVE Plex Apgy ments BLDG Date: 3/31/21				
Site Plan Review Resubmittal: Yes No No If Resubmittal, Previous Site Plan Review Number:				
Property Owner: FRANCISCO NAVAPRO	Property Owner: FRANCISCO NAVARRO			
Applicant(s) Name: FRANCISCO NAVARRO/JESSUS GUTIENVEZ KULAS.				
Project Address/Location: Along Velie/Rd to of 198				
Assessor Parcel Number: 101-041-015				
Parcel Size (Acreage or Square Feet): 13, 862 4.F. Building or Su	ite Square Footage:			
Are There Any Proposed Building Modifications: Yes No	THIS AREA FOR CITY STAFF USE ONLY			
Estimated Cost of Modifications to Building:	Date Received: 03/31/2021			
Describe All Proposed Building Modifications:	SPR Agenda: 04/07/2021 Item No.			
all new Construction	Zone: R-M-2 SPR No. 21-058			
all then correspond	Historic District: Yes No (X)			
	Flood Zone: X X AE X/AE			
A SEPARATE, DETAILED OPERATIONAL STATEMENT IS HIGHLY RE				
Existing/Prior Building Use:				
Proposed Building Use: NEW ARTMAN BLOG				
Days of Week In Operation (Circle): Su M T W Th F Sa	Proposed Hours of Operation:			
	posed			
, , , , , , , , , , , , , , , , , , , ,	posed			
Predicted Peak Operating Hour:				
Describe Any Truck Delivery Schedule & Operations:				
Describe Any Truck Delivery Schedule & Operations: Please Identify Any Unique or Specific Traffic Patterns That Will Require Accommodations (Provide Separate Attachment if Necessary):				
Please Identify Any Unique or Specific Traffic Patterns That Will Require Accommodations For Operations, Customers, or Employees				
(Provide Separate Attachment if Necessary):				
Describe Any Special Events Planned for the Facility:				
				
Page 1 of 2 - Application continues on bac	k of this page			

	SITE PLAN MINIMUM REQUIREMENTS					
ENTS	Submit a digital copy of the site plan(s) and completed application on a flash drive or equivalent (PDF format preferred, hard paper copies not accepted).					
REME	⇒ Digital copies must be clear, legible, and on a layout sized appropriately to convey all necessary project information.					
SITE PLAN REQUIREMENTS	Site plan shall provide for and indicate all of the following: North arrow All existing & proposed site features All existing & proposed site features Bite dimensions, including building Existing and proposed fencing at site Public improvements (curbs, sidewalks, utility poles, hydrants, street lights, etc.) Site plan shall provide for and indicate all of the following: Existing & proposed structures Accessible path of travel from ADA stall Accessible path of travel from ADA stall Location and width of drive approaches to site Existing & proposed landscaping utility poles, hydrants, street lights, etc.) Parking stalls (include ADA) Tentative maps shall adhere to requirements of Visalia Municipal Code Section 16					
REQUIRED SIGNATURE	Applicant Information (Final comments will be mailed to the name and address provided below) Name: JESUS (LUTERIES GLUBS Signature of Owner or Authorized Agent* Address: 1004 W. M.Z.M.J. & A. Owner City, State, Zip Lubula, CA. Date Phone: 130 280 - 0909 Email: Succession of the "Agency Authorization" information below must be completed for this application to be considered acceptable.					
	AGENCY AUTHORIZATION OWNER: I, Grawasio Navas, declare as follows; I am the owner of certain real property bearing assessor's parcel number (APN):					
AGENCY AUTHORIZATION FORM	AGENT: I designate					
AGEN	Owner Mailing Address Owner Phone Number Signature of Agent Signature of Agent					

Page 2 of 2







SIDE ELEVATION (NORTH)

 $SCALE: \frac{1}{4}II = II - OII$

Date: 03-01-2021 Drawn by: C.G. Checked by: J.G.
Scale: AS NOTED