## PLANNING COMMISSION AGENDA

CHAIRPERSON:
Marvin Hansen



VICE CHAIRPERSON:
Adam Peck

COMMISSIONERS: Mary Beatie, Chris Gomez, Chris Tavarez, Adam Peck, Marvin Hansen

#### **MONDAY, MAY 22, 2023**

VISALIA COUNCIL CHAMBERS
LOCATED AT 707 W. ACEQUIA AVENUE, VISALIA, CA

**MEETING TIME: 7:00 PM** 

- 1. CALL TO ORDER -
- 2. THE PLEDGE OF ALLEGIANCE -
- 3. CITIZEN'S COMMENTS This is the time for citizens to comment on subject matters that are not on the agenda but are within the jurisdiction of the Visalia Planning Commission. You may provide comments to the Planning Commission at this time, but the Planning Commission may only legally discuss those items already on tonight's agenda.
  - The Commission requests that a five (5) minute time limit be observed for Citizen Comments. You will be notified when your five minutes have expired.
- 4. CHANGES OR COMMENTS TO THE AGENDA -
- 5. CONSENT CALENDAR All items under the consent calendar are to be considered routine and will be enacted by one motion. For any discussion of an item on the consent calendar, it will be removed at the request of the Commission and made a part of the regular agenda.
  - a. Time Extension Request for Sycamore Heights Tentative Subdivision Map No. 5577.
- 6. PUBLIC HEARING Josh Dan, Senior Planner

Conditional Use Permit No. 2023-16: A request by Kaylah Gonzales to establish a medical and wellness spa in an existing 1,246 square foot tenant space of an existing office building in the P-AO (Professional / Administrative Office) zone. The site is located at 2336 West Sunnyside Avenue, Suite C (APN: 121-100-089). The project is Categorically Exempt from the California Environmental Quality Act (CEQA) pursuant to CEQA Guidelines Section 15301, Categorical Exemption No. 2023-28.

#### 7. PUBLIC HEARING - Josh Dan, Senior Planner

- a. Tentative Parcel Map No. 2023-03: A request by Hal Sousa to divide an 18,516 sq. ft. parcel into three lots for residential use, in the R-1-5 (Single-Family Residential) Zone. The project site is located at 119 West Houston Avenue. (APN: 094-055-003). The project is Categorically Exempt from the California Environmental Quality Act (CEQA) pursuant to CEQA Guidelines Section 15315, Categorical Exemption No. 2023-18.
- b. Variance No. 2023-01: A request by Hal Sousa to allow a variance to building setback standards for a property located in the R-1-5 (Single Family Residential, 5,000 sq. ft. minimum site area) Zone. The project site is located at 119 West Houston Avenue (APN: 094-055-003). The project is Categorically Exempt from the California Environmental Quality Act (CEQA) pursuant to CEQA Guidelines Section 15301, Categorical Exemption No. 2023-18.

#### 8. PUBLIC HEARING – Paul Bernal, Director / City Planner

- a. Tentative Parcel Map No. 2023-05: A request by 4Creeks, Inc. to subdivide one 16.03-acre parcel of C-MU (Commercial Mixed Use), R-M-2 (Multi-Family Residential 3,000 square feet per unit) and R-M-3 (Multi-Family Residential 1,500 square feet per unit) zoned property into four parcels for financing purposes. The 16.03-acre site is located on the south side of West Glendale Avenue between North Dinuba Boulevard and future North Santa Fe Street (APN: 079-071-030). The project is Categorically Exempt from the California Environmental Quality Act (CEQA) pursuant to CEQA Guidelines Section 15315, Categorical Exemption No. 2023-24.
- b. Conditional Use Permit No. 2023-17: A request by 4Creeks, Inc. to establish a parcel with less than the minimum five-acre requirement for a C-MU (Commercial Mixed Use) zoned parcel associated with Tentative Parcel Map No. 2023-05. The C-MU zoned parcels are located on the south side of West Glendale Avenue between North Dinuba Boulevard and North Court Street (APN: 079-071-030). The project is Categorically Exempt from the California Environmental Quality Act (CEQA) pursuant to CEQA Guidelines Section 15305, Categorical Exemption No. 2023-24.

#### 9. PUBLIC HEARING – Paul Bernal, Director / City Planner

- a. Tentative Parcel Map No. 2023-06: A request by Legacy Construction to subdivide one 9.88-acre parcel of C-N (Neighborhood Commercial) and R-M-2 (Multi-Family Residential 3,000 square feet per unit) zoned property into three parcels and a Remainder for financing purposes. The 9.88-acre site is located on the northwest corner of East Houston Avenue and North Cain Street (APN: 098-200-070). The project is Categorically Exempt from the California Environmental Quality Act (CEQA) pursuant to CEQA Guidelines Section 15315, Categorical Exemption No. 2023-25.
- b. Conditional Use Permit No. 2023-18: A request by Legacy Construction to establish a parcel with less than the minimum five-acre requirement for a C-N (Neighborhood Commercial) zoned parcel associated with Tentative Parcel Map No. 2023-06. The 9.88-acre site is located on the northwest corner of East Houston Avenue and North Cain Street (APN: 098-200-070). The project is Categorically Exempt from the California Environmental Quality Act (CEQA) pursuant to CEQA Guidelines Section 15305, Categorical Exemption No. 2023-25.

#### 10. CITY PLANNER/ PLANNING COMMISSION DISCUSSION -

- a. Second Reading of Ordinance No. 2023-02, Agricultural Preservation Ordinance Update.
- b. Update on Work Session items Keeping of Chickens in COV.
- c. Housing Element Update.

The Planning Commission meeting may end no later than 11:00 P.M. Any unfinished business may be continued to a future date and time to be determined by the Commission at this meeting. The Planning Commission routinely visits the project sites listed on the agenda.

For Hearing Impaired – Call (559) 713-4900 (TTY) 48-hours in advance of the scheduled meeting time to request signing services.

Any written materials relating to an item on this agenda submitted to the Planning Commission after distribution of the agenda packet are available for public inspection in the City Office, 315 E. Acequia Visalia, CA 93291, during normal business hours.

#### **APPEAL PROCEDURE**

#### THE LAST DAY TO FILE AN APPEAL IS THURSDAY, JUNE 1, 2023, BEFORE 5 PM

According to the City of Visalia Zoning Ordinance Section 17.02.145 and Subdivision Ordinance Section 16.04.040, an appeal to the City Council may be submitted within ten days following the date of a decision by the Planning Commission. An appeal form with applicable fees shall be filed with the City Clerk at 220 N. Santa Fe, Visalia, CA 93291. The appeal shall specify errors or abuses of discretion by the Planning Commission, or decisions not supported by the evidence in the record. The appeal form can be found on the city's website <a href="https://www.visalia.city">www.visalia.city</a> or from the City Clerk.

THE NEXT REGULAR MEETING WILL BE HELD ON MONDAY, JUNE 12, 2023

#### REPORT TO CITY OF VISALIA PLANNING COMMISSION



**HEARING DATE:** May 22, 2023

PROJECT PLANNER: Josh Dan

Senior Planner, (559) 713-4003 E-mail: josh.dan@visalia.city

SUBJECT: Conditional Use Permit No. 2023-16: A request by Kaylah Gonzales to establish a

medical and wellness spa in an existing 1,246 square foot tenant space of an existing building in the O-PA (Professional/Administrative Office) Zone District. The site is located at 2336 West Sunnyside Avenue (APN: 121-100-089).

#### STAFF RECOMMENDATION

Staff recommends approval of Conditional Use Permit No. 2023-16, as conditioned, based upon the findings and conditions in Resolution No. 2023-25. Staff's recommendation is based on the project's consistency with the Visalia General Plan and the Zoning Ordinance.

#### RECOMMENDED MOTION

I move to approve Conditional Use Permit No. 2023-16, based on the findings and conditions in Resolution No. 2023-25.

#### PROJECT DESCRIPTION

Conditional Use Permit No. 2023-16 is a request by Kaylah Gonzalez to establish a wellness center within an existing building located at 2336 West Sunnyside Avenue. The use will occupy a 1,246 square foot tenant space within an existing 4,200 square foot building. The Operational Statement in Exhibit "A" details that the use will provide aesthetic and wellness services like botox, facials, and IV hydration. The operational statement further details that the proposed tenant will be one of three businesses in the building; the other two offering hearing aid and tax services. The Floor Plan in Exhibit "B" details that the tenant space will provide for a reception area, four office spaces used for consultation / treatment, storage, a restroom, and break area.

The hours of operation for the use will be 9:00 a.m. to 5:00 p.m., Monday through Friday. The use is detailed to operate by appointment only in 15-minute, 30-minute, and 2-hour appointment intervals. The operational statement shows that the facility will employ two people total, one full-time physician assistant and a part-time, remote, supervising physician.

#### **BACKGROUND INFORMATION**

General Plan Land Use Designation: Office

Zoning: O-PA (Professional/Administrative Office)

Surrounding Zoning and Land Use: North: O-PA – Office buildings in the same plaza

South: R-M-3 – Multi-family residences

East: O-PA – Office buildings in the same plaza

West: R-M-3 – Multi-family residences

Environmental Document Categorical Exemption No. 2023-28

Site Plan: Site Plan Review No. 2023-056

#### PROJECT EVALUATION

#### **Land Use Compatibility**

The wellness center has been identified by staff to be consistent with a day spa / cosmetician use. Day spas and cosmetician uses are considered conditionally permitted uses in the O-PA Zone and are allowed with approval of a Conditional Use Permit. The facility will be situated in an existing office complex, surrounded by urbanized development. The wellness center will not conflict with surrounding uses given sufficient on-site parking and lack of an activity resulting in excessive noise or environmental hazards. Adjacent uses are either commercial in nature or, when residential, oriented away from the use and separated by the existing block wall to the west and Sunnyside Avenue to the south.

#### Parking and Access

The parking requirement for a day spa / cosmetician is two parking spaces per workstation. Based on this requirement, the three workstations proposed in the operational statement and the potential receptionist, a total of seven parking spaces are required. As the applicant notes that there will be no more than two employees, requiring no more than six stalls at any given time, the use will not exceed its parking allotment. Thus, onsite parking will be sufficient to support demand. Additionally, the project site is part of a larger office complex which has not yet been built out and has an abundance of parking stalls onsite (as shown below).



#### **Environmental Review**

The requested action is considered Categorically Exempt under Section 15301 of the Guidelines for the Implementation of the California Environmental Quality Act (CEQA). (Categorical Exemption No. 2023-28).

#### RECOMMENDED FINDINGS

- 1. That the proposed project will not be detrimental to the public health, safety, or welfare, or materially injurious to properties or improvements in the vicinity.
- 2. That the proposed conditional use permit is consistent with the policies and intent of the General Plan and Zoning Ordinance. Specifically, the project is consistent with the required findings of Zoning Ordinance Section 17.38.110:
  - a. The proposed location of the conditional use permit is in accordance with the objectives of the Zoning Ordinance and the purposes of the zone in which the site is located.
  - b. The proposed location of the conditional use and the conditions under which it would be operated or maintained will not be detrimental to the public health, safety, or welfare, nor materially injurious to properties or improvements in the vicinity.
- 3. That the requested action is Categorically Exempt under Section 15301 of the Guidelines for the Implementation of the California Environmental Quality Act (Categorical Exemption No. 2023-28).

#### RECOMMENDED CONDITIONS OF APPROVAL

- 1. That the project be developed in substantial compliance and be consistent with the conditions of the Site Plan No. 2023-56.
- 2. That the site be developed in substantial compliance with the approved site plan and floor plan, as shown in Exhibits "A" and "B".
- 3. That the site shall operate in substantial compliance with the operational statement as stated in Exhibit "C".
- 4. That substantial changes to the site plan, floor plan, elevations, or operational statement may require an amendment to this Conditional Use Permit as determined through the Site Plan Review process.
- 5. That all building signage shall require a separate building permit.
- 6. That all other federal, state and city codes, ordinances and laws be met.

#### APPEAL INFORMATION

According to the City of Visalia Zoning Ordinance Section 17.02.145, an appeal to the City Council may be submitted within ten days following the date of a decision by the Planning Commission. An appeal with applicable fees shall be in writing and shall be filed with the City Clerk at 220 N. Santa Fe Street. The appeal shall specify errors or abuses of discretion by the Planning Commission, or decisions not supported by the evidence in the record. The appeal form can be found on the city's website <a href="https://www.visalia.city">www.visalia.city</a> or from the City Clerk.

#### Attachments:

- Related Plans & Policies
- Resolution No. 2023-25
- Exhibit "A" Site Plan
- Exhibit "B" Floor Plan
- Exhibit "C" Operational Statement
- Categorical Exemption No. 2023-28
- Site Plan Review Comments No. 2023-56
- General Land Use Plan Map
- Zoning Map
- Aerial Map
- Location Map

#### **RELATED PLANS AND POLICIES**

#### **Conditional Use Permits**

(Section 17.38)

#### 17.38.010 Purposes and powers.

In certain zones conditional uses are permitted subject to the granting of a conditional use permit. Because of their unusual characteristics, conditional uses require special consideration so that they may be located properly with respect to the objectives of the zoning ordinance and with respect to their effects on surrounding properties. In order to achieve these purposes and thus give the zone use regulations the flexibility necessary to achieve the objectives of this title, the planning commission is empowered to grant or deny applications for conditional use permits and to impose reasonable conditions upon the granting of such permits. (Prior code § 7525)

#### 17.38.020 Application procedures.

- A. Application for a conditional use permit shall be made to the planning commission on a form prescribed by the commission which shall include the following data:
- 1. Name and address of the applicant;
- 2. Statement that the applicant is the owner of the property or is the authorized agent of the owner;
- 3. Address and legal description of the property;
- 4. The application shall be accompanied by such sketches or drawings as may be necessary by the planning division to clearly show the applicant's proposal;
- 5. The purposes of the conditional use permit and the general description of the use proposed;
- 6. Additional information as required by the historic preservation advisory committee.
- B. The application shall be accompanied by a fee set by resolution of the city council sufficient to cover the cost of handling the application. (Prior code § 7526)

#### 17.38.030 Lapse of conditional use permit.

A conditional use permit shall lapse and shall become void twenty-four (24) months after the date on which it became effective, unless the conditions of the permit allowed a shorter or greater time limit, or unless prior to the expiration of twenty-four (24) months a building permit is issued by the city and construction is commenced and diligently pursued toward completion on the site which was the subject of the permit. A permit may be renewed for an additional period of one year; provided, that prior to the expiration of twenty-four (24) months from the date the permit originally became effective, an application for renewal is filed with the planning commission. The commission may grant or deny an application for renewal of a conditional use permit. In the case of a planned residential development, the recording of a final map and improvements thereto shall be deemed the same as a building permit in relation to this section. (Ord. 2001-13 § 4 (part), 2001: prior code § 7527)

#### 17.38.040 Revocation.

Upon violation of any applicable provision of this title, or, if granted subject to a condition or conditions, upon failure to comply with the condition or conditions, a conditional use permit shall be suspended automatically. The planning commission shall hold a public hearing within sixty (60) days, in accordance with the procedure prescribed in Section 17.38.080, and if not satisfied that the regulation, general provision or condition is being complied with, may revoke the permit or take such action as may be necessary to insure compliance with the regulation, general provision or condition. Appeals of the decision of the planning commission may be made to the city council as provided in Section 17.38.120. (Prior code § 7528)

#### 17.38.050 New application.

Following the denial of a conditional use permit application or the revocation of a conditional use permit, no application for a conditional use permit for the same or substantially the same conditional use on the same or substantially the same site shall be filed within one year from the date of denial or revocation of the permit unless such denial was a denial without prejudice by the planning commission or city council. (Prior code § 7530)

#### 17.38.060 Conditional use permit to run with the land.

A conditional use permit granted pursuant to the provisions of this chapter shall run with the land and shall continue to be valid upon a change of ownership of the site or structure which was the subject of the permit application subject to the provisions of Section 17.38.065. (Prior code § 7531)

#### 17.38.065 Abandonment of conditional use permit.

If the use for which a conditional use permit was approved is discontinued for a period of one hundred eighty (180) days, the use shall be considered abandoned and any future use of the site as a conditional use will require the approval of a new conditional use permit.

#### 17.38.070 Temporary uses or structures.

- A. Conditional use permits for temporary uses or structures may be processed as administrative matters by the city planner and/or planning division staff. However, the city planner may, at his/her discretion, refer such application to the planning commission for consideration.
- B. The city planner and/or planning division staff is authorized to review applications and to issue such temporary permits, subject to the following conditions:
- 1. Conditional use permits granted pursuant to this section shall be for a fixed period not to exceed thirty (30) days for each temporary use not occupying a structure, including promotional enterprises, or six months for all other uses or structures.
- 2. Ingress and egress shall be limited to that designated by the planning division. Appropriate directional signing, barricades, fences or landscaping shall be provided where required. A security officer may be required for promotional events.
- 3. Off-street parking facilities shall be provided on the site of each temporary use as prescribed in Section 17.34.020.
- 4. Upon termination of the temporary permit, or abandonment of the site, the applicant shall remove all materials and equipment and restore the premises to their original condition.
- 5. Opening and closing times for promotional enterprises shall coincide with the hours of operation of the sponsoring commercial establishment. Reasonable time limits for other uses may be set by the city planner and planning division staff.
- 6. Applicants for a temporary conditional use permit shall have all applicable licenses and permits prior to issuance of a conditional use permit.
- 7. Signing for temporary uses shall be subject to the approval of the city planner.
- 8. Notwithstanding underlying zoning, temporary conditional use permits may be granted for fruit and vegetable stands on properties primarily within undeveloped agricultural areas. In reviewing applications for such stands, issues of traffic safety and land use compatibility shall be evaluated and mitigation measures and conditions may be imposed to ensure that the stands are built and are operated consistent with appropriate construction standards, vehicular access and off-street parking. All fruits and vegetables sold at such stands shall be grown by the owner/operator or purchased by said party directly from a grower/farmer.
- C. The applicant may appeal an administrative decision to the planning commission. (Ord. 9605 § 30 (part), 1996: prior code § 7532)

#### 17.38.080 Public hearing--Notice.

- A. The planning commission shall hold at least one public hearing on each application for a conditional use permit.
- B. Notice of the public hearing shall be given not less than ten days nor more than thirty (30) days prior to the date of the hearing by mailing a notice of the time and place of the hearing to property owners within three hundred (300) feet of the boundaries of the area occupied or to be occupied by the use which is the subject of the hearing, and by publication in a newspaper of general circulation within the city. (Prior code § 7533)

#### 17.38.090 Investigation and report.

The planning staff shall make an investigation of the application and shall prepare a report thereon which shall be submitted to the planning commission. (Prior code § 7534)

#### 17.38.100 Public hearing--Procedure.

At the public hearing the planning commission shall review the application and the statement and drawing submitted therewith and shall receive pertinent evidence concerning the proposed use and the proposed conditions under which it would be operated or maintained, particularly with respect to the findings prescribed in Section 17.38.110. The planning commission may continue a public hearing from time to time as it deems necessary. (Prior code § 7535)

#### 17.38.110 Action by planning commission.

- A. The planning commission may grant an application for a conditional use permit as requested or in modified form, if, on the basis of the application and the evidence submitted, the commission makes the following findings:
- 1. That the proposed location of the conditional use is in accordance with the objectives of the zoning ordinance and the purposes of the zone in which the site is located;
- 2. That the proposed location of the conditional use and the conditions under which it would be operated or maintained will not be detrimental to the public health, safety or welfare, or materially injurious to properties or improvements in the vicinity.
- B. A conditional use permit may be revocable, may be granted for a limited time period, or may be granted subject to such conditions as the commission may prescribe. The commission may grant conditional approval for a permit subject to the effective date of a change of zone or other ordinance amendment.
- C. The commission may deny an application for a conditional use permit. (Prior code § 7536)\

#### 17.38.120 Appeal to city council.

The decision of the City planning commission on a conditional use permit shall be subject to the appeal provisions of Section 17.02.145. (Prior code § 7537) (Ord. 2006-18 § 6, 2007)

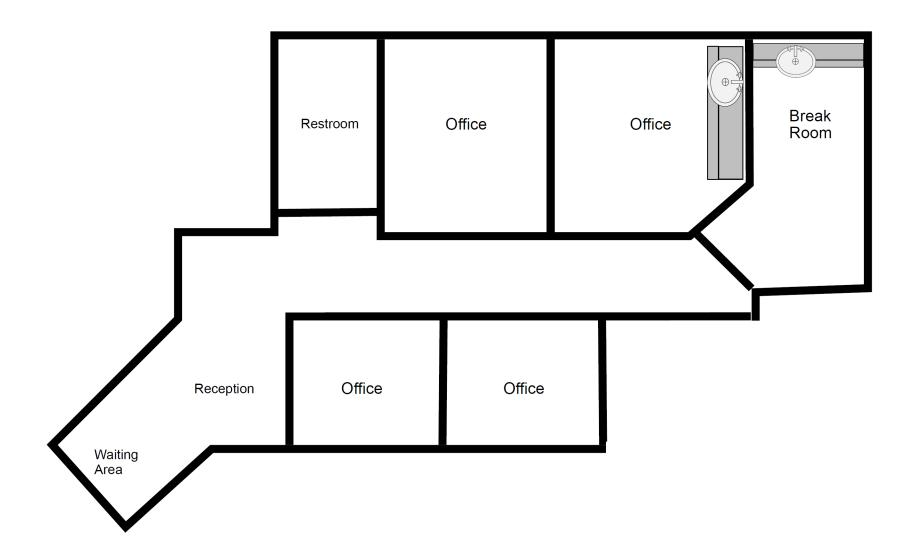
#### 17.38.130 Effective date of conditional use permit.

A conditional use permit shall become effective immediately when granted or affirmed by the council, or upon the sixth working day following the granting of the conditional use permit by the planning commission if no appeal has been filed. (Prior code § 7539)

# Site Plan



**EXHIBIT "A"** 



**EXHIBIT "B"** 



Revised Operational Statement for Perfekt Union Location: 2336 W sunnyside Ave Suite "C" Visalia CA 93277

Perfekt Union was established in Aug 2022 but has yet to offer professional services to the public. We identify as a small business that specializes in medical aesthetics and wellness, professional services are offered by Kaylah B Gonzales PA-C , Nationally Certified Physician Assistant, with Medical Director and Supervising Physician- Dr. Kyon Amiel Hood M.D who also is certified in aesthetics and wellness practices.

Aesthetic services being- the practice of improving the aesthetic appearance with minimally invasive treatments such as neurotoxin (also known as botox), Dermal Fillers, Facials and Microneedling.

Wellness services being- the practice of overall wellness with dietary counseling, IV hydration, medical weight-loss medications with eventual offerings of hormone assessment and balance/replacement.

Currently the building is split between 3 suites- A,B,C

Suite A offers Hearing Aide services, Suite B offers tax service, Suite C currently vacant used to offer Insurance services.

The building in total is 4200 square feet, but Perfekt Union will only be occupying Suite C which is 1246 Square feet. Within that 1246 square feet there is a reception area- one restroom and 5 separate offices.

The intended operation schedule would be: Monday through Friday 9am to 5pm

Currently Perfekt Union has only 2 employees total- 1 employee who will be working full-time on the premises- the physician assistant who will be providing all the services, the second employee is the supervising physician who will be working remotely, with probable trips quarterly in office. The business could gain a receptionist if it is needed but there is none as of current. There are no plans to add any further staff at this time. Although this building has 5 Rooms to operate services out of, one will be a storage room for supplies and equipment and another will be an administrative office. The physician Assistant will operate services with clients out of the 3 remaining rooms.

The Practice will operate on an appointment-only basis with the most minimal appointment times being 15 minutes, while the gross of most appointments will be 30 minutes to 2 hour appointment times. This can take the traffic throughout the day to be from 4-30 clients per 8 hour work day. In my 4 years of experience the average in this industry for a normal day consists of 10-20 clients per day in an 8 hour working period.

I will have my personal use vehicle on the premises when operating during business hours but there will be no storage of any company vehicle.

If you have any additional questions or concerns of the above please feel free to reach out to me anytime.

Kaylah B Gonzales PA-C Perkeft Union Physician Assistant Inc. 559-731-7683 perfektunionaesthetics@gmail.com

# Environmental Document No. 2023-28 NOTICE OF EXEMPTION

City of Visalia 315 E. Acequia Ave. Visalia, CA 93291

To: County Clerk County of Tulare County Civic Center Visalia, CA 93291-4593 Conditional Use Permit No. 2023-16 **PROJECT TITLE** 2336 W. Sunnyside Ave. **PROJECT LOCATION** Visalia Tulare COUNTY **PROJECT LOCATION - CITY** A request to establish a cosmetician wellness center within the O-PA (Professional/Administrative Office) Zone. **DESCRIPTION - Nature, Purpose, & Beneficiaries of Project** City of Visalia, 315 E. Acequia Avenue, Visalia CA 93291, (559) 713-4003, josh.dan@visalia.city NAME OF LEAD/PUBLIC AGENCY APPROVING PROJECT Kaylah Gonzales, 6230 W. Wren Ct., Visalia CA 93291, 559-731-7683 NAME AND ADDRESS OF APPLICANT CARRYING OUT PROJECT Kaylah Gonzales, 6230 W. Wren Ct., Visalia CA 93291, 559-731-7683 NAME AND ADDRESS OF AGENT CARRYING OUT PROJECT **EXEMPT STATUS**: (Check one) Ministerial - Section 15073 Emergency Project - Section 15071 Categorical Exemption - State type and Section number: Section 15301 Statutory Exemptions- State code number: Section 15301 is appropriate as the project is located within an existing building, in a highly urbanized area. No physical changes to the building are proposed. REASON FOR PROJECT EXEMPTION Josh Dan, Senior Planner (559) 713-4003 **CONTACT PERSON** AREA CODE/PHONE DATE **Brandon Smith, Senior Planner ENVIRONMENTAL COORDINATOR** 

# City of Visalia

315 E. Acequia Ave., Visalia, CA 93291



# Site Plan Review

May 12, 2023

#### Site Plan Review No. 2023-056:

Pursuant to Zoning Ordinance Chapter 17.28 the Site Plan Review process has found that your application complies with the general plan, municipal code, policies, and improvement standards of the city. A copy of each Departments/Divisions comments that were discussed with you at the Site Plan Review meeting are attached to this document.

Based upon Zoning Ordinance Section 17.28.070, this is your Site Plan Review determination. However, your project requires discretionary action as stated on the attached Site Plan Review comments. You may now proceed with filing discretionary applications to the Planning Division.

This is your Site Plan Review Permit; your Site Plan Review became effective **April 5**, **2023**. A site plan review permit shall lapse and become null and void one year following the date of approval unless, prior to the expiration of one year, a building permit is issued by the building official, and construction is commenced and diligently pursued toward completion.

If you have any questions regarding this action, please call the Community Development Department at (559) 713-4359.

Respectfully,

Paul Bernal

Community Development Director

315 E. Acequia Ave.

Visalia, CA 93291

#### Attachment(s):

Site Plan Review Comments

# City of Visalia

315 E. Acequia Ave., Visalia, CA 93291



# Planning Division

Tel: (559) 713-4359; Fax: (559) 713-4814

MEETING DATE

April 5, 2023

SITE PLAN NO.

2023-056

PARCEL MAP NO.

**SUBDIVISION** 

LOT LINE ADJUSTMENT NO.

Enclos review	sed for all con	your review are the com nments since they may ir	iments and decision npact your project.	ns of the Site Pla	an Review committee. Please	
	<b>RESUBMIT</b> Major changes to your plans are required. Prior to accepting construction drawings for building permit, your project must return to the Site Plan Review Committee for review of the revised plans.					
	During site plan design/policy concerns were identified, schedule a meeting with					
		Planning	Engineering prid	or to resubmittal	plans for Site Plan Review.	
		Solid Waste	Parks and Recr	eation	Fire Dept.	
$\boxtimes$	REVIS	SE AND PROCEED (	see below)			
		A revised plan addressi Off-Agenda Review and actions.	ing the Committee of approval prior to s	comments and re submitting for bu	evisions must be submitted for ilding permits or discretionary	
		Submit plans for a bu Monday through Friday	uilding permit betwo	een the hours of	of 9:00 a.m. and 4:00 p.m.,	
	$\boxtimes$	Your plans must be rev	iewed by:			
		CITY COUNCIL		REDEVE	LOPMENT	
		PLANNING COM	MISSION	PARK/RI	ECREATION	
		Conditional U	se Permit (CUP)			
		HISTORIC PRESE	ERVATION	OTHER -	- Lot Line Adjustment	
		ADDITIONAL CO	MMNTS:			

If you have any questions or comments, please call the Site Plan Review Hotline at (559) 713-4440 Site Plan Review Committee

#### SITE PLAN REVIEW COMMENTS

Josh Dan, Planning Division (559) 713-4003

Date: April 5, 2023

SITE PLAN NO: 2023-056
PROJECT TITLE: Perfekt Union

DESCRIPTION: Outpatient Medi-Spa offering aesthetic & wellness services

APPLICANT: Marc Nelson

PROP. OWNER: Carl Nelson Properties LLC LOCATION TITLE: 2336 W. Sunnyside Ave.

APN TITLE: 121-100-089

GENERAL PLAN: O ZONING: O-PA

#### Planning Division Recommendation:

Revise and Proceed

☐ Resubmit

#### **Project Requirements**

- Conditional Use Permit (CUP)
- Additional Information as Needed

#### PROJECT SPECIFIC INFORMATION: April 5, 2023

- 1. VMC Use Table 17.25.030, Line B3 lists Cosmeticians & Day Spas as a conditionally permitted use.
- 2. A complete CUP application will include detailed exhibits of the following:
  - a. Operational Statement
  - b. Site Plan
  - c. Floor Plan
- 3. These uses are prescribed parking in the VMC [Section 17.34.020(F)(9)] as two parking spaces for each work station (one for the employee and for the customer), with a minimum of four spaces.
- 4. Other information as needed.

#### Note:

1. The applicant shall contact the San Joaquin Valley Air Pollution Control District to verify whether additional permits are required through the District.

#### Sections of the Municipal Code to review:


17.20 Office Zones

17.34 Off-street parking and loading facilities


NOTE: Staff recommendations contained in this document are not to be considered support for a particular action or project unless otherwise stated in the comments. The comments found on this document pertain to the site plan submitted for review on the above referenced date. Any changes made to the plan submitted must be submitted for additional review.

Signature:





# City of Visalia Building: Site Plan Review Comments



NOTE: These are general comments and DO NOT constitute a complete plan check for your specific project Please refer to the applicable California Code & local ordinance for additional requirements.

	A building permit will be required.	For information call (559) 713-4444	
	Submit 1 digital set of professionally prepared plans and 1 set of calculations.	(Small Tenant Improvements)	
	Submit 1 digital set of plans prepared by an architect or engineer. Must comply with 2 light-frame construction or submit 1 digital set of engineered calculations.	016 California Building Cod Sec. 2308 for conventional	
	Indicate abandoned wells, septic systems and excavations on construction plans.		
	You are responsible to ensure compliance with the following checked items:  Meet State and Federal requirements for accessibility for persons with disabilities.		
	A path of travel, parking and common area must comply with requirements for access	for persons with disabilities.	
	All accessible units required to be adaptable for persons with disabilities.		
	Maintain sound transmission control between units minimum of 50 STC.		
	Maintain fire-resistive requirements at property lines.	**************************************	
	A demolition permit & deposit is required.	For information call (559) 713-4444	
	Obtain required permits from San Joaquin Valley Air Pollution Board.	For information call (661) 392-5500	
	Plans must be approved by the Tulare County Health Department.	For information call (559) 624-8011	
	Project is located in flood zone* Hazardous materials report.		
	Arrange for an on-site inspection. (Fee for inspection \$157.00)	For information call (559) 713-4444	
	School Development fees.		
	Park Development fee \$, per unit collected with building permits.		
	Additional address may be required for each structure located on the site.	For information call (559) 713-4320	
	Acceptable as submitted		
$\boxtimes$	No comments at this time		
	Additional comments: No IMPROVEMENT	13;	
	No FERMIT;		
	No COMMENTS		
		1 /	
	Pal	CARCIA 4 2 23	

Signature



Site Plan Comments
Visalia Fire Department
Corbin Reed, Fire Marshal
420 N. Burke
Visalia CA 93292
559-713-4272 office
prevention.division@visalia.city

Date April 4, 2023
Item # 2
Site Plan # 23056

APN: 121100089

- The Site Plan Review comments are issued as **general overview** of your project. With further details, additional requirements will be enforced at the Plan Review stage. Please refer to the 2022 California Fire Code (CFC), 2022 California Building Codes (CBC) and City of Visalia Municipal Codes.
- All fire detection, alarm, and extinguishing systems in existing buildings shall be maintained in an operative
  condition at all times and shall be replaced or repaired where defective. If building has been vacant for a
  significant amount of time the fire detection, alarm, and or extinguishing systems may need to be evaluated by a
  licensed professional. 2022 CFC 901.6
- Address numbers must be placed on the exterior of the building in such a position as to be clearly and plainly
  visible from the street. Numbers will be at least four inches (4") high and shall be of a color to contrast with
  their background. If multiple addresses are served by a common driveway, the range of numbers shall be posted
  at the roadway/driveway. 2022 CFC 505.1
- All hardware on exit doors, illuminated exit signs and emergency lighting shall comply with the 2022 California Fire Code. This includes all locks, latches, bolt locks, panic hardware, fire exit hardware and gates.
- Commercial dumpsters with 1.5 cubic yards or more shall not be stored or placed within 5 feet of combustible walls, openings, or a combustible roof eave line except when protected by a fire sprinkler system. 2022 CFC 304.3.3
- A **Knox Box key lock system** is required. Where access to or within a structure or area is restricted because of secured openings (doors and/or gates), a key box is to be installed in an approved location. Go to knoxbox.com to order and please allow adequate time for shipping and installation. 2022 CFC 506.1

Corbin Reed Fire Marshal



City of Visalia Police Department 303 S. Johnson St. Visalia, CA 93292 (559) 713-4370

Date:	4/5/23	
Item:	2	
Site Plan: SPR23056		
Name	: Agt. C. Sinatra	

#### **Site Plan Review Comments**

No Comment at this time.
Request opportunity to comment or make recommendations as to safety issues as plans are developed.
Public Safety Impact Fee: Ordinance No. 2001-11 Chapter 16.48 of Title 16 of the Visalia Municipal Code Effective date - August 17, 2001.
Impact fees shall be imposed by the City pursuant to this Ordinance as a condition of or in conjunction with the approval of a development project. "New Development or Development Project" means any new building, structure or improvement of any parcels of land, upon which no like building, structure of improvement previously existed. *Refer to Engineering Site Plan comments for fee estimation.
Not enough information provided. Please provide additional information pertaining to:
Territorial Reinforcement: Define property lines (private/public space).
Access Controlled/ Restricted etc.
lighting Concerns: Ample lighting to deter property crimes.
Traffic Concerns:
Surveillance Issues: Internal/External surveillance cameras to deter property crimes.
Line of Sight Issues:  Low perimeter shrubs to deter transients from setting up camps or loitering.
Other Concerns: Enroll/Participate in the Trespass Enforcement Program.

### **SITE PLAN REVIEW COMMENTS**

# CITY OF VISALIA TRAFFIC SAFETY DIVISION April 5, 2023

ITEM NO: 2

SITE PLAN NO: <u>SPR23056</u> PROJECT TITLE: Perfekt Union

DESCRIPTION: Outpatient Medi-Spa Offering Aesthetic & Wellness Services.

APPLICANT: Marc Nelson

OWNER: CARL NELSON PROPERTIES LLC

APN: 121100089

LOCATION: 2336 W SUNNYSIDE AVE U

#### THE TRAFFIC DIVISION WILL PROHIBIT ON-STREET PARKING AS DEEMED NECESSARY

	Leslie Blair
Addit	ional comments.
∟ Addit	ional Comments:
	Site Specific - Evaluate access points and provide documentation of conformance with COV standards. If noncomplying, provide explanation.  Traffic Impact Fee (TIF) Program - Identify improvments needed in concurrence with TIF.
	Trip Generation - Provide documentation as to concurrence with General Plan.
☐ Ac	dditional traffic information required (Non Discretionary)
□ Tra	affic Impact Analysis required (CUP)  Provide more traffic information such as  Ila may be required.  Depending on development size, characteristics, etc., a
☐ Co	onstruct drive approach per City Standards at time of development.
☐ Co	onstruct parking per City Standards PK-1 through PK-4 at time of development.
☐ Ins	stall Stop Signs at <i>local road intersection with collector/arterial</i> Locations.
☐ Ins	stall Street Name Blades at Locations at time of development.
☐ Ins	stall Street Light(s) per City Standards at time of development.
☐ Se	ee Previous Site Plan Comments
⊠ No	Comments

CITY OF VISALIA

#### **SOLID WASTE DIVISION** 336 N. BEN MADDOX VISALIA CA. 93291 713 - 4532 COMMERCIAL BIN SERVICE

## 23056

April 5, 2023

	No comments. April 5, 2023
XX	See comments below
	Revisions required prior to submitting final plans. See comments below.
XX	Resubmittal required. See comments below.
XX	Customer responsible for all cardboard and other bulky recyclables to be broken down before disposing of in recycle containers
	ALL refuse enclosures must be R-3 OR R-4
	Customer must provide combination or keys for access to locked gates/bins
	Type of refuse service not indicated.
	Location of bin enclosure not acceptable. See comments below.
	Bin enclosure not to city standards double.
	Inadequate number of bins to provide sufficient service. See comments below.
	Drive approach too narrow for refuse trucks access. See comments below.
	Area not adequate for allowing refuse truck turning radius of : Commercial 50 ft. outside 36 ft. inside; Residential 35 ft. outside, 20 ft. inside.
XX	Paved areas should be engineered to withstand a 55,000 lb. refuse truck.
	Bin enclosure gates are required
	Hammerhead turnaround must be built per city standards.
	Cul - de - sac must be built per city standards.
XX	Bin enclosures are for city refuse containers only. Grease drums or any other items are not allowed to be stored inside bin enclosures.
	Area in front of refuse enclosure must be marked off indicating no parking
	Enclosure will have to be designed and located for a STAB service (DIRECT ACCESS) with no less than 38' clear space in front of the bin, included the front concrete pad.
	Customer will be required to roll container out to curb for service.
	Must be a concrete slab in front of enclosure as per city standards, the width of the enclosure by ten(10) feet, minimum of six(6) inches in depth.
	Roll off compactor's must have a clearance of 3 feet from any wall on both sides and there must be a minimum of 53 feet clearance in front of the compactor to allow the truck enough room to provide service.
XX	City ordinance 8.28.120-130 (effective 07/19/18) requires contractor to contract with City for removal of construction debris unless transported in equipment owned by contractor or unless contracting with a franchise permittee for removal of debris utilizing roll-off boxes.
Comment	Customer to use the existing shared solid waste services assigned to this site. Customer to contact Solid Waste if additional services are needed.
	Jason Serpa, Solid Waste Manager, 559-713-4533  Edward Zuniga, Solid Waste Supervisor, 559-713-4338  Nathan Garza, Solid Waste, 559-713-4532

