PLANNING COMMISSION AGENDA

CHAIRPERSON:
Marvin Hansen



VICE CHAIRPERSON:
Adam Peck

COMMISSIONERS: Mary Beatie, Chris Gomez, Chris Tavarez, Adam Peck, Marvin Hansen

MONDAY, APRIL 10, 2023 VISALIA COUNCIL CHAMBERS LOCATED AT 707 W. ACEQUIA AVENUE, VISALIA, CA

MEETING TIME: 7:00 PM

- 1. CALL TO ORDER -
- 2. THE PLEDGE OF ALLEGIANCE -
- 3. CITIZEN'S COMMENTS This is the time for citizens to comment on subject matters that are not on the agenda but are within the jurisdiction of the Visalia Planning Commission. You may provide comments to the Planning Commission at this time, but the Planning Commission may only legally discuss those items already on tonight's agenda.
 - The Commission requests that a five (5) minute time limit be observed for Citizen Comments. You will be notified when your five minutes have expired.
- 4. CHANGES OR COMMENTS TO THE AGENDA -
- 5. CONSENT CALENDAR All items under the consent calendar are to be considered routine and will be enacted by one motion. For any discussion of an item on the consent calendar, it will be removed at the request of the Commission and made a part of the regular agenda.
 - No Items on the Consent Calendar
- 6. PUBLIC HEARING Cristobal Carrillo, Associate Planner

Tentative Parcel Map No. 2023-01: A request by Visalia Shirk, LLC, A California Limited Liability Company for a lot split to subdivide a 19-acre parcel into four parcels and a remainder, located within the R-M-2 (Multifamily Residential, 3,000 sq. ft. minimum site area) and I (Industrial) Zones. The property is located at 6710 West Doe Avenue, on the northeast corner of West Doe Avenue and North Shirk Street (APN: 077-530-065, 077-530-066, 077-740-001, 077-750-001). The project is Categorically Exempt from the California Environmental Quality Act (CEQA) pursuant to CEQA Guidelines Section 15315, Categorical Exemption No. 2023-02.

7. PUBLIC HEARING – Josh Dan, Senior Planner

Conditional Use Permit No. 2023-05: A request to establish a beauty salon in a 924 square foot office building in the O-C (Office Conversion) zone. The project site is located at 432 South Church Street (APN: 097-052-007). The project is Categorically Exempt from the California Environmental Quality Act (CEQA) pursuant to CEQA Guidelines Section 15301, Categorical Exemption No. 2023-08.

8. PUBLIC HEARING – Cristobal Carrillo, Associate Planner

Conditional Use Permit No. 2023-08: A request by Walter Deissler to convert an existing residence into a bed and breakfast inn, located within the R-1-5 (Single Family Residential, 5,000 square foot minimum site area) Zone. The project site is located at 513 North Encina Street (APN: 094-353-011). The project is Categorically Exempt from the California Environmental Quality Act (CEQA) pursuant to CEQA Guidelines Section 15301, Categorical Exemption No. 2023-07.

9. PUBLIC HEARING – Josh Dan, Senior Planner

Conditional Use Permit No. 2023-10: A request by the Visalia First Church to construct an electronic monument sign on a site zoned Q-P (Quasi Public). The project site is located at 3737 South Akers Street (APN: 119-100-027). The project is Categorically Exempt from the California Environmental Quality Act (CEQA) pursuant to CEQA Guidelines Section 15301, Categorical Exemption No. 2023-12.

10. PUBLIC HEARING - Josh Dan, Senior Planner

- a. Annexation No. 2022-06: A request by AW Engineering to annex a 6.77-acre parcel into the City limits of Visalia. Upon annexation the area would be zoned R-1-5 (Single Family Residential, 5,000 square foot minimum site area) and C (Conservation), which is consistent with the General Plan land use designations for this site. The project is located at 125 North Crenshaw Street, on the west side of Crenshaw Street between West Mineral King Avenue and West Oak Avenue (APN: 085-130-002). An Initial Study was prepared for this project, consistent with the California Environmental Quality Act (CEQA), which disclosed that environmental impacts are determined to be not significant and that Negative Declaration No. 2022-60 be adopted.
- b. Crenshaw Tentative Subdivision Map No. 5595: A request by AW Engineering to subdivide a 6.77-acre parcel into a 34-lot single-family residential subdivision with three out lots for block wall and landscaping purposes. The project is located at 125 North Crenshaw Street, on the west side of Crenshaw Street between West Mineral King Avenue and West Oak Avenue (APN: 085-130-002). An Initial Study was prepared for this project, consistent with the California Environmental Quality Act (CEQA), which disclosed that environmental impacts are determined to be not significant and that Negative Declaration No. 2022-60 be adopted.

11. CITY PLANNER/ PLANNING COMMISSION DISCUSSION -

- a. Committees and Commissions recognition event Wednesday April 12th at 5:00 pm.
- b. Planning Commission Interview Updates.

The Planning Commission meeting may end no later than 11:00 P.M. Any unfinished business may be continued to a future date and time to be determined by the Commission at this meeting. The Planning Commission routinely visits the project sites listed on the agenda.

For Hearing Impaired – Call (559) 713-4900 (TTY) 48-hours in advance of the scheduled meeting time to request signing services.

Any written materials relating to an item on this agenda submitted to the Planning Commission after distribution of the agenda packet are available for public inspection in the City Office, 315 E. Acequia Visalia, CA 93291, during normal business hours.

APPEAL PROCEDURE

THE LAST DAY TO FILE AN APPEAL IS THURSDAY, APRIL 20, 2023, BEFORE 5 PM

According to the City of Visalia Zoning Ordinance Section 17.02.145 and Subdivision Ordinance Section 16.04.040, an appeal to the City Council may be submitted within ten days following the date of a decision by the Planning Commission. An appeal form with applicable fees shall be filed with the City Clerk at 220 N. Santa Fe, Visalia, CA 93291. The appeal shall specify errors or abuses of discretion by the Planning Commission, or decisions not supported by the evidence in the record. The appeal form can be found on the city's website www.visalia.city or from the City Clerk.

THE NEXT REGULAR MEETING WILL BE HELD ON MONDAY, APRIL 24, 2023

REPORT TO CITY OF VISALIA PLANNING COMMISSION



HEARING DATE: April 10, 2023

PROJECT PLANNER: Josh Dan, Senior Planner

Phone No.: (559) 713-4003 E-mail: josh.dan@visalia.city

SUBJECT: Conditional Use Permit No. 2023-05: A request to establish a beauty salon in a

924 square foot office building in the O-C (Office Conversion) zone. The project

site is located at 432 South Church Street. (APN: 097-052-007).

STAFF RECOMMENDATION

The Historic Preservation Advisory Committee (HPAC) and staff recommend approval of Conditional Use Permit No. 2023-05 based on the findings and conditions in Resolution No. 2023-06. The recommendation is based on the conclusion that the request is consistent with the policies of the Visalia General Plan and Zoning Ordinance.

RECOMMENDED MOTION

I move to approve Conditional Use Permit No. 2023-05 based on the findings and conditions in Resolution No. 2023-06.

PROJECT DESCRIPTION

Conditional Use Permit No. 2023-05 is a request by Sonia Viruett to establish a beauty salon in an existing building located at 432 South Church Street. The use will occupy the entire 924 square foot building. The Floor Plan in Exhibit "B" details that the building layout will be divided into hair stations and eyelash application areas. Business tax records indicate the previous use of the site was a physical therapy office.

According to the Operational Statement in Exhibit "C", the facility will contain two employees, operating Monday through Saturday, 9:00 a.m. to 6:00 p.m. Additionally, all appointments are scheduled to reduce customer wait times and to reduce potential impacts to parking.

The project site is located within the Historic District and although the structure contains "Bungalow" style architecture, the structure is not listed on the Local Register of Historic Structures. Based on the site's location within the Historic District, review of the Conditional Use Permit is required by the Historic Preservation Advisory Committee (HPAC). The HPAC reviewed the proposal on February 22, 2023, and determined that the proposal was consistent with the Historic Preservation Element and Ordinance. An approval letter was issued providing conditions and recommending approval of the Conditional Use Permit request to the Visalia Planning Commission. The HPAC approval is included as Exhibit "D".

BACKGROUND INFORMATION

General Plan Land Use Designation: Office

Zoning: O-C (Office Conversion Zone)
Surrounding Zoning and Land Use: North: O-C / Beauty Salon

South: R-1-5 / Residential Duplex
East: O-C / Single Family Residential

West: R-1-5 & C-MU / S. Church St. – Single-family

Residential & Medical Office Complex

Environmental Document Categorical Exemption No. 2023-08

Site Plan: Site Plan Review No. 2023-014

RELATED PROJECTS

Historic Preservation Advisory Committee Item No. 2023-03: A request by Sonia Viruett for a Conditional Use Permit to establish a beauty salon and add a freestanding sign, located within the O-C (Office Conversion) Zone. The project site is located at 432 South Church Street (APN: 097-052-007). At its February 22, 2023, meeting the HPAC determined that the proposal would not be detrimental to the historic nature of the structure or the Historic District, and was consistent with the Historic Preservation Element and Ordinance. The Committee subsequently approved the physical alterations to the structure and recommended approval of the Conditional Use Permit to the Visalia Planning Commission. Conditions applied by the HPAC can be viewed in Exhibit "D".

PROJECT EVALUATION

Staff recommends approval of the Conditional Use Permit No. 2023-05, as conditioned, based on the project's consistency with the General Plan Land Use and the Zoning Ordinance.

Land Use Compatibility

The Visalia Zoning Matrix identifies uses such as Barbers, Hairstylists, and Cosmeticians as conditionally permitted within the O-C Zone, requiring submittal and approval of a Conditional Use Permit (CUP). Through the CUP process, potential impacts can be addressed thereby ensuring compatibility between the proposed use and existing surrounding uses.

A mixture of office, medical, salon, and service type uses are currently located within the vicinity of the project site, including an existing beauty salon situated directly to the north at 430 South Church Street. Parking needs for the use will be satisfied by the parking field depicted in Exhibit "A". Staff concludes that the proposed use will not have a negative impact on the project site and surrounding area.

Parking

Pursuant to Section 17.34.020.F.9, of the Visalia Municipal Code (VMC) salons are required to provide two parking spaces for each barber or beautician, with a minimum of four spaces. The Operational Statement (Exhibit "A") details that there will be two (2) employees on-site at any given time, requiring a minimum of four (4) parking stalls. The existing parking field, at the rear of the building, provides five (5) stalls, exceeding the minimum requirement for the salon. Staff has added Condition No. 5 for the Planning Commission's consideration that requires the parking field be re-striped to City standards prior to the business operating.

Historic Preservation Advisory Committee (HPAC) Review

The project site is located within the City's Historic District, but the building is not listed on the Local Register of Historic Structures. Per the Historic Preservation Ordinance, the HPAC may recommend approval, conditional approval, modification, or disapproval of an application based upon the expected impact of the proposed zoning action on the historic or architectural significance of the affected structure, neighborhood, or the entire Historic District. As such, the request to establish the salon at the project site was presented to the HPAC on February 22, 2023. In the report to the Committee, see Exhibit "D", staff detailed that there would be no physical changes to the building and that the site will remain aesthetically compatible with the surrounding Historic District.

The HPAC recommended the Planning Commission approve the Conditional Use Permit, subject to the conditions as noted in the attached HPAC staff report (see Exhibit "D"). However, staff is recommending Condition No. 2 as stated in the HPAC report be excluded as a condition of project approval for Conditional Use Permit No. 2023-05. Condition No. 2 of the HPAC report states, "That the applicant shall serve no more than two clients at any one time during operating hours listed within Exhibit "A".

Staff concludes that this condition will be satisfied with the inclusion of the Conditional Use Permit Condition No. 2 for the Planning Commission's consideration. Condition No. 2 states that the applicant shall "operate the business and use in substantial compliance with the site plan, floor plan, and operational statement" in Exhibits "A", "B", and "C", and HPAC approval with the exception of Condition No. 2 as noted in the HPAC staff report and approval letter in Exhibit "D". The operational statement notes that the operator of the business regulates the frequency of customer traffic by requiring appointments only (no walk-ins) and having only two hairstylists working within the business.

Environmental Review

The requested action is considered Categorically Exempt under Section 15301 of the Guidelines for the Implementation of the California Environmental Quality Act (CEQA). (Categorical Exemption No. 2023-08). Projects determined to meet this classification consist of the operation, repair, maintenance, permitting, leasing, licensing, or minor alteration of existing public or private structures, facilities, mechanical equipment, or topographical features, involving negligible or no expansion of the use beyond that existing at the time of the lead agency's determination. The types of "existing facilities" itemized in the Class 1 are not intended to be all-inclusive of the types of projects.

RECOMMENDED FINDINGS

- 1. That the proposed project will not be detrimental to the public health, safety, or welfare, or materially injurious to properties or improvements in the vicinity.
- 2. That the proposed conditional use permit is consistent with the policies and intent of the General Plan and Zoning Ordinance. Specifically, the project is consistent with the required findings of Zoning Ordinance Section 17.38.110:
 - a. The proposed location of the conditional use permit is in accordance with the objectives of the Zoning Ordinance and the purposes of the zone in which the site is located.
 - b. The proposed location of the conditional use and the conditions under which it would be operated or maintained will not be detrimental to the public health, safety, or welfare, nor materially injurious to properties or improvements in the vicinity.
- 3. That the Historic Preservation Advisory Committee has reviewed the proposal and recommended approval to the Planning Commission on the basis that it is consistent with the policies and intent of the Historic Preservation Element and Historic Preservation District Ordinance, and will not be injurious to the surrounding properties, the Historic District, or Local Register of Historic Structures.
- 4. That the project is considered Categorically Exempt under Section 15301 of the Guidelines for the Implementation of the California Environmental Quality Act (CEQA). (Categorical Exemption No. 2023-08).

RECOMMENDED CONDITIONS OF APPROVAL

- 1. That the site shall be developed consistent with the comments and conditions of the Site Plan Review Committee, as set forth under Site Plan No. 2023-14.
- 2. That the use shall be operated in substantial compliance with the site plan, floor plan, and operational statement, in Exhibits "A", "B", and "C", and the HPAC approval with the exception of Condition No. 2 as noted in the HPAC staff report and approval letter in Exhibit "D".
- 3. All new building signage shall require a separate building permit. The monument sign shall comply with the sign depiction provided to the HPAC for their review at their February 22, 2023 meeting.
- 4. That substantial changes to the site plan and/or operational plan, or an intensification of the use, may require evaluation by the Site Plan Review committee and/or an amendment to this Conditional Use Permit.
- 5. That the parking spaces be repainted and striped to city standards.
- 6. That all applicable federal, state and city laws, codes and ordinances be met.

APPEAL INFORMATION

According to the City of Visalia Zoning Ordinance Section 17.02.145, an appeal to the City Council may be submitted within ten days following the date of a decision by the Planning Commission. An appeal with applicable fees shall be in writing and shall be filed with the City Clerk at 220 North Santa Fe Street Visalia California. The appeal shall specify errors or abuses of discretion by the Planning Commission, or decisions not supported by the evidence in the record. The appeal form can be found on the city's website www.visalia.city or from the City Clerk.

Attachments:

- Related Plans and Policies
- Resolution No. 2023-06
- Exhibit "A" –Site Plan
- Exhibit "B" Floor Plan
- Exhibit "C" Operational Statement
- Exhibit "D" HPAC Report and Approval
- Site Plan Review No. 2023-014 Comments
- General Land Use Plan Map
- Zoning Map
- Aerial Map
- Location Map

NOTICE OF EXEMPTION

City of Visalia 315 E. Acequia Ave. Visalia, CA 93291

To: County Clerk County of Tulare County Civic Center Visalia, CA 93291-4593 Conditional Use Permit No. 2023-05 PROJECT TITLE 432 South Church Street (APN: 097-052-007) PROJECT LOCATION Tulare Visalia COUNTY **PROJECT LOCATION - CITY** A request to establish a beauty salon in a 924 square foot office building in the O-C (Office Conversion) zone. **DESCRIPTION - Nature, Purpose, & Beneficiaries of Project** City of Visalia NAME OF PUBLIC AGENCY APPROVING PROJECT Sonia Viruett, 5809 W. Perez Ave., Visalia, CA 93291, 559-302-8307 NAME AND ADDRESS OF APPLICANT CARRYING OUT PROJECT Same as above NAME AND ADDRESS OF AGENT CARRYING OUT PROJECT **EXEMPT STATUS:** (Check one) Ministerial - Section 15268 Emergency Project - Section 15269 Categorical Exemption - State type and Section number: Section 15301 Statutory Exemptions- State code number: A request to re-use an existing building, previously used for a physical therapist's office, as a beauty solan. Additionally, there are not proposed alterations or changes to the site or building. REASON FOR PROJECT EXEMPTION Josh Dan, Senior Planner (559) 713-4003 **CONTACT PERSON** AREA CODE/PHONE April 10, 2023 DATE **ENVIRONMENTAL COORDINATOR Brandon Smith, AICP**

Related Plans & Policies Conditional Use Permits (Section 17.38)

17.38.010 Purposes and powers

In certain zones conditional uses are permitted subject to the granting of a conditional use permit. Because of their unusual characteristics, conditional uses require special consideration so that they may be located properly with respect to the objectives of the zoning ordinance and with respect to their effects on surrounding properties. In order to achieve these purposes and thus give the zone use regulations the flexibility necessary to achieve the objectives of this title, the planning commission is empowered to grant or deny applications for conditional use permits and to impose reasonable conditions upon the granting of such permits. (Prior code § 7525)

17.38.020 Application procedures

- A. Application for a conditional use permit shall be made to the planning commission on a form prescribed by the commission which shall include the following data:
- 1. Name and address of the applicant;
- 2. Statement that the applicant is the owner of the property or is the authorized agent of the owner;
- 3. Address and legal description of the property;
- 4. The application shall be accompanied by such sketches or drawings as may be necessary by the planning division to clearly show the applicant's proposal;
- 5. The purposes of the conditional use permit and the general description of the use proposed;
- 6. Additional information as required by the historic preservation advisory committee.
- B. The application shall be accompanied by a fee set by resolution of the city council sufficient to cover the cost of handling the application. (Prior code § 7526)

17.38.030 Lapse of conditional use permit

A conditional use permit shall lapse and shall become void twenty-four (24) months after the date on which it became effective, unless the conditions of the permit allowed a shorter or greater time limit, or unless prior to the expiration of twenty-four (24) months a building permit is issued by the city and construction is commenced and diligently pursued toward completion on the site which was the subject of the permit. A permit may be renewed for an additional period of one year; provided, that prior to the expiration of twenty-four (24) months from the date the permit originally became effective, an application for renewal is filed with the planning commission. The commission may grant or deny an application for renewal of a conditional use permit. In the case of a planned residential development, the recording of a final map and improvements thereto shall be deemed the same as a building permit in relation to this section. (Ord. 2001-13 § 4 (part), 2001: prior code § 7527)

17.38.040 Revocation

Upon violation of any applicable provision of this title, or, if granted subject to a condition or conditions, upon failure to comply with the condition or conditions, a conditional use permit shall be suspended automatically. The planning commission shall hold a public hearing within sixty (60) days, in accordance with the procedure prescribed in Section 17.38.080, and if not satisfied that the regulation, general provision or condition is being complied with, may revoke the permit or take such action as may be necessary to insure compliance with the regulation, general provision or condition. Appeals of the decision of the planning commission may be made to the city council as provided in Section 17.38.120. (Prior code § 7528)

17.38.050 New application

Following the denial of a conditional use permit application or the revocation of a conditional use permit, no application for a conditional use permit for the same or substantially the same conditional use on the same or substantially the same site shall be filed within one year from the date of denial or revocation of the permit unless such denial was a denial without prejudice by the planning commission or city council. (Prior code § 7530)

17.38.060 Conditional use permit to run with the land

A conditional use permit granted pursuant to the provisions of this chapter shall run with the land and shall continue to be valid upon a change of ownership of the site or structure which was the subject of the permit application subject to the provisions of Section 17.38.065. (Prior code § 7531)

17.38.065 Abandonment of conditional use permit

If the use for which a conditional use permit was approved is discontinued for a period of one hundred eighty (180) days, the use shall be considered abandoned and any future use of the site as a conditional use will require the approval of a new conditional use permit.

17.38.070 Temporary uses or structures

- A. Conditional use permits for temporary uses or structures may be processed as administrative matters by the city planner and/or planning division staff. However, the city planner may, at his/her discretion, refer such application to the planning commission for consideration.
- B. The city planner and/or planning division staff is authorized to review applications and to issue such temporary permits, subject to the following conditions:
- 1. Conditional use permits granted pursuant to this section shall be for a fixed period not to exceed thirty (30) days for each temporary use not occupying a structure, including promotional enterprises, or six months for all other uses or structures.
- 2. Ingress and egress shall be limited to that designated by the planning division. Appropriate directional signing, barricades, fences or landscaping shall be provided where required. A security officer may be required for promotional events.
- 3. Off-street parking facilities shall be provided on the site of each temporary use as prescribed in Section 17.34.020.
- 4. Upon termination of the temporary permit, or abandonment of the site, the applicant shall remove all materials and equipment and restore the premises to their original condition.
- 5. Opening and closing times for promotional enterprises shall coincide with the hours of operation of the sponsoring commercial establishment. Reasonable time limits for other uses may be set by the city planner and planning division staff.
- 6. Applicants for a temporary conditional use permit shall have all applicable licenses and permits prior to issuance of a conditional use permit.
- 7. Signing for temporary uses shall be subject to the approval of the city planner.
- 8. Notwithstanding underlying zoning, temporary conditional use permits may be granted for fruit and vegetable stands on properties primarily within undeveloped agricultural areas. In reviewing applications for such stands, issues of traffic safety and land use compatibility shall be evaluated and mitigation measures and conditions may be imposed to ensure that the stands are built and are operated consistent with appropriate construction standards, vehicular access and off-street parking. All fruits and vegetables sold at such stands shall be grown by the owner/operator or purchased by said party directly from a grower/farmer.
- C. The applicant may appeal an administrative decision to the planning commission. (Ord. 9605 § 30 (part), 1996: prior code § 7532)

17.38.080 Public hearing--Notice

- A. The planning commission shall hold at least one public hearing on each application for a conditional use permit.
- B. Notice of the public hearing shall be given not less than ten days nor more than thirty (30) days prior to the date of the hearing by mailing a notice of the time and place of the hearing to property owners within three hundred (300) feet of the boundaries of the area occupied or to be occupied by the use which is the subject of the hearing, and by publication in a newspaper of general circulation within the city. (Prior code § 7533)

17.38.090 Investigation and report

The planning staff shall make an investigation of the application and shall prepare a report thereon which shall be submitted to the planning commission. (Prior code § 7534)

17.38.100 Public hearing--Procedure

At the public hearing the planning commission shall review the application and the statement and drawing submitted therewith and shall receive pertinent evidence concerning the proposed use and the proposed conditions under which it would be operated or maintained, particularly with respect to the findings prescribed in Section 17.38.110. The planning commission may continue a public hearing from time to time as it deems necessary. (Prior code § 7535)

17.38.110 Action by planning commission

- A. The planning commission may grant an application for a conditional use permit as requested or in modified form, if, on the basis of the application and the evidence submitted, the commission makes the following findings:
- 1. That the proposed location of the conditional use is in accordance with the objectives of the zoning ordinance and the purposes of the zone in which the site is located;
- 2. That the proposed location of the conditional use and the conditions under which it would be operated or maintained will not be detrimental to the public health, safety or welfare, or materially injurious to properties or improvements in the vicinity.
- B. A conditional use permit may be revocable, may be granted for a limited time period, or may be granted subject to such conditions as the commission may prescribe. The commission may grant conditional approval for a permit subject to the effective date of a change of zone or other ordinance amendment.
- C. The commission may deny an application for a conditional use permit. (Prior code § 7536)

17.38.120 Appeal to city council

The decision of the City planning commission on a conditional use permit shall be subject to the appeal provisions of Section 17.02.145. (Prior code § 7537) (Ord. 2006-18 § 6, 2007)

17.38.130 Effective date of conditional use permit

A conditional use permit shall become effective immediately when granted or affirmed by the council, or upon the sixth working day following the granting of the conditional use permit by the planning commission if no appeal has been filed.(Prior code § 7539)

RESOLUTION NO. 2023-06

A RESOLUTION OF THE PLANNING COMMISSION OF THE CITY OF VISALIA APPROVING CONDITIONAL USE PERMIT NO. 2023-05, A REQUEST TO ESTABLISH A BEAUTY SALON IN A 924 SQUARE FOOT OFFICE BUILDING IN THE O-C (OFFICE CONVERSION) ZONE. THE PROJECT SITE IS LOCATED AT 432 SOUTH CHURCH STREET. (APN: 097-052-007).

- **WHEREAS,** Conditional Use Permit No. 2023-05, is a request to establish a beauty salon in a 924 square foot office building in the O-C (Office Conversion) zone. The project site is located at 432 South Church Street. (APN: 097-052-007); and
- **WHEREAS,** the Planning Commission of the City of Visalia, after duly published notice did hold a public hearing before said Commission on April 10, 2023; and
- **WHEREAS**, the Planning Commission of the City of Visalia finds the Conditional Use Permit to be in accordance with Chapter 17.38.110 of the Zoning Ordinance of the City of Visalia based on the evidence contained in the staff report and testimony presented at the public hearing; and
- WHEREAS, the Planning Commission finds the project to be Categorically Exempt consistent with the California Environmental Quality Act (CEQA) and City of Visalia Environmental Guidelines.
- **NOW, THEREFORE, BE IT RESOLVED** that the project is exempt from further environmental review pursuant to CEQA Section 15301.
- **NOW, THEREFORE, BE IT FURTHER RESOLVED** that the Planning Commission of the City of Visalia makes the following specific findings based on the evidence presented:
- 1. That the proposed project will not be detrimental to the public health, safety, or welfare, or materially injurious to properties or improvements in the vicinity.
- 2. That the proposed conditional use permit is consistent with the policies and intent of the General Plan and Zoning Ordinance. Specifically, the project is consistent with the required findings of Zoning Ordinance Section 17.38.110:
 - a. The proposed location of the conditional use permit is in accordance with the objectives of the Zoning Ordinance and the purposes of the zone in which the site is located.
 - b. The proposed location of the conditional use and the conditions under which it would be operated or maintained will not be detrimental to the public health, safety, or welfare, nor materially injurious to properties or improvements in the vicinity.
- 3. That the Historic Preservation Advisory Committee has reviewed the proposal and recommended approval to the Planning Commission on the basis that it is consistent with the policies and intent of the Historic Preservation Element and Historic Preservation District Ordinance, and will not be injurious to the surrounding properties, the Historic District, or Local Register of Historic Structures.
- 4. That the project is considered Categorically Exempt under Section 15301 of the Guidelines for the Implementation of the California Environmental Quality Act (CEQA). (Categorical Exemption No. 2023-08).

BE IT FURTHER RESOLVED that the Planning Commission hereby approves the Conditional Use Permit on the real property here described in accordance with the terms of this resolution under the provisions of Section 17.38.110 of the Ordinance Code of the City of Visalia, subject to the following conditions:

- 1. That the site shall be developed consistent with the comments and conditions of the Site Plan Review Committee, as set forth under Site Plan No. 2023-14.
- 2. That the use shall be operated in substantial compliance with the site plan, floor plan, and operational statement, in Exhibits "A", "B", and "C", and the HPAC approval with the exception of Condition No. 2 as noted in the HPAC staff report and approval letter in Exhibit "D".
- 3. All new building signage shall require a separate building permit. The monument sign shall comply with the sign depiction provided to the HPAC for their review at their February 22, 2023, meeting.
- 4. That substantial changes to the site plan and/or operational plan, or an intensification of the use, may require evaluation by the Site Plan Review committee and/or an amendment to this Conditional Use Permit.
- 5. That the parking spaces be repainted and striped to city standards.
- 6. That all applicable federal, state and city laws, codes and ordinances be met.

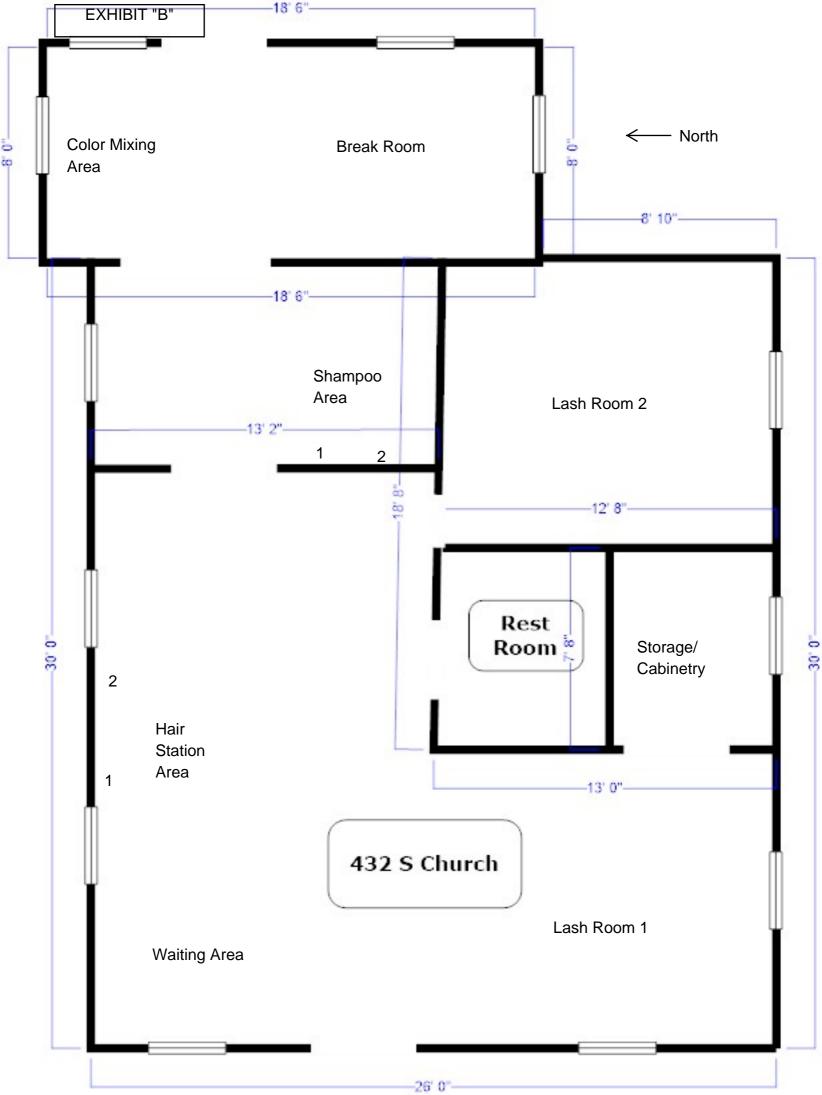
Resolution No. 2023-06



February 24, 2023

Owner: Hany Nasr, PO BOX 3500 Visalia CA 93278-3500

Applicants: Sonia Viruett and Juanita Esquibel, 5809 W Perez Ave Visalia, CA 93291



Operational Statement Feb 16,2023

The proposed buishess will consist of two hairstylist providing Beauty Care Services. Which are haircuts, Color and Lash extensions.

The exsisting site currently exists of 432 S. Church Street Visalia.

The proposed hours of operation are Monday through Saturday from 9:00 Am to 6:00pm Sundays closed. Working by Appointment only.

S Mind

Sonia Viruett

City of Visalia

315 E. Acequia Ave., Visalia, CA 93291



Planning Division

Tel: (559) 713-4359; Fax: (559) 713-4814

March 2, 2023

Sonia Viruett 5809 W. Perez Avenue Visalia, CA 93291

RE: Historic Preservation Advisory Committee Item No. 2023-03 (432 South Church Street)

On February 22, 2023, the Historic Preservation Advisory Committee (HPAC) reviewed your request for a Conditional Use Permit to establish a beauty salon and add a freestanding sign, located within the O-C (Office Conversion) Zone. The project site is located at 432 South Church Street (APN: 097-052-007). The Committee approved the signage, and recommended approval of the Conditional Use Permit to the Visalia Planning Commission, with a recommendation limiting the number of clients served concurrently to no more than two at any given time, and a recommendation that the applicant be required to rehabilitate and/or properly maintain landscaping on the project site.

The proposal was approved based upon the following findings and conditions:

Findings:

- 1. The site is within the Historic District and is not listed on the Local Register of Historic Structures.
- 2. That the proposal is in keeping with the purpose and intent of the Historic Preservation Element and Ordinance.
- 3. That the proposal will not be injurious to the surrounding properties or character of the Historic District due to its compatibility with the surrounding area.
- 4. That the Conditional Use Permit request for the beauty salon is consistent with the Zoning Ordinance, Historic Preservation Element, and Historic Preservation Ordinance.

Conditions:

- 1. That the project shall be developed in substantial compliance with the site plan, floor plan, building elevations, signage elevation, and operational statement in Exhibits "A", "B", "C", "D", and "E".
- 2. That the applicant shall serve no more than two clients at any one time during operating hours listed within Exhibit "A".
- 3. That the project shall comply with all requirements of Site Plan Review No. 2023-014.
- 4. That the project undergoes the appropriate City permitting process.
- 5. That any significant changes in the operation of the proposed use, or any changes to the exterior of onsite structures, be brought back to the Historic Preservation Advisory Committee prior to any review by the Planning Commission and/or issuance of a Building Permit.
- 6. That all other City codes and ordinances be met.


7. That the approval from the Historic Preservation Advisory Committee shall lapse and shall become void twelve months after the date on which it became effective, unless the conditions of the approval allowed a shorter or greater time limit, or unless prior to the expiration of twelve months a building permit is issued by the city and construction is commenced and diligently pursued toward completion on the site that was the subject of the approval.

There is a 10-day appeal period for this action from the date of approval. No permits may be issued until the appeal period has lapsed with no appeal of the action. Following completion of the appeal period, a Conditional Use Permit shall be filed for review and approval by the Visalia Planning Commission, and a Building Permit obtained from the City of Visalia, if necessary, prior to the commencement of any work onsite. The Building Department is located at 315 E. Acequia Avenue, Visalia CA 93291.

If you have any questions, please contact me at (559) 713-4443 or e-mail cristobal.carrillo@visalia.city

Regards,

Cristobal Carrillo, Associate Planner



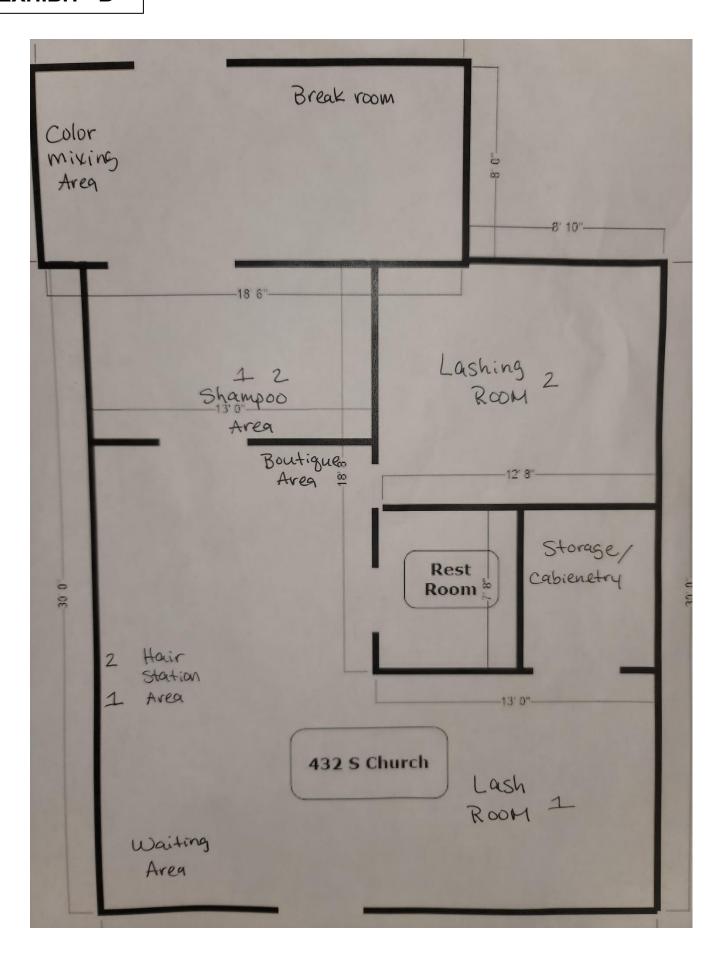



EXHIBIT "C"



WEST



NORTH




EAST



SOUTH

EXHIBIT "D"



Operational Statement Feb 6,2023

The proposed buishess will consist of two hairstylist providing Beauty Care Services. Which are haircents, Color and Lash extensions.

The existing site currently exists of 432 S. Church Street Visalia.
The proposed hours of operation are Monday through Saturday from 9:00 Am to 6:00pm Sundays closed. Working by Appointment only.

Sonia Viruett



Site Plan Review

February 16, 2023

Site Plan Review No. 2023-014

Pursuant to Zoning Ordinance Chapter 17.28 the Site Plan Review process has found that your application complies with the general plan, municipal code, policies, and improvement standards of the city. A copy of each Departments/Divisions comments that were discussed with you at the Site Plan Review meeting are attached to this document.

Based upon Zoning Ordinance Section 17.28.070, this is your Site Plan Review determination. However, your project requires discretionary action as stated on the attached Site Plan Review comments. You may now proceed with filing discretionary applications to the Planning Division.

This is your Site Plan Review Permit; your Site Plan Review became effective **January 25, 2023**. A site plan review permit shall lapse and become null and void one year following the date of approval unless, prior to the expiration of one year, a building permit is issued by the building official, and construction is commenced and diligently pursued toward completion.

If you have any questions regarding this action, please call the Community Development Department at (559) 713-4359.

Respectfully,

Paul Bernal

Community Development Director

315 E. Acequia Ave. Visalia, CA 93291

Attachment(s):

Site Plan Review Comments

City of Visalia

315 E. Acequia Ave., Visalia, CA 93291



Planning Division

Tel: (559) 713-4359; Fax: (559) 713-4814

MEETING DATE

January 25, 2023

SITE PLAN NO.

2023-014

PARCEL MAP NO.

SUBDIVISION

LOT LINE ADJUSTMENT NO.

	Enclosed for your review are the comments and decisions of the Site Plan Review committee. Please review all comments since they may impact your project.					
	RESUBMIT Major changes to your plans are required. Prior to accepting construction drawings for building permit, your project must return to the Site Plan Review Committee for review of the revised plans.					
		uring site plan design/policy concer	ns were identified, schedule a meeting with			
		Planning Enginee	ering prior to resubmittal plans for Site Plan Review.			
		Solid Waste Parks a	nd Recreation Fire Dept.			
\boxtimes	REVIS	SE AND PROCEED (see below)				
			nmittee comments and revisions must be submitted for prior to submitting for building permits or discretionary			
		Submit plans for a building perm Monday through Friday.	nit between the hours of 9:00 a.m. and 4:00 p.m.,			
		Your plans must be reviewed by:				
		CITY COUNCIL	REDEVELOPMENT			
		PLANNING COMMISSION	PARK/RECREATION			
		Conditional Use Permit				
		HISTORIC PRESERVATION	OTHER – Lot Line Adjustment			
		ADDITIONAL COMMENTS:				

If you have any questions or comments, please call the Site Plan Review Hotline at (559) 713-4440 Site Plan Review Committee

SITE PLAN REVIEW COMMENTS

OTTE TEXTITIES TO STATE OF THE
Cristobal Carrillo, Planning Division, 559-713-4443 Date: January 25, 2023 SITE PLAN NO: 2023-014 PROJECT: Beauty Lounge Salon DESCRIPTION: Salon Services such as Hair & Lash Extension (O-C) APPLICANT: SONIA VIRUETT PROP. OWNER: ST. GEORGE MANAGEMENT GROUP LLC LOCATION: 432 S. CHURCH STREET APN: 097-052-007 GENERAL PLAN: O ZONING: O-C - Office Conversion
Planning Division Recommendation: ☐ Revise and Proceed ☐ Resubmit Project Requirements • Historic Preservation Advisory Committee (HPAC) Review
Conditional Use PermitBuilding Permit
 PROJECT SPECIFIC INFORMATION: January 25, 2023 VMC Use Table 17.25.030 Line B3 lists Stand Alone Cosmeticians as conditionally permitted in the O-C (Office Conversion) Zone. As such a Conditional Use Permit shall be required. The property is located within the Historic District. Any proposals requiring a Conditional Use Permit must first be reviewed by the HPAC. Additionally, if any exterior alterations to the building or signage is proposed, the alterations must also be reviewed by the HPAC prior to operation of the business. Given the amount of parking available onsite, operation may be limited to no more than two cosmetologists at any given time. A detailed site plan shall be provided. Detailed building elevations shall be provided. A detailed floor plan shall be provided. A detailed operational statement shall be provided. A depiction of the proposed signage shall be provided.
Applicable sections of the Visalia Municipal Code, Title 17 (Zoning): 17.20.060 Development standards in the O-C zone.
NOTE: Staff recommendations contained in this document are not to be considered support for a particular action or project unless otherwise stated in the comments. The comments found of this document pertain to the site plan submitted for review on the above referenced date. An ochanges made to the plan submitted must be submitted for additional review.

Signature: _



BUILDING/DEVELOPMENT PLAN ITEM NO: 6 DATE: JANUARY 25, 2023 REQUIREMENTS **ENGINEERING DIVISION** SITE PLAN NO .: 23-014 Adrian Rubalcaba 713-4271 PROJECT TITLE: **BEAUTY LOUNGE SALON** ⊠Edelma Gonzalez DESCRIPTION: 713-4364 SALON SERVICES SUCH AS HAIR & LASH EXTERNSION (O-C) APPLICANT: SONIA VIRUETT PROP OWNER: ST GEORGE MANAGEMENT GROUP LLC LOCATION: 432 S. COURT ST APN: 097-052-007 SITE PLAN REVIEW COMMENTS REQUIREMENTS (indicated by checked boxes) Install curb return with ramp, with radius: Install curb: autter Drive approach size: Use radius return: Sidewalk: width; parkway width at Repair and/or replace any sidewalk across the public street frontage(s) of the subject site that has become uneven, cracked or damaged and may constitute a tripping hazard. Replace any curb and gutter across the public street frontage(s) of the subject site that has become uneven and has created areas where water can stand. Right-of-way dedication required. A title report is required for verification of ownership. Deed required prior to issuing building permit: City Encroachment Permit Required. FOR ALL WORK WITHIN PUBLIC RIGHT-OF-WAY Insurance certificate with general & auto liability (\$1 million each) and workers compensation (\$1 million). valid business license, and appropriate contractor's license must be on file with the City, and valid Underground Service Alert # provided prior to issuing the permit. Contact Encroachment Tech. at 713-4414. CalTrans Encroachment Permit required. CalTrans comments required prior to issuing building permit. Contacts: David Deel (Planning) 488-4088; Landscape & Lighting District/Home Owners Association required prior to approval of Final Map. Landscape & Lighting District will maintain common area landscaping, street lights, street trees and local streets as applicable. Submit completed Landscape and Lighting District application and filing fee a min. of 75 days before approval of Final Map. Landscape & irrigation improvement plans to be submitted for each phase. Landscape plans will need to comply with the City's street tree ordinance. The locations of street trees near intersections will need to comply with Plate SD-1 of the City improvement standards. A street tree and landscape master plan for all phases of the subdivision will need to be submitted with the initial phase to assist City staff in the formation of the landscape and lighting assessment district. Grading & Drainage plan required. If the project is phased, then a master plan is required for the entire project area that shall include pipe network sizing and grades and street grades. Prepared by registered civil engineer or project architect. All elevations shall be based on the City's benchmark network. Storm run-off from the project shall be handled as follows: a) \(\square\$ directed to the City's existing storm drainage system; b) \(\square\$ directed to a permanent on-site basin; or c) directed to a temporary on-site basin is required until a connection with adequate capacity is available to the City's storm drainage system. On-site basin: maximum side slopes, perimeter fencing required, provide access ramp to bottom for maintenance. Grading permit is required for clearing and earthwork performed prior to issuance of the building permit. Show finish elevations. (Minimum slopes: A.C. pavement = 1%, Concrete pavement = 0.25%. Curb & Gutter = 0.20%, V-autter = 0.25%) Show adjacent property grade elevations. A retaining wall will be required for grade differences greater than 0.5 feet at the property line. All public streets within the project limits and across the project frontage shall be improved to their full width,

subject to available right of way, in accordance with City policies, standards and specifications.

Traffic indexes per city standards:

Install street striping as required by the City Engineer.
Install landscape curbing (typical at parking lot planters).
Minimum paving section for parking: 2" asphalt concrete paving over 4" Class 2 Agg. Base, or 4" concrete
pavement over 2" sand.
Design Paving section to traffic index of 5.0 min. for solid waste truck travel path.
Provide "R" value tests: each at
Written comments required from ditch company Contacts: James Silva 747-1177 for Modoc, Persian,
Watson, Oakes, Flemming, Evans Ditch and Peoples Ditch; Jerry Hill 686-3425 for Tulare Irrigation Canal,
Packwood and Cameron Creeks; Bruce George 747-5601 for Mill Creek and St. John's River.
Access required on ditch bank, 15' minimum Provide wide riparian dedication from top of bank.
Show Valley Oak trees with drip lines and adjacent grade elevations. Protect Valley Oak trees during
construction in accordance with City requirements.
A permit is required to remove Valley Oak trees. Contact Public Works Admin at 713-4428 for a Valley Oak
tree evaluation or permit to remove. A pre-construction conference is required.
Relocate existing utility poles and/or facilities.
Underground all existing overhead utilities within the project limits. Existing overhead electrical lines over
50kV shall be exempt from undergrounding.
Subject to existing Reimbursement Agreement to reimburse prior developer:
Fugitive dust will be controlled in accordance with the applicable rules of San Joaquin Valley Air District's Regulation VIII. Copies of any required permits will be provided to the City.
If the project requires discretionary approval from the City, it may be subject to the San Joaquin Valley Air
District's Rule 9510 Indirect Source Review per the rule's applicability criteria. A copy of the approved AIA
application will be provided to the City.
☑If the project meets the one acre of disturbance criteria of the State's Storm Water Program, then coverage
under General Permit Order 2009-0009-DWQ is required and a Storm Water Pollution Prevention Plan (SWPPP)
is needed. A copy of the approved permit and the SWPPP will be provided to the City.
□Comply with prior comments. ☐Resubmit with additional information. ☐Redesign required.

Additional Comments:

- 1. Proposed development will not incur additional impact fees.
- 2. 20% of improvements would need to go towards accessible path of travel upgrades.
- 3. A building permit is required, standard plan check and inspection fees apply.

SUMMARY OF APPLICABLE DEVELOPMENT IMPACT FEES

Date: 01	3-014 1/25/2023			
Summary of applicable Development Impact Fees to be collected at the time of building permit: (Preliminary estimate only! Final fees will be based on the development fee schedule in effect at the time of building permit issuance.)				
	Date:08/20/2022) r fee rates:RETAIL)			
	s may qualify for credits on Development Impact Fees. MEDICAL OFFICE			
FEE ITE	EM FEE RATE or Overdraft Mitigation Fee			
Transportation	on Impact Fee			
Trunk Line C	Capacity Fee			
Sewer Front	Foot Fee			
Storm Drain	Acq/Dev Fee			
Park Acq/De	ev Fee			
☐ Northeast Sp	pecific Plan Fees			
☐ Waterways A	Acquisition Fee			
☐ Public Safety	y Impact Fee: Police			
Public Safety	y Impact Fee: Fire			
☐ Public Facilit	ty Impact Fee			
Parking In-Li	ieu			
developer ent 2.) Reimburseme and funded ir and right of w those unit cos 3.) Reimburseme City's Storm	ment shall be made except as provided in a written reimbursement agreement between the City and the tered into prior to commencement of construction of the subject facilities. The development of arterial/collector streets as shown in the City's Circulation Element in the City's transportation impact fee program. The developer will be reimbursed for construction costs and dedications as outlined in Municipal Code Section 16.44. Reimbursement unit costs will be subject to stillized as the basis for the transportation impact fee. The developer will be reimbursed for the construction of storm drain trunk lines and sanitary sewer trunk lines shown in the Water Master Plan and Sanitary Sewer System Master Plan. The developer will be reimbursed for costs associated with the installation of these trunk lines.			

Edelma Sonzalez

Edelma Gonzalez

City of Visalia Building: Site Plan Review Comments

BEAUTY LOUNGE SALON 4329 CHURCH ST.

NOTE: These are general comments and DO NOT constitute a complete plan check for your specific project Please refer to the applicable California Code & local ordinance for additional requirements.

\boxtimes	A building permit will be required. FOR ANY I MPROVEMENTS	For Information call (559) 713-4444
X	Submit 1 digital set of professionally prepared plans and 1 set of calculations.	(Small Tenant Improvements)
	Submit 1 digital set of plans prepared by an architect or engineer. Must comply with 2 light-frame construction or submit 1 digital set of engineered calculations.	016 California Building Cod Sec. 2308 for conventional
	Indicate abandoned wells, septic systems and excavations on construction plans,	
\boxtimes	You are responsible to ensure compliance with the following checked items: Meet State and Federal requirements for accessibility for persons with disabilities.	
	A path of travel, parking and common area must comply with requirements for access AUCE CHALL PECULATION FOR All accessible units required to be adaptable for persons with disabilities.	for persons with disabilities. 2000 OF FERMIT
	Maintain sound transmission control between units minimum of 50 STC.	· · · · · · · · · · · · · · · · · · ·
X	Maintain fire-resistive requirements at property lines. HR LBSS TF	TAN 10 PRET.
\boxtimes	A demolition permit & deposit is required.	For information call (559) 713-4444
\boxtimes	Obtain required permits from San Joaquin Valley Air Pollution Board.	For information call (661) 392-5500
	Plans must be approved by the Tulare County Health Department.	For information call (559) 624-8011
	Project is located in flood zone *	
	Arrange for an on-site inspection. (Fee for inspection \$157.00)	For information call (559) 713-4444
	School Development fees.	
	Park Development fee \$ per unit collected with building permits.	
	Additional address may be required for each structure located on the site.	For information cbil (559) 713-4320
	Acceptable as submitted	
	No comments at this time	
	Additional comments: PROJUE THE MINIM	HM VENTILATION
	REQUIREMENTS FOR	BEAUTY SALONG
	PER THE MECHAN	ICAL CODE
		;
	LAI -	Execus 1/24/23

Signature



Site Plan Comments

Visalia Fire Department Corbin Reed, Fire Marshal 420 N. Burke Visalia CA 93292 559-713-4272 office prevention.division@visalia.city Date

January 25, 2023

Item#

Site Plan # 23014

APN:

097052007

- The Site Plan Review comments are issued as general overview of your project. With further details, additional requirements will be enforced at the Plan Review stage. Please refer to the 2022 California Fire Code (CFC), 2022 California Building Codes (CBC) and City of Visalia Municipal Codes.
- All fire detection, alarm, and extinguishing systems in existing buildings shall be maintained in an operative condition at all times and shall be replaced or repaired where defective. If building has been vacant for a significant amount of time the fire detection, alarm, and or extinguishing systems may need to be evaluated by a licensed professional. 2022 CFC 901.6
- Address numbers must be placed on the exterior of the building in such a position as to be clearly and plainly visible from the street. Numbers will be at least four inches (4") high and shall be of a color to contrast with their background. If multiple addresses are served by a common driveway, the range of numbers shall be posted at the roadway/driveway. 2022 CFC 505.1
- All hardware on exit doors, illuminated exit signs and emergency lighting shall comply with the 2022 California Fire Code. This includes all locks, latches, bolt locks, panic hardware, fire exit hardware and gates.
- A Knox Box key lock system is required. Where access to or within a structure or area is restricted because of secured openings (doors and/or gates), a key box is to be installed in an approved location. Go to knoxbox.com to order and please allow adequate time for shipping and installation. 2022 CFC 506.1

Corbin Reed Fire Marshal



City of Visalia Police Department 303 S. Johnson St. Visalia, CA 93292 (559) 713-4370

Date: _	/24/23
Item:	1
Site Pla	n: SPR23014
Name:	Agt. C. Sinatra

Site Plan Review Comments

	No Comment at this time.
	Request opportunity to comment or make recommendations as to safety issues as plans are developed.
	Public Safety Impact Fee: Ordinance No. 2001-11 Chapter 16.48 of Title 16 of the Visalia Municipal Code Effective date - August 17, 2001.
	Impact fees shall be imposed by the City pursuant to this Ordinance as a condition of or in conjunction with the approval of a development project. "New Development or Development Project" means any new building, structure or improvement of any parcels of land, upon which no like building, structure of improvement previously existed. *Refer to Engineering Site Plan comments for fee estimation.
	Not enough information provided. Please provide additional information pertaining to:
	Territorial Reinforcement: Define property lines (private/public space).
	Access Controlled/ Restricted etc.
√	lighting Concerns: Ample interior/exterior lighting to deter property crimes.
	Traffic Concerns:
√	Surveillance Issues: Interior/exterior surveillance camera system to capture/deter crimes
\checkmark	Line of Sight Issues: Low shrubs to deter transients from setting up camps or loitering.
\checkmark	Other Concerns: Enroll/Participate in the Trespass Enforcement Program (T.E.P.)

SITE PLAN REVIEW COMMENTS

CITY OF VISALIA TRAFFIC SAFETY DIVISION January 25, 2023

ITEM NO: 6

SITE PLAN NO: SPR23014

PROJECT TITLE: Beauty Lounge Salon

DESCRIPTION: Salon Services such as Hair & Lash Extension (O-C)

APPLICANT: Sonia Viruett

OWNER: ST GEORGE MANAGEMENT GROUP LLC

APN: 097052007

LOCATION: 432 S CHURCH ST

THE TRAFFIC DIVISION WILL PROHIBIT ON-STREET PARKING AS DEEMED NECESSARY

□ No Comments
☐ See Previous Site Plan Comments
☐ Install Street Light(s) per City Standards at time of development.
☐ Install Street Name Blades at Locations at time of development.
☐ Install Stop Signs at <i>local road intersection with collector/arterial</i> Locations.
Construct parking per City Standards PK-1 through PK-4 at time of development.
☐ Construct drive approach per City Standards at time of development.
 □ Traffic Impact Analysis required (CUP) □ Provide more traffic information such as TIA may be required. . Depending on development size, characteristics, etc., and the size is the size of the s
 □ Additional traffic information required (Non Discretionary) □ Trip Generation - Provide documentation as to concurrence with General Plan. □ Site Specific - Evaluate access points and provide documentation of conformance with COV standards If noncomplying, provide explanation. □ Traffic Impact Fee (TIF) Program - Identify improvments needed in concurrence with TIF.
Additional Comments:

Leslie Blair
Leslie Blair

CITY OF VISALIA

SOLID WASTE DIVISION 336 N. BEN MADDOX VISALIA CA. 93291 713 - 4532 COMMERCIAL BIN SERVICE

23014

No comments. January 25, 2023 XX See comments below Revisions required prior to submitting final plans. See comments below. Resubmittal required. See comments below. XXCustomer responsible for all cardboard and other bulky recyclables to be broken down before disposing of in recycle containers ALL refuse enclosures must be R-3 OR R-4 Customer must provide combination or keys for access to locked gates/bins XX Type of refuse service not indicated. Location of bin enclosure not acceptable. See comments below. Bin enclosure not to city standards double. Inadequate number of bins to provide sufficient service. See comments below. Drive approach too narrow for refuse trucks access. See comments below. Area not adequate for allowing refuse truck turning radius of: Commercial 50 ft. outside 36 ft. inside; Residential 35 ft. outside, 20 ft. inside. Paved areas should be engineered to withstand a 55,000 lb. refuse truck. Bin enclosure gates are required Hammerhead turnaround must be built per city standards. Cul - de - sac must be built per city standards. Bin enclosures are for city refuse containers only. Grease drums or any other items are not allowed to be stored inside bin enclosures. Area in front of refuse enclosure must be marked off indicating no parking Enclosure will have to be designed and located for a STAB service (DIRECT ACCESS) with no less than 38' clear space in front of the bin, included the front concrete pad. XX Customer will be required to roll container out to curb for service. Must be a concrete slab in front of enclosure as per city standards, the width of the enclosure by ten(10) feet, minimum of six(6) inches in depth. Roll off compactor's must have a clearance of 3 feet from any wall on both sides and there must be a minimum of 53 feet clearance in front of the compactor to allow the truck enough room to provide service. XX City ordinance 8.28.120-130 (effective 07/19/18) requires contractor to contract with City for removal of construction debris unless transported in equipment owned by contractor or unless contracting with a franchise permittee for removal of debris utilizing roll-off boxes. Customer to confirm type of services required (residential vs. commercial). Comment

> <u>Jason Serpa, Solid Waste Manager, 559-713-4533</u> Edward Zuniga, Solid Waste Supervisor, 559-713-4338

Nathan Garza, Solid Waste,559-713-4532

