# PLANNING COMMISSION AGENDA

CHAIRPERSON: Marvin Hansen



VICE CHAIRPERSON: Adam Peck

COMMISSIONERS: Mary Beatie, Chris Tavarez, Chris Gomez, Adam Peck, Marvin Hansen

# **MONDAY, SEPTEMBER 26, 2022 VISALIA COUNCIL CHAMBERS** LOCATED AT 707 W. ACEQUIA AVENUE, VISALIA, CA

**MEETING TIME: 7:00 PM** 

- 1. CALL TO ORDER -
- 2. THE PLEDGE OF ALLEGIANCE -
- 3. CITIZEN'S COMMENTS This is the time for citizens to comment on subject matters that are not on the agenda but are within the jurisdiction of the Visalia Planning Commission. You may provide comments to the Planning Commission at this time, but the Planning Commission may only legally discuss those items already on tonight's agenda.
  - The Commission requests that a five (5) minute time limit be observed for Citizen Comments. You will be notified when your five minutes have expired.
- 4. CHANGES OR COMMENTS TO THE AGENDA -
- 5. CONSENT CALENDAR All items under the consent calendar are to be considered routine and will be enacted by one motion. For any discussion of an item on the consent calendar, it will be removed at the request of the Commission and made a part of the regular agenda.
  - No items on the Consent Calendar
- 6. PUBLIC HEARING Cristobal Carrillo, Associate Planner

Conditional Use Permit No. 2022-18: A request by Ling Ling Burros to establish a foot and body massage spa within the C-MU (Mixed Use Commercial) Zone. The site is located at 3537 West Noble Avenue (APN: 095-010-068). The project is Categorically Exempt from the California Environmental Quality Act (CEQA) pursuant to CEQA Guidelines Section 15301(a), Categorical Exemption No. 2022-40.

#### 7. PUBLIC HEARING – Josh Dan, Associate Planner

River Run 2022 Tentative Subdivision Map No. 5592: A request to subdivide 36.5 acres into 160 lots for residential use and four lettered lots for parkway, block walls, and landscaping, located in the R-1-5 (Single-Family Residential, minimum 5,000 square foot lot size) Zone. The project site is located on the north side of East St. Johns Parkway between North McAuliff Street and North River Run Street. (Address: not yet assigned) (APNs: 103-020-051, 103-020-052, 103-020-057, 103-020-064, 103-020-065, and 103-020-070). An Initial Study was prepared for this project, consistent with the California Environmental Quality Act (CEQA), which disclosed that environmental impacts are determined to be not significant and that Negative Declaration No. 2022-36 (State Clearinghouse #2022080633) be adopted.

#### 8. PUBLIC HEARING - Josh Dan, Associate Planner

Visalia 35 Tentative Subdivision Map No. 5593: A request by Forebay Farms, LLC. to subdivide 35.06 acres into 96 lots for residential use, four Remainder lots for future development, and five lettered lots for parkway, walls, landscaping and a neighborhood park, located in the R-1-5 (Single-Family Residential, minimum 5,000 square foot lot size), R-M-2 (Multi-family Residential, 3,000 square feet minimum site area per unit), O-PA (Office Professional), and QP (Quasi Public) Zones. The project site is located on the east side of South Lovers Lane, approximately 678 feet south of East Tulare Avenue and 630 feet north of East Walnut Avenue. (Address: not yet assigned) (APN: 101-050-041). An Initial Study was prepared for this project, consistent with the California Environmental Quality Act (CEQA), which disclosed that environmental impacts are determined to be not significant and that Negative Declaration No. 2022-34 (State Clearinghouse #2022080626) be adopted.

#### 9. PUBLIC HEARING - Rafael Garcia, Senior Planner

**Victory Oaks Tentative Subdivision Map No. 5586:** A request by D.R. Horton to subdivide a 23.7-acre parcel into 117 single family lots for residential use consistent with the R-1-5 zoning district and create a 2.02-acre park.

**Annexation No. 2022-01:** A request by D.R. Horton to annex one parcel totaling approximately 23.7-acres into the City limits of Visalia, and to detach said parcel from Tulare County Service Area No. 1. This parcel is designated Residential Low Density and Parks/Recreation in the Visalia General Plan and will be zoned R-1-5 (Single-family Residential) and QP (Quasi-public zone) which is consistent with the Residential Low Density and Parks/Recreation land use designations.

<u>Location</u>: The project site is located on the north side of Ferguson Avenue approximately 800 feet west of Demaree Street, within a county island located on the northwest corner of Demaree Street and Ferguson Avenue (APN: 077-190-007). An Initial Study was prepared for this project, consistent with the California Environmental Quality Act (CEQA), which disclosed that environmental impacts are determined to be not significant, subject to mitigation, and that Mitigated Negative Declaration No. 2022-04 (State Clearinghouse # 2022080409) be adopted.

#### 10. CITY PLANNER/ PLANNING COMMISSION DISCUSSION -

- a. The next Planning Commission meeting is October 10, 2022.
- b. Housing Element HTAC meeting scheduled for the week of October 17<sup>th</sup> and Community Workshop #1 scheduled for week of October 24<sup>th</sup>.

The Planning Commission meeting may end no later than 11:00 P.M. Any unfinished business may be continued to a future date and time to be determined by the Commission at this meeting. The Planning Commission routinely visits the project sites listed on the agenda.

For Hearing Impaired – Call (559) 713-4900 (TTY) 48-hours in advance of the scheduled meeting time to request signing services.

Any written materials relating to an item on this agenda submitted to the Planning Commission after distribution of the agenda packet are available for public inspection in the City Office, 315 E. Acequia Visalia, CA 93291, during normal business hours.

#### **APPEAL PROCEDURE**

#### THE LAST DAY TO FILE AN APPEAL IS THURSDAY, OCTOBER 6, 2022, BEFORE 5 PM

According to the City of Visalia Zoning Ordinance Section 17.02.145 and Subdivision Ordinance Section 16.04.040, an appeal to the City Council may be submitted within ten days following the date of a decision by the Planning Commission. An appeal form with applicable fees shall be filed with the City Clerk at 220 N. Santa Fe, Visalia, CA 93291. The appeal shall specify errors or abuses of discretion by the Planning Commission, or decisions not supported by the evidence in the record. The appeal form can be found on the city's website <a href="https://www.visalia.city">www.visalia.city</a> or from the City Clerk.

THE NEXT REGULAR MEETING WILL BE HELD ON MONDAY, OCTOBER 10, 2022



#### REPORT TO CITY OF VISALIA PLANNING COMMISSION

**HEARING DATE:** September 26, 2022

PROJECT PLANNER: Cristobal Carrillo, Associate Planner

Phone No.: (559) 713-4443

E-Mail: cristobal.carrillo@visalia.city

SUBJECT: Conditional Use Permit No. 2022-18: A request by Ling Ling Burros to establish a

foot and body massage spa within the C-MU (Mixed Use Commercial) Zone. The

site is located at 3537 West Noble Avenue (APN: 095-010-068).

#### STAFF RECOMMENDATION

Staff recommends approval of Conditional Use Permit No. 2022-18, as conditioned, based upon the findings and conditions in Resolution No. 2022-40. Staff's recommendation is based on the conclusion that the request is consistent with the Visalia General Plan and Zoning Ordinance.

#### RECOMMENDED MOTION

I move to approve Conditional Use Permit No. 2022-18, based on the findings and conditions in Resolution No. 2022-40.

#### PROJECT DESCRIPTION

Conditional Use Permit No. 2022-18 is a request by Ling Ling Burros to establish a foot and body massage spa within an approximately 1,140 square foot commercial unit within the Visalia Marketplace Shopping Center (see Exhibit "A"). The unit is located within an approximately 18,000 square foot building within the shopping center that contains other commercial uses. Per the Floor Plan in Exhibit "B", the unit will contain three massage stations, along with a customer lobby, a break room for staff, and a bathroom facility. No exterior modifications are proposed as part of the submittal.

According to the Operational Statement in Exhibit "C", the facility will provide foot and body massage services, with one employee working onsite while the business establishes itself. Additional employees will be added as the operation grows. Operating hours will be Monday through Sunday, 9:00 a.m. to 10:00 p.m. The applicant is certified massage practitioner through the California Massage Therapy Council (Certificate #49342).

The proposed foot and body massage use will occupy a tenant space that was previously occupied by a retail clothing store as recently as 2021.

#### BACKGROUND INFORMATION

General Plan Land Use Designation Commercial Mixed Use

Zoning C-MU – Mixed Use Commercial

Surrounding Zoning and Land Use North: C-MU / Mixed commercial uses, West Noble

Ave, State Highway 198

South: C-MU, R-M-3 (Multi-Family Residential, 1,200

square foot minimum site area per unit) / Mixed commercial uses, multifamily

residential.

East: C-MU / Mixed commercial uses

West: C-MU / Mixed commercial uses

Categorical Exemption No. 2022-40

2022-103

Environmental Review Site Plan

#### RELATED PROJECTS

None.

#### PROJECT EVALUATION

#### **Land Use Compatibility**

The Visalia Zoning Matrix identifies a "massage therapist" as a conditionally permitted use within the C-MU Zone, requiring submittal and approval of a Conditional Use Permit (CUP). A mixture of retail, service, and restaurant commercial uses are currently located throughout the Visalia Marketplace complex. Within the immediate vicinity of the unit to be occupied by the applicant, there are several similar service-related uses, including the Great Clips barber shop and Rockstar Nail Spa (see Figure 1).

Parking needs for the use will be satisfied by the existing parking field depicted in Exhibit "A". the parking field contains approximately 97 parking stalls, sufficient to address the needs of all commercial uses within the property boundaries.

Given the above, staff has concluded that the proposed massage use will not have a negative impact on surrounding uses given the availability of ample on-site parking and similarity to other commercial uses in the shopping center. Furthermore, to ensure compatibility with the surrounding uses, staff recommends inclusion of Condition of Approval No. 4, requiring the applicant to comply with all requirements of Visalia Municipal Code Chapter 5.68 (Massage Establishments).



#### **Parking**

The parking requirement for a massage therapy use is two parking stalls per workstation provided. Based on this requirement and the three massage stations proposed, a total of six parking spaces shall be required for the use. However, when a use is part of a larger shopping center complex, Visalia Municipal Code Section 17.34.020.F.14 allows for calculation of the parking requirement at a rate of one stall per 225 square feet of building area. This reduces the required parking number to five parking stalls. In either case, the existing parking field depicted in Exhibit "A" more than meets the demand. Approximately 97 parking stalls are provided onsite, exceeding the 80 stalls required based on the size of the building in which the massage use will be located.

As it stands, the overall Visalia Marketplace shopping center provides ample parking near the proposed use. The shopping center itself is not fully built out, contain three vacant commercial pads. As such the existing parking field is not being used at full capacity.

#### **Environmental Review**

The requested action is considered Categorically Exempt under Section 15301(a) of the Guidelines for the Implementation of the California Environmental Quality Act (CEQA). (Categorical Exemption No. 2022-40). The exemption is appropriate as the use will occupy an existing structure, with minimal alterations only to the building interior proposed. All public utilities and infrastructure are already in place.

#### **RECOMMENDED FINDINGS**

- 1. That the proposed project will not be detrimental to the public health, safety, or welfare, or materially injurious to properties or improvements in the vicinity.
- 2. That the proposed conditional use permit is consistent with the policies and intent of the General Plan and Zoning Ordinance. Specifically, the project is consistent with the required findings of Zoning Ordinance Section 17.38.110:
  - a. The proposed location of the conditional use permit is in accordance with the objectives of the Zoning Ordinance and the purposes of the zone in which the site is located.
  - b. The proposed location of the conditional use and the conditions under which it would be operated or maintained will not be detrimental to the public health, safety, or welfare, nor materially injurious to properties or improvements in the vicinity.
- 3. That the project is considered Categorically Exempt under Section 15301 of the Guidelines for the Implementation of the California Environmental Quality Act (CEQA) for minor alterations in land use limitations. (Categorical Exemption No. 2022-40).

#### RECOMMENDED CONDITIONS OF APPROVAL

- 1. That the project shall be developed consistent with the comments and conditions of Site Plan Review No. 2022-103, incorporated herein by reference.
- 2. That the site shall be developed in substantial compliance with the approved site plan and floor plan as shown in Exhibits "A" and "B".
- 3. That the site shall operate in substantial compliance with the operational statement as stated in Exhibit "C". Any changes to the operation shall be subject to review by the City Planner and may subsequently be required to be reviewed by the Planning Commission.

- 4. That the use shall operate in compliance with all requirements of Visalia Municipal Code Chapter 5.68 (Massage Establishments).
- 5. All new building signage shall require a separate building permit and shall be designed consistent with Visalia Municipal Code Chapter 17.48 (Sign Ordinance).
- 6. That all other federal and state laws and city codes and ordinances be complied with.

#### APPEAL INFORMATION

According to the City of Visalia Zoning Ordinance Section 17.02.145, an appeal to the City Council may be submitted within ten days following the date of a decision by the Planning Commission. An appeal with applicable fees shall be in writing and shall be filed with the City Clerk at 220 N. Santa Fe Street, Visalia CA. The appeal shall specify errors or abuses of discretion by the Planning Commission, or decisions not supported by the evidence in the record. The appeal form can be found on the city's website <a href="www.visalia.city">www.visalia.city</a> or from the City Clerk.

#### Attachments:

- Related Plans and Policies
- Resolution No. 2022-40
- Exhibit "A" Site Plan
- Exhibit "B" Floor Plan
- Exhibit "C" Operational Statement
- Categorical Exemption No. 2022-40
- Site Plan Review No. 2022-103 Comments
- General Plan Land Use Map
- Zoning Map
- Aerial Map
- Vicinity Map

#### **RELATED PLANS AND POLICIES**

#### VISALIA MUNICIPAL CODE Chapter 17.38 CONDITIONAL USE PERMITS

#### Sections:

17.38.010 Purposes and powers.

17.38.020 Application procedures.

17.38.030 Lapse of conditional use permit.

17.38.040 Revocation.

17.38.050 New application.

17.38.060 Conditional use permit to run with the land.

17.38.065 Abandonment of conditional use permit.

17.38.070 Temporary uses or structures.

17.38.080 Public hearing—Notice.

17.38.090 Investigation and report.

17.38.100 Public hearing—Procedure.

17.38.110 Action by planning commission.

17.38.120 Appeal to city council.

17.38.130 Effective date of conditional use permit.

17.38.010 Purposes and powers.

In certain zones conditional uses are permitted subject to the granting of a conditional use permit. Because of their unusual characteristics, conditional uses require special consideration so that they may be located properly with respect to the objectives of the zoning ordinance and with respect to their effects on surrounding properties. In order to achieve these purposes and thus give the zone use regulations the flexibility necessary to achieve the objectives of this title, the planning commission is empowered to grant or deny applications for conditional use permits and to impose reasonable conditions upon the granting of such permits.

#### 17.38.020 Application procedures.

- A. Application for a conditional use permit shall be made to the planning commission on a form prescribed by the commission which shall include the following data:
  - 1. Name and address of the applicant;
  - 2. Statement that the applicant is the owner of the property or is the authorized agent of the owner;
  - 3. Address and legal description of the property;
  - 4. The application shall be accompanied by such sketches or drawings as may be necessary by the planning division to clearly show the applicant's proposal;
  - 5. The purposes of the conditional use permit and the general description of the use proposed;
  - 6. Additional information as required by the historic preservation advisory committee.
  - 7. Additional technical studies or reports, as required by the Site Plan Review Committee.
  - 8. A traffic study or analysis prepared by a certified traffic engineer, as required by the Site Plan Review Committee or Traffic Engineer, that identifies traffic service levels of surrounding arterials, collectors, access roads, and regionally significant roadways impacted by the project and any required improvements to be included as a condition or mitigation measure of the project in order to maintain the required services levels identified in the General Plan Circulation Element.

B. The application shall be accompanied by a fee set by resolution of the city council sufficient to cover the cost of handling the application.

#### 17.38.030 Lapse of conditional use permit.

A conditional use permit shall lapse and shall become void twenty-four (24) months after the date on which it became effective, unless the conditions of the permit allowed a shorter or greater time limit, or unless prior to the expiration of twenty-four (24) months a building permit is issued by the city and construction is commenced and diligently pursued toward completion on the site that was the subject of the permit. A permit may be renewed for an additional period of one year; provided, that prior to the expiration of twenty-four (24) months from the date the permit originally became effective, an application for renewal is filed with the planning commission. The commission may grant or deny an application for renewal of a conditional use permit. In the case of a planned residential development, the recording of a final map and improvements thereto shall be deemed the same as a building permit in relation to this section.

#### 17.38.040 Revocation.

Upon violation of any applicable provision of this title, or, if granted subject to a condition or conditions, upon failure to comply with the condition or conditions, a conditional use permit shall be suspended automatically. The planning commission shall hold a public hearing within sixty (60) days, in accordance with the procedure prescribed in Section 17.38.080, and if not satisfied that the regulation, general provision or condition is being complied with, may revoke the permit or take such action as may be necessary to insure compliance with the regulation, general provision or condition. Appeals of the decision of the planning commission may be made to the city council as provided in Section 17.38.120.

#### 17.38.050 New application.

Following the denial of a conditional use permit application or the revocation of a conditional use permit, no application for a conditional use permit for the same or substantially the same conditional use on the same or substantially the same site shall be filed within one year from the date of denial or revocation of the permit unless such denial was a denial without prejudice by the planning commission or city council.

#### 17.38.060 Conditional use permit to run with the land.

A conditional use permit granted pursuant to the provisions of this chapter shall run with the land and shall continue to be valid upon a change of ownership of the site or structure that was the subject of the permit application subject to the provisions of Section 17.38.065.

#### 17.38.065 Abandonment of conditional use permit.

If the use for which a conditional use permit was approved is discontinued for a period of one hundred eighty (180) days, the use shall be considered abandoned and any future use of the site as a conditional use will require the approval of a new conditional use permit.

#### 17.38.070 Temporary uses or structures.

- A. Conditional use permits for temporary uses or structures may be processed as administrative matters by the city planner and/or planning division staff. However, the city planner may, at his/her discretion, refer such application to the planning commission for consideration.
- B. The city planner and/or planning division staff is authorized to review applications and to issue such temporary permits, subject to the following conditions:
  - 1. Conditional use permits granted pursuant to this section shall be for a fixed period not to exceed thirty (30) days for each temporary use not occupying a structure, including promotional enterprises, or six months for all other uses or structures.
  - 2. Ingress and egress shall be limited to that designated by the planning division. Appropriate directional signing, barricades, fences or landscaping shall be provided where required. A security officer may be required for promotional events.

- 3. Off-street parking facilities shall be provided on the site of each temporary use as prescribed in Section 17.34.020.
- 4. Upon termination of the temporary permit, or abandonment of the site, the applicant shall remove all materials and equipment and restore the premises to their original condition.
- 5. Opening and closing times for promotional enterprises shall coincide with the hours of operation of the sponsoring commercial establishment. Reasonable time limits for other uses may be set by the city planner and planning division staff.
- 6. Applicants for a temporary conditional use permit shall have all applicable licenses and permits prior to issuance of a conditional use permit.
- 7. Signing for temporary uses shall be subject to the approval of the city planner.
- 8. Notwithstanding underlying zoning, temporary conditional use permits may be granted for fruit and vegetable stands on properties primarily within undeveloped agricultural areas. In reviewing applications for such stands, issues of traffic safety and land use compatibility shall be evaluated and mitigation measures and conditions may be imposed to ensure that the stands are built and are operated consistent with appropriate construction standards, vehicular access and off-street parking. All fruits and vegetables sold at such stands shall be grown by the owner/operator or purchased by said party directly from a grower/farmer.
- 9. Fruit/Vegetable stands shall be subject to site plan review.
- C. The City Planner shall deny a temporary use permit if findings cannot be made, or conditions exist that would be injurious to existing site, improvements, land uses, surrounding development or would be detrimental to the surrounding area.
- D. The applicant or any interested person may appeal a decision of temporary use permit to the planning commission, setting forth the reason for such appeal to the commission. Such appeal shall be filed with the city planner in writing with applicable fees, within ten (10) days after notification of such decision. The appeal shall be placed on the agenda of the commission's next regular meeting. If the appeal is filed within five (5) days of the next regular meeting of the commission, the appeal shall be placed on the agenda of the commission's second regular meeting following the filing of the appeal. The commission shall review the temporary use permit and shall uphold or revise the decision of the temporary use permit, based on the findings set forth in Section 17.38.110. The decision of the commission shall be final unless appealed to the council pursuant to Section 17.02.145.
- E. A privately owned parcel may be granted up to six (6) temporary use permits per calendar year.

#### 17.38.080 Public hearing--Notice.

- A. The planning commission shall hold at least one public hearing on each application for a conditional use permit.
- B. Notice of the public hearing shall be given not less than ten days nor more than thirty (30) days prior to the date of the hearing by mailing a notice of the time and place of the hearing to property owners within three hundred (300) feet of the boundaries of the area occupied or to be occupied by the use that is the subject of the hearing, and by publication in a newspaper of general circulation within the city.

#### 17.38.090 Investigation and report.

The planning staff shall make an investigation of the application and shall prepare a report thereon that shall be submitted to the planning commission. The report can recommend modifications to the application as a condition of approval.

#### 17.38.100 Public hearing--Procedure.

At the public hearing the planning commission shall review the application and the statement and drawing submitted therewith and shall receive pertinent evidence concerning the proposed use and the proposed conditions under which it would be operated or maintained, particularly with respect to the

findings prescribed in Section 17.38.110. The planning commission may continue a public hearing from time to time as it deems necessary.

#### 17.38.110 Action by planning commission.

- A. The planning commission may grant an application for a conditional use permit as requested or in modified form, if, on the basis of the application and the evidence submitted, the commission makes the following findings:
  - 1. That the proposed location of the conditional use is in accordance with the objectives of the zoning ordinance and the purposes of the zone in which the site is located;
  - 2. That the proposed location of the conditional use and the conditions under which it would be operated or maintained will not be detrimental to the public health, safety or welfare, or materially injurious to properties or improvements in the vicinity.
- B. A conditional use permit may be revocable, may be granted for a limited time period, or may be granted subject to such conditions as the commission may prescribe. The commission may grant conditional approval for a permit subject to the effective date of a change of zone or other ordinance amendment.
- C. The commission may deny an application for a conditional use permit.

#### 17.38.120 Appeal to city council.

The decision of the City planning commission on a conditional use permit shall be subject to the appeal provisions of section 17.02.145.

#### 17.38.130 Effective date of conditional use permit.

A conditional use permit shall become effective immediately when granted or affirmed by the council, or ten days following the granting of the conditional use permit by the planning commission if no appeal has been filed.

#### Chapter 17.19 MIXED USE ZONES

#### Sections:

17.19.010 Purpose and intent.

17.19.015 Applicability.

17.19.020 Permitted uses.

17.19.030 Conditional and temporary uses.

17.19.040 Required conditions.

17.19.050 Off-street parking and loading facilities.

17.19.060 Development standards in the C-MU zones outside the downtown area.

17.19.070 Development standards in the D-MU zone and in the C-MU zones inside the downtown area.

#### 17.19.10 Purpose and intent.

- A. The several types of mixed zones included in this chapter are designed to achieve the following:
  - Encourage a wide mix of commercial, service, office, and residential land uses in horizontal or vertical mixed use development projects, or on adjacent lots, at key activity nodes and along corridors.
  - 2. Maintain Visalia's downtown Conyer Street to Tipton and Murray Street to Mineral King Avenue including the Court-Locust corridor to the Lincoln Oval area) as the traditional, medical, professional, retail, government and cultural center;
  - 3. Provide zone districts that encourage and maintain vibrant, walkable environments.
- B. The purposes of the individual mixed use zones are as follows:

- Mixed Use Commercial Zone—(C-MU). The purpose and intent of the mixed use commercial zone district is to allow for either horizontal or vertical mixed use development, and permit commercial, service, office, and residential uses at both at key activity nodes and along corridors. Any combination of these uses, including a single use, is permitted.
- 2. Mixed Use Downtown Zone—(D-MU). The purpose and intent of the mixed use downtown zone district is to promote the continued vitality of the core of the community by providing for the continuing commercial development of the downtown and maintaining and enhancing its historic character. The zone is designed to accommodate a wide mix of land uses ranging from commercial and office to residential and public spaces, both active and passive. The zone is intended to be compatible with and support adjacent residential uses, along with meeting the needs of the city and region as the urban center of the city; to provide for neighborhood, local, and regional commercial and office needs; to accommodate the changing needs of transportation and integrate new modes of transportation and related facilities; and to maintain and enhance the historic character of the city through the application of architectural design features that complement the existing historic core of the city. (Ord. 2017-01 (part), 2017)

#### 17.19.015 Applicability.

The requirements in this chapter shall apply to all property within the C-MU and D-MU zone districts. (Ord. 2017-01 (part), 2017)

#### 17.19.020 Permitted uses.

Permitted uses in C-MU and D-MU zones shall be determined by Table 17.25.030 in Section 17.25.030. (Ord. 2017-01 (part), 2017)

#### 17.19.030 Conditional and temporary uses.

Conditional and temporary uses in the C-MU and D-MU zones shall be determined by Table 17.25.030 in Section 17.25.030. (Ord. 2017-01 (part), 2017)

#### 17.19.040 Required conditions.

- A. A site plan review permit must be obtained for any development in any C-MU and D-MU zones, subject to the requirements and procedures in Chapter 17.28.
- B. All businesses, services and processes shall be conducted entirely within a completely enclosed structure, except for off-street parking and loading areas, gasoline service stations, outdoor dining areas, nurseries, garden shops, Christmas tree sales lots, bus depots and transit stations, electric distribution substation, and recycling facilities;
- C. All products produced on the site of any of the permitted uses shall be sold primarily at retail on the site where produced. (Ord. 2017-01 (part), 2017)

#### 17.19.050 Off-street parking and loading facilities.

Off-street parking and off-street loading facilities shall be provided as prescribed in Chapter 17.34. (Ord. 2017-01 (part), 2017)

#### 17.19.060 Development standards in the C-MU zones outside the downtown area.

The following development standards shall apply to property located in the C-MU zone and located outside the Downtown Area, which is defined as the area that is south of Murray Avenue, west of Ben Maddox Way, north of Mineral King Avenue, and east of Conyer Street:

- A. Minimum site area: five (5) acres.
- B. Maximum building height: fifty (50) feet.
- C. Minimum required yards (building setbacks):
  - 1. Front: fifteen (15) feet
  - 2. Rear: zero (0) feet;

- 3. Rear yards abutting an R-1 or R-M zone district: fifteen (15) feet;
- 4. Side: zero (0) feet;
- 5. Side yards abutting an R-1 or R-M zone district: fifteen (15) feet;
- 6. Street side yard on corner lot: ten (10) feet.
- D. Minimum required landscaped yard (setback) areas:
  - 1. Front: fifteen (15) feet;
  - 2. Rear: five (5) feet;
  - 3. Rear yards abutting an R-1 or R-M zone district: five (5) feet;
  - 4. Side: five (5) feet (except where a building is located on side property line);
  - 5. Side yards abutting an R-1 or R-M zone district: five (5) feet;
  - 6. Street side on corner lot: ten (10) feet.
- E. The provisions of Chapter 17.58 shall also be met, if applicable. (Ord. 2017-01 (part), 2017)

#### RESOLUTION NO. 2022-40

A RESOLUTION OF THE PLANNING COMMISSION OF THE CITY OF VISALIA APPROVING CONDITIONAL USE PERMIT NO. 2022-18, A REQUEST BY LING LING BURROS TO ESTABLISH A FOOT AND BODY MASSAGE SPA WITHIN THE C-MU (MIXED USE COMMERCIAL) ZONE. THE SITE IS LOCATED AT 3537 WEST NOBLE AVENUE (APN: 095-010-068).

**WHEREAS,** Conditional Use Permit No. 2022-18, is a request by Ling Burros to establish a foot and body massage spa within the C-MU (Mixed Use Commercial) Zone. The site is located at 3537 West Noble Avenue (APN: 095-010-068); and

WHEREAS, the Planning Commission of the City of Visalia, after duly published notice did hold a public hearing before said Commission on September 26, 2022; and

**WHEREAS**, the Planning Commission of the City of Visalia finds the Conditional Use Permit to be in accordance with Chapter 17.38.110 of the Zoning Ordinance of the City of Visalia based on the evidence contained in the staff report and testimony presented at the public hearing; and

WHEREAS, the Planning Commission finds the project to be Categorically Exempt consistent with the California Environmental Quality Act (CEQA) and City of Visalia Environmental Guidelines.

**NOW, THEREFORE, BE IT RESOLVED** that the project is exempt from further environmental review pursuant to CEQA Section 15301.

- **NOW, THEREFORE, BE IT FURTHER RESOLVED** that the Planning Commission of the City of Visalia makes the following specific findings based on the evidence presented:
- 1. That the proposed project will not be detrimental to the public health, safety, or welfare, or materially injurious to properties or improvements in the vicinity.
- 2. That the proposed conditional use permit is consistent with the policies and intent of the General Plan and Zoning Ordinance. Specifically, the project is consistent with the required findings of Zoning Ordinance Section 17.38.110:
  - a. The proposed location of the conditional use permit is in accordance with the objectives of the Zoning Ordinance and the purposes of the zone in which the site is located.
  - b. The proposed location of the conditional use and the conditions under which it would be operated or maintained will not be detrimental to the public health, safety, or welfare, nor materially injurious to properties or improvements in the vicinity.
- 3. That the project is considered Categorically Exempt under Section 15301 of the Guidelines for the Implementation of the California Environmental Quality Act (CEQA) for minor alterations in land use limitations. (Categorical Exemption No. 2022-40).


**BE IT FURTHER RESOLVED** that the Planning Commission hereby approves the Conditional Use Permit on the real property here described in accordance with the terms of this resolution under the provisions of Section 17.38.110 of the Ordinance Code of the City of Visalia, subject to the following conditions:

- 1. That the project shall be developed consistent with the comments and conditions of Site Plan Review No. 2022-103, incorporated herein by reference.
- 2. That the site shall be developed in substantial compliance with the approved site plan and floor plan as shown in Exhibits "A" and "B".
- 3. That the site shall operate in substantial compliance with the operational statement as stated in Exhibit "C". Any changes to the operation shall be subject to review by the City Planner and may subsequently be required to be reviewed by the Planning Commission.
- 4. That the use shall operate in compliance with all requirements of Visalia Municipal Code Chapter 5.68 (Massage Establishments).
- 5. All new building signage shall require a separate building permit and shall be designed consistent with Visalia Municipal Code Chapter 17.48 (Sign Ordinance).
- 6. That all other federal and state laws and city codes and ordinances be complied with.

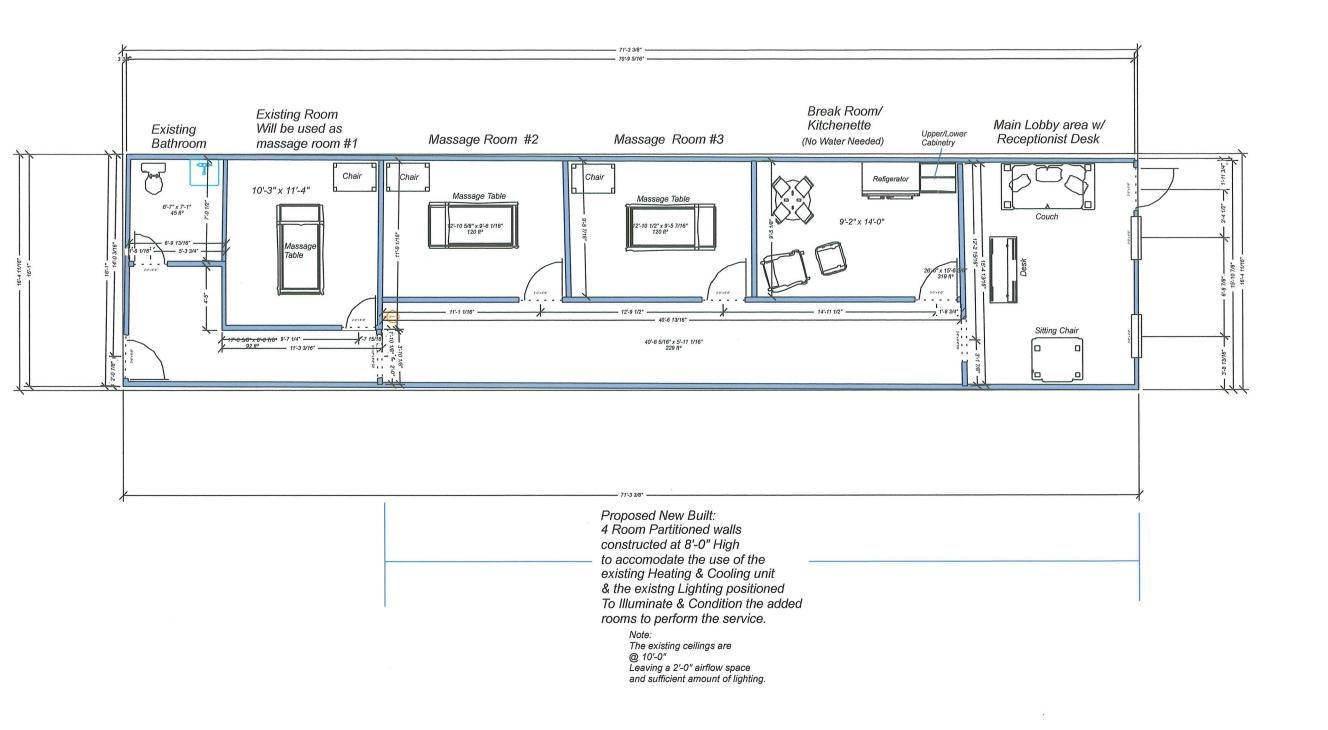
Resolution No. 2022-02



New Business For: Ling Ling Burros State Spa S
RG Roofing & General Building 4433 east Sycamore ct Visalia, Ca 93292 Lic# 671388
559-786-7581 rgroofs0461@gmail.com
Site Plan Page 4 of 4







Burros
Vew Business For: Ling Ling Burros Zane Spa Foot & Body Massage 3537 West Noble Ave Visalia, Ca 93277
New Business For: Lii Zane Spa Foot & Body Massage 3537 West Noble Ave Visalia, Ca 93277
New Busine Zane Spa Foot & Bod 3537 West Visalia, Ca
Drawn By: Ray T. Guillen RG Roofing & General Building 4433 east Sycamore ct
Visalia, Ca 93292 Lic# 671388 559-786-7581
rgroofs0461@gmail.com
Floor Plan Page 1 of 4



Site Plan for Zane Spa

I Lingling Burns Plan for do the Foot & Body massage
Bussines at 3537 West Noble Ave Visalta CA 93277

I Employee work Perday for Start, Store will be
Open 7 days a week. 9:00 am - 10:00 pm.

My Massage Certified #49342

W 2

08-19-2022

#### **Cristobal Carrillo**

From:

kathy7818@yahoo.com

Sent:

Friday, August 19, 2022 8:46 PM

To:

Cristobal Carrillo

Subject:

Re: Zane spa

Hi Cristobal the operation statement I have inside of these paper work, just one employee work for right now we all have the certified massage therapist license from California massage therapy council that's the number from .thank you

Please note: If an individual's status is showing as "suspended" or "revoked," then the date listed under the "expires" column is actually the date of suspension or revocation.

Name	Cert#	Certificate Type	Expires	City	Status
Ling Ling Burros	49342	Certified Massage Practitioner	09/29/2023	VISALIA	Active

#### Disclaimer

Please note that California Massage Therapy Council ("CAMTC") certificate holders may have the same or similar names and may also reside in the same city, so please be sure to use a full CAMTC certificate number when conducting a search to ensure that the information you are viewing is for the same person you are looking for.

All information provided by CAMTC on this web page, and on its other web pages and internet sites, is made available merely to provide immediate access for the convenience of interested persons. While CAMTC believes that the information listed here is reliable, human or mechanical error remains a possibility, as does delay in the posting or updating of information. Therefore, CAMTC makes no guarantee as to the accuracy, completeness, timeliness, currency, or correct sequencing of the information. Neither CAMTC, nor any of the sources of the information relied upon, shall be responsible for any errors or omissions, failure to post or update in a timely manner, or for the use or results obtained from the use of this information.

California Massage Therapy Council's mission is to protect the public by certifying massage professionals in California that meet the requirements in the law and approving massage programs that meet the minimum standards for training and curriculum.

#### Terms of Use | Privacy Policy | Sitemap

All information provided by CAMTC on this web page, and on its other web pages and internet sites, is made available merely to provide immediate access for the convenience of interested persons. While CAMTC believes that the information listed here is reliable, human or mechanical error remains a possibility, as does delay in the posting or updating of information. Therefore, CAMTC makes no guarantee as to the accuracy, completeness, timeliness, currency, or correct sequencing of the information. Neither CAMTC, nor any of the sources of the information relied upon, shall be responsible for any errors or omissions, failure to post or update in a timely manner, or for the use or results obtained from the use of this information.

#### **Environmental Document # 2022-40**

#### NOTICE OF EXEMPTION

City of Visalia 315 E. Acequia Ave. Visalia, CA 93291 (559) 713-4359

To: County Clerk
County of Tulare
County Civic Center
Visalia, CA 93291-4593

Conditional Use Permit No. 2022-40 PROJECT TITLE 3537 West Noble Avenue, Visalia CA 93277 PROJECT LOCATION Visalia Tulare **PROJECT LOCATION - CITY** COUNTY A request by Ling Ling Burros to establish a foot and body massage spa within the C-MU (Mixed Use Commercial) Zone. **DESCRIPTION - Nature, Purpose, & Beneficiaries of Project** City of Visalia, Attn: Cristobal Carrillo, 315 E. Acequia Avenue, Visalia CA 93291, cristobal.carrillo@visalia.city, (559) 713-4359 NAME OF PUBLIC AGENCY APPROVING PROJECT Ling Ling Burros, 1227 N. Comstock Street, Visalia CA 93292, E-mail: kathy7818@yahoo.com, (626) 271-6805 NAME AND ADDRESS OF APPLICANT CARRYING OUT PROJECT Raymond Guillen, RG Roofing & General Building, 4433 E. Sycamore Court, Visalia CA 93292, rgroofs0461@gmail.com, (559) 786-7581 NAME AND ADDRESS OF AGENT CARRYING OUT PROJECT **EXEMPT STATUS:** (Check one) Ministerial - Section 15073 Emergency Project - Section 15071 Categorical Exemption - State type and Section number: Section 15301 Statutory Exemptions- State code number: A request to establish a foot and body massage use within a 1,140 sq. ft. tenant space of an existing 18,000 sq. ft. building within the Visalia Marketplace Shopping Center. The site is developed, contains all on and off-site infrastructure, and is served by all public utilities. REASON FOR PROJECT EXEMPTION Cristobal Carrillo, Associate Planner (559) 713-4443 **CONTACT PERSON** AREA CODE/PHONE DATE **Brandon Smith, AICP** 

**ENVIRONMENTAL COORDINATOR** 

# City of Visalia

315 E. Acequia Ave., Visalia, CA 93291



# Site Plan Review

July 18, 2022

#### Site Plan Review No. 2022-103:

Pursuant to Zoning Ordinance Chapter 17.28 the Site Plan Review process has found that your application complies with the general plan, municipal code, policies, and improvement standards of the city. A copy of each Departments/Divisions comments that were discussed with you at the Site Plan Review meeting are attached to this document.

Based upon Zoning Ordinance Section 17.28.070, this is your Site Plan Review determination. However, your project requires discretionary action as stated on the attached Site Plan Review comments. You may now proceed with filing discretionary applications to the Planning Division.

This is your Site Plan Review Permit; your Site Plan Review became effective **July 13**, **2022**. A site plan review permit shall lapse and become null and void one year following the date of approval unless, prior to the expiration of one year, a building permit is issued by the building official, and construction is commenced and diligently pursued toward completion.

If you have any questions regarding this action, please call the Community Development Department at (559) 713-4359.

Respectfully.

Paul Bernal

Community Development Director

315 E. Acequia Ave.

Visalia, CA 93291

#### Attachment(s):

Site Plan Review Comments

# City of Visalia

315 E. Acequia Ave., Visalia, CA 93291



# Planning Division

Tel: (559) 713-4359; Fax: (559) 713-4814

**MEETING DATE** 

July 13, 2022

SITE PLAN NO.

2022-103

PARCEL MAP NO.

SUBDIVISION

LOT LINE ADJUSTMENT NO.

Enclosed for your review are the comments and decisions of the Site Plan Review committee. Please review all comments since they may impact your project.

	<b>RESUBMIT</b> Major changes to your plans are required. Prior to accepting construction drawings for building permit, your project must return to the Site Plan Review Committee for review of the revised plans.		
		During site plan design/policy concerns were identified, schedule a meeting with	
		Planning Engineering prior to resubmittal plans for Site Plan Review.	
		Solid Waste Parks and Recreation Fire Dept.	
$\boxtimes$	REVIS	SE AND PROCEED (see below)	
		A revised plan addressing the Committee comments and revisions must be submitted for Off-Agenda Review and approval prior to submitting for building permits or discretionary actions.	
		Submit plans for a building permit between the hours of 9:00 a.m. and 4:00 p.m., Monday through Friday.	
	$\boxtimes$	Your plans must be reviewed by:	
		CITY COUNCIL REDEVELOPMENT	
		PLANNING COMMISSION PARK/RECREATION	
		CUP  HISTORIC PRESERVATION  OTHER -	
		ADDITIONAL COMMENTS:	

If you have any questions or comments, please call the Site Plan Review Hotline at (559) 713-4440 Site Plan Review Committee

#### BUILDING/DEVELOPMENT PLAN ITEM NO: 3 DATE: <u>JULY 13, 2022</u> REQUIREMENTS **ENGINEERING DIVISION** 22-103 2nd RESUBMITTAL SITE PLAN NO .: ZANE SPA PROJECT TITLE: ⊠Adrian Rubalcaba 713-4271 FOOT & BODY MASSAGE (C-MU) DESCRIPTION: 713-4268 Ather Razag LING LING BURROS APPLICANT: Edelma Gonzalez 713-4364 KIM JAY KYONG PROP OWNER: 713-4369 Jaklin Rowley 3537 W NOBLE AVE LOCATION: 713-4362 Luqman Ragabi 095-010-068 APN: SITE PLAN REVIEW COMMENTS REQUIREMENTS (indicated by checked boxes) Install curb return with ramp, with Install curb; gutter Use radius return; Drive approach size: width; parkway width at Sidewalk: Repair and/or replace any sidewalk across the public street frontage(s) of the subject site that has become uneven, cracked or damaged and may constitute a tripping hazard. Replace any curb and gutter across the public street frontage(s) of the subject site that has become uneven and has created areas where water can stand. Right-of-way dedication required. A title report is required for verification of ownership. Deed required prior to issuing building permit; City Encroachment Permit Required. Insurance certificate with general & auto liability (\$1 million each) and workers compensation (\$1 million), valid business license, and appropriate contractor's license must be on file with the City, and valid Underground Service Alert # provided prior to issuing the permit. Contact Encroachment Tech. at 713-4414. CalTrans Encroachment Permit required. CalTrans comments required prior to issuing building permit. Contacts: David Deel (Planning) 488-4088; Landscape & Lighting District/Home Owners Association required prior to approval of Final Map. Landscape & Lighting District will maintain common area landscaping, street lights, street trees and local streets as applicable. Submit completed Landscape and Lighting District application and filing fee a min. of 75 days before approval of Final Map. Landscape & irrigation improvement plans to be submitted for each phase. Landscape plans will need to comply with the City's street tree ordinance. The locations of street trees near intersections will need to comply with Plate SD-1 of the City improvement standards. A street tree and landscape master plan for all phases of the subdivision will need to be submitted with the initial phase to assist City staff in the formation of the landscape and lighting assessment district. Grading & Drainage plan required. If the project is phased, then a master plan is required for the entire project area that shall include pipe network sizing and grades and street grades. Prepared by registered civil engineer or project architect. All elevations shall be based on the City's benchmark network. Storm run-off from the project shall be handled as follows: a) \( \subseteq \text{directed to the City's existing storm drainage system; b) \( \subseteq \) directed to a permanent on-site basin; or c) directed to a temporary on-site basin is required until a connection with adequate capacity is available to the City's storm drainage system. On-site basin: maximum side slopes, perimeter fencing required, provide access ramp to bottom for maintenance. Grading permit is required for clearing and earthwork performed prior to issuance of the building permit. Show finish elevations. (Minimum slopes: A.C. pavement = 1%, Concrete pavement = 0.25%. Curb & Gutter =.020%, V-gutter = 0.25%) Show adjacent property grade elevations. A retaining wall will be required for grade differences greater than 0.5 feet at the property line. All public streets within the project limits and across the project frontage shall be improved to their full width, subject to available right of way, in accordance with City policies, standards and specifications.

Traffic indexes per city standards:

<ul> <li>☐Install street striping as required by the City Engineer.</li> <li>☐Install landscape curbing (typical at parking lot planters).</li> <li>☐Minimum paving section for parking: 2" asphalt concrete paving over 4" Class 2 Agg. Base, or 4" concrete pavement over 2" sand.</li> <li>☐Design Paving section to traffic index of 5.0 min. for solid waste truck travel path.</li> </ul>
Provide "R" value tests: each at
Written comments required from ditch company Contacts: James Silva 747-1177 for Modoc, Persian, Watson, Oakes, Flemming, Evans Ditch and Peoples Ditch; Jerry Hill 686-3425 for Tulare Irrigation Canal, Packwood and Cameron Creeks; Bruce George 747-5601 for Mill Creek and St. John's River.  ☐ Access required on ditch bank, 15' minimum ☐ Provide wide riparian dedication from top of bank. ☐ Show Valley Oak trees with drip lines and adjacent grade elevations. ☐ Protect Valley Oak trees during
construction in accordance with City requirements.
A permit is required to remove Valley Oak trees. Contact Public Works Admin at 713-4428 for a Valley Oak tree evaluation or permit to remove. A pre-construction conference is required.
Relocate existing utility poles and/or facilities.
Underground all existing overhead utilities within the project limits. Existing overhead electrical lines over 50kV shall be exempt from undergrounding.
Subject to existing Reimbursement Agreement to reimburse prior developer:
Fugitive dust will be controlled in accordance with the applicable rules of San Joaquin Valley Air District's Regulation VIII. Copies of any required permits will be provided to the City.
If the project requires discretionary approval from the City, it may be subject to the San Joaquin Valley Air District's Rule 9510 Indirect Source Review per the rule's applicability criteria. A copy of the approved AIA application will be provided to the City.
If the project meets the one acre of disturbance criteria of the State's Storm Water Program, then coverage under General Permit Order 2009-0009-DWQ is required and a Storm Water Pollution Prevention Plan (SWPPP) is needed. A copy of the approved permit and the SWPPP will be provided to the City.
Comply with prior comments. Resubmit with additional information. Redesign required.

Additional Comments:

1. No comments as proposed.

# SUMMARY OF APPLICABLE DEVELOPMENT IMPACT FEES

Site Plan No: 22-103 2 <sup>nd</sup> RESUBMITTAL Date: 7/13/2022
Summary of applicable Development Impact Fees to be collected at the time of building permit:
(Preliminary estimate only! Final fees will be based on the development fee schedule in effect at the time of <u>building permit issuance</u> .)
(Fee Schedule Date:01/01/2022) (Project type for fee rates:RETAIL)
Existing uses may qualify for credits on Development Impact Fees. RETAIL
FEE ITEM  Groundwater Overdraft Mitigation Fee
Transportation Impact Fee
Trunk Line Capacity Fee
Sewer Front Foot Fee
Storm Drain Acq/Dev Fee
Park Acq/Dev Fee
Northeast Specific Plan Fees
Waterways Acquisition Fee
Public Safety Impact Fee: Police
Public Safety Impact Fee: Fire
Public Facility Impact Fee
Parking In-Lieu
<ol> <li>Reimbursement:         <ol> <li>No reimbursement shall be made except as provided in a written reimbursement agreement between the City and the developer entered into prior to commencement of construction of the subject facilities.</li> </ol> </li> <li>Reimbursement is available for the development of arterial/collector streets as shown in the City's Circulation Element and funded in the City's transportation impact fee program. The developer will be reimbursed for construction costs and right of way dedications as outlined in Municipal Code Section 16.44. Reimbursement unit costs will be subject to those unit costs utilized as the basis for the transportation impact fee.</li> </ol> <li>Reimbursement is available for the construction of storm drain trunk lines and sanitary sewer trunk lines shown in the City's Storm Water Master Plan and Sanitary Sewer System Master Plan. The developer will be reimbursed for construction costs associated with the installation of these trunk lines.</li>
Adrian Rubalcaba

## SITE PLAN REVIEW COMMENTS

Rafael Garcia, Plani Date: July 13, 2022	ning Division, 559-713-4031		
SITE PLAN NO: PROJECT: DESCRIPTION: APPLICANT: PROP. OWNER: LOCATION TITLE: APN TITLE: GENERAL PLAN: ZONING:	2022-103-B Zane Spa FOOT AND BODY MASSSAGE LING LING BURROS KYONG 3537 W. NOBLE AVENUE 095-010-068 CMU C-MU (Mixed Use Commercial)		
Planning Division Recommendation:  Revise and Proceed Resubmit			
Project Requirements  Conditional Use Permit			

## PROJECT SPECIFIC INFORMATION: July 13, 2022

- 1. Massage is a "Conditional" uses in the C-MU zone.
- 2. A professional set of architectural plans are required as part of the CUP submittal.
- 3. Formal CUP application will require detailed floor plan that shows all rooms and their intended uses. Include any intended shower/bath facility for either customers or employees, and laundry facilities.
- 4. Provide plot plan that specifically shows dimensions of the property and building and parking placement relative to the building and the public entrance to the building.
- 5. Provide an operational statement that specifically details the owner/manager's licensing and qualifications and those of additional or anticipated employees, hours of operation.
- 6. The operation shall comply with all requirements of Visalia Municipal Code Chapter 5.68 (Massage Establishments).
- 7. The project will be conditioned so as not to allow tinted or covered windows as part of the business.
- 8. Meet all other codes and ordinances.

## PROJECT SPECIFIC INFORMATION: June 22, 2022


- 1. Proposal requires submittal and approval of a Conditional Use Permit.
- 2. A detailed site plan shall be submitted showing the project site.
- 3. Detailed building elevations shall be provided if exterior alterations are proposed.
- 4. Detailed floor plans shall be provided identifying the use, equipment, and dimensions of all rooms.
- 5. A Detailed operational statement shall be provided.
- 6. The operation shall comply with all requirements of Visalia Municipal Code Chapter 5.68 (Massage Establishments).
- 7. All massage technicians shall be certified by the California Massage Therapy Council.
- 8. Meet all other Codes and Ordinances.

## Sections of the Municipal Code to review:

17.19.060 Development standards in the C-MU zones outside the downtown area.

NOTE: Staff recommendations contained in this document are not to be considered support for a particular action or project unless otherwise stated in the comments. The comments found on this document pertain to the site plan submitted for review on the above referenced date. Any changes made to the plan submitted must be submitted for additional review.

	0 4
Signature	



# CITY OF VISALIA SOLID WASTE DIVISION 336 N. BEN MADDOX VISALIA CA. 93291 713 - 4532 COMMERCIAL BIN SERVICE

## 22103

July 13, 2022 XX No comments. See comments below Revisions required prior to submitting final plans. See comments below. Resubmittal required. See comments below. Customer responsible for all cardboard and other bulky recyclables to be broken down before disposing of in recycle containers ALL refuse enclosures must be R-3 OR R-4 Customer must provide combination or keys for access to locked gates/bins Type of refuse service not indicated. Location of bin enclosure not acceptable. See comments below. Bin enclosure not to city standards double. Inadequate number of bins to provide sufficient service. See comments below. Drive approach too narrow for refuse trucks access. See comments below. Area not adequate for allowing refuse truck turning radius of : Commercial 50 ft. outside 36 ft. inside; Residential 35 ft. outside, 20 ft. inside. Paved areas should be engineered to withstand a 55,000 lb. refuse truck. Bin enclosure gates are required Hammerhead turnaround must be built per city standards. Cul - de - sac must be built per city standards. Bin enclosures are for city refuse containers only. Grease drums or any other items are not allowed to be stored inside bin enclosures. Area in front of refuse enclosure must be marked off indicating no parking Enclosure will have to be designed and located for a STAB service (DIRECT ACCESS) with no less than 38' clear space in front of the bin, included the front concrete pad. Customer will be required to roll container out to curb for service. Must be a concrete slab in front of enclosure as per city standards, the width of the enclosure by ten(10) feet, minimum of six(6) inches in depth. Roll off compactor's must have a clearance of 3 feet from any wall on both sides and there must be a minimum of 53 feet clearance in front of the compactor to allow the truck enough room to provide service. City ordinance 8.28.120-130 (effective 07/19/18) requires contractor to contract with City for removal of construction debris unless transported in equipment owned by contractor or unless contracting with a franchise permittee for removal of debris utilizing roll-off boxes. Solid Waste has no additional comments Comment

> <u>Jason Serpa, Solid Waste Manager, 559-713-4533</u> <u>Edward Zuniga, Solid Waste Supervisor, 559-713-4338</u>

Nathan Garza, Solid Waste, 559-713-4532

# SITE PLAN REVIEW COMMENTS

# CITY OF VISALIA TRAFFIC SAFETY DIVISION July 13, 2022

ITEM NO: 3 Resubmit SITE PLAN NO: SPR22103 PROJECT TITLE: Zane Spa

DESCRIPTION: Foot & Body Massage (C-MU)

APPLICANT: Ling Ling Burros
OWNER: KIM JAY KYONG

APN: 095010068

LOCATION: 3537 W NOBLE AVE

## THE TRAFFIC DIVISION WILL PROHIBIT ON-STREET PARKING AS DEEMED NECESSARY

区	No Comments
	See Previous Site Plan Comments
	Install Street Light(s) per City Standards at time of development.
	Install Street Name Blades at Locations at time of development.
	Install Stop Signs at Locations.
	Construct parking per City Standards PK-1 through PK-4 at time of development.
	Construct drive approach per City Standards at time of development.
	Traffic Impact Analysis required (CUP)  Provide more traffic information such as TIA may be required.  Depending on development size, characteristics, etc.
	<ul> <li>Additional traffic information required (Non Discretionary)</li> <li>Trip Generation - Provide documentation as to concurrence with General Plan.</li> <li>Site Specific - Evaluate access points and provide documentation of conformance with COV standard If noncomplying, provide explanation.</li> <li>Traffic Impact Fee (TIF) Program - Identify improvments needed in concurrence with TIF.</li> </ul>
<u>10</u>	ditional Comments:
)	

Leslie Blair Leslie Blair



City of Visalia Police Department 303 S. Johnson St. Visalia, CA 93292 (559) 713-4370

Date: 07/12/2021
Item: 3
Site Plan: SPR22103
Name: Henry Martinez

#### Site Plan Review Comments

	No Comment at this time.
	Request opportunity to comment or make recommendations as to safety issues as plans are developed.
	Public Safety Impact Fee: Ordinance No. 2001-11 Chapter 16.48 of Title 16 of the Visalia Municipal Code Effective date - August 17, 2001.
	Impact fees shall be imposed by the City pursuant to this Ordinance as a condition of or in conjunction with the approval of a development project. "New Development or Development Project" means any new building, structure or improvement of any parcels of land, upon which no like building, structure of improvement previously existed. *Refer to Engineering Site Plan comments for fee estimation.
	Not enough information provided. Please provide additional information pertaining to:
	Territorial Reinforcement: Define property lines (private/public space).
	Access Controlled/ Restricted etc.
$\checkmark$	lighting Concerns: Ample exterior lighting to deter property crimes.
	Traffic Concerns:
$\sqrt{\ }$	Surveillance Issues: Interior and exterior surveillance cameras.
	Line of Sight Issues:
	Other Concerns:

### <u>City of Visalia</u> Building: Site Plan Review Comments



MOTE: These are general comments and DO NOT constitute a complete plan check for your specific project. Please refer to the applicable California Code & local ordinance for additional requirements.

	A building permit will be required.	For information call (559) 713-4444
$\mathbb{Z}$	Submit 1 digital set of professionally prepared plans and 1 set of calculations.	(Small Tenant Improvements)
	Submit 1 digital set of plans prepared by an architect or engineer. Must comply with 20 light-frame construction or submit 1 digital set of engineered calculations.	D16 California Building Cod Sec. 2308 for conventional
	Indicate abandoned wells, septic systems and excavations on construction plans.	
	You are responsible to ensure compliance with the following checked items: Weet State and Federal requirements for accessibility for persons with disabilities.	
	A path of travel, parking and common area must comply with requirements for access f	or persons with disabilities.
	Maintain sound transmission control between units minimum of 50 STC.	
	Maintain fire-resistive requirements at property lines.	
Ø	A demolition permit & deposit is required.	For information call (559) 713-4444
Ø	Obtain required permits from San Joaquin Valley Air Pollution Board.	For Information cell (661) 392-5500
	Plans must be approved by the Tulare County Health Department.	For information call (559) 624-8611
	Project is located in flood zone *	,
	Arrange for an on-site inspection. (Fee for inspection \$157.00)	For information call (559) 713-4444
	School Development fees. Commercial \$0.66 per square foot & Self-Storage \$.23 per st	Residentjal .
	Park Development fee \$ per unit collected with building permits.	
	Additional address may be required for each structure located on the site.	For information call (559) 713-4320
	Acceptable as submitted	
	No comments at this time	
	Additional comments:	
		·

Signature

